REMEDIAL ACTION WORK PLAN FOR OPERABLE UNIT 1 FORMER WEST 45TH STREET GAS WORKS New York, New York (Site Number V00532)



CONSOLIDATED EDISON CO. OF NEW YORK, INC. 31-01 20th Avenue Long Island City, NY 11105

Prepared By:

PARSONS

301 Plainfield Road, Suite 350 Syracuse, NY 13212

MAY 2015

Certification

"I, Share Blauve!", certify that I am currently a NYS registered professional engineer as defined in 6 NYCRR Part 375 and that this Remedial Action Work Plan was prepared in accordance with all applicable statutes and regulations and in substantial conformance with the DER Technical Guidance for Site Investigation and Remediation (DER-10)."

LICHARD AROFESSIONAL PROPESSIONAL PROPESSION

Name

. Date

PARSONS

TABLE OF CONTENTS

<u>Page</u>
LIST OF ACRONYMSiv
SECTION 1 INTRODUCTION1-1
SECTION 2 SITE DESCRIPTION AND HISTORY2-1
2.1 SITE DESCRIPTION
2.2 ADJOINING PROPERTY DESCRIPTION
2.3 SITE HISTORY
SECTION 3 SUMMARY OF REMEDIAL INVESTIGATION AND EXPOSURE ASSESSMENT
3.1 SITE GEOLOGY AND HYDROGEOLOGY
3.2 NATURE AND EXTENT OF IMPACTS
3.2.1 Former MGP Structures, NAPL, and Soil
3.2.2 Groundwater
3.2.3 Soil Vapor
3.3 QUALITATIVE HUMAN EXPOSURE ASSESSMENT SUMMARY 3-5
SECTION 4 REMEDIAL GOALS, REMEDIAL ACTION OBJECTIVES AND PROPOSED REMEDIAL ACTION
4.1 REMEDIAL GOALS4-1
4.2 APPLICABLE STANDARDS, CRITERIA AND GUIDANCE VALUES 4-1
4.3 REMEDIAL ACTION OBJECTIVES
4.4 PROPOSED REMEDIAL ALTERNATIVE 4-2
4.4.1 Groundwater Monitoring Program
4.4.2 Site Management Plan

TABLE OF CONTENTS (CONTINUED)

	Page
4.4	.3 Health and Safety4-4
4.4	.4 Deed Restrictions
4.4	.5 Annual Site Inspections4-5
SECTION	N 5 SCHEDULE5-1
SECTION	N 6 REFERENCES6-1
	LIST OF FIGURES
Figure 1	Site Location Map
Figure 2	Former MGP Structures
Figure 3	Sample Location Map
Figure 4	Cross Section A-A'
Figure 5	Cross Section B-B'
Figure 6	Cross Section C-C'
Figure 7	Suspected Bedrock Elevations and NAPL Summary
Figure 8	Groundwater Contour Map
Figure 9	Summary of OU-1 VOCs Detected in Subsurface Soil
Figure 10	Summary of OU-2 VOC Exceedances in Subsurface Soil
Figure 11	Summary of OU-1 SVOCs Detected in Subsurface Soil
Figure 12	Summary of OU-2 VOC Exceedances in Subsurface Soil
Figure 13	Summary of VOCs & SVOCs Detected in Groundwater
Figure 14	Proposed Remedial Alternative
Figure 15	Intrusive Activities Guidelines

TABLE OF CONTENTS (CONTINUED)

LIST OF TABLES

- Table 1 Sample Summary
- Table 2 Summary of Groundwater Elevations
- Table 3 Validated Subsurface Soil Analytical Data Detected Compound Summary
- Table 4 Validated Groundwater Analytical Data Detected Compound Summary (May 2007 Sampling Event)
- Table 5 Validated Soil Gas Analytical Data Detected Compound Summary

LIST OF APPENDICES

- APPENDIX A NYC DOB ZONING MAP
- APPENDIX B NYSDOH GENERIC COMMUNITY AIR MONITORING PLAN
- APPENDIX C INSTITUTIONAL AND ENGINEERING CONTROLS INSPECTION CHECKLIST

LIST OF ACRONYMS

AMSL Above Mean Sea Level

BTEX Benzene, Toluene, Ethylbenzene and Xylene

CAMP Community Air Monitoring Plan

Con Edison Company of New York

DR Deed Restriction
EC Engineering Control

EDR Environmental Data Resources, Inc.

EE/DR Environmental Easements/Deed Restrictions

GWQS Groundwater Quality Standards

HASP Health and Safety Plan
HSO Health and Safety Officer

IC Institutional Control

MGP West 45th Street Gas Works
MTBE Methyl Tert-Butyl Ether

MW Monitoring Well

NAPL Non-Aqueous Phase Liquid

NYSDEC New York State Department of Environmental Conservation

NYSDOH New York State Department of Health

OU-1 Operable Unit 1

PAHs Polynuclear Aromatic Hydrocarbons
Parsons Parsons Engineering of New York

PRR Periodic Review Report

RAOs Remedial Action Objectives
RAWP Remedial Action Work Plan
RIR Remedial Investigation Report

RSCO Restricted Soil Cleanup Objectives SCGs Standards, Criteria and Guidance

SCO Soil Cleanup Objective SMP Site Management Plan

SVOC Semi-Volatile Organic Compounds

LIST OF ACRONYMS (CONTINUED)

UPS	United Parcel Service	
USCO	Unrestricted Soil Cleanup Objectives	
USTs	Underground Storage Tanks	
VCP	Voluntary Cleanup Agreement	
VOC	Volatile Organic Compounds	

WQS

Water Quality Standards

INTRODUCTION

On behalf of Consolidated Edison Company of New York, Inc. (Con Edison), Parsons Engineering of New York, Inc. (Parsons) has prepared this Remedial Action Work Plan (RAWP) for Operable Unit 1 (OU-1) of the Former West 45th Street Gas Works Site (VCA Site No. V00532-2). The OU-1 portion of the Former West 45th Street Gas Works Site (the Site) is located in the Borough of Manhattan in New York City, New York and New York County, New York (Figure 1). For characterization purposes, the site was divided into two distinct areas, designated as OU-1 and OU-2 as shown in Figure 2. This RAWP focuses on the OU-1 portion.

New York State Department of Environmental Conservation (NYSDEC) approved the *Remedial Investigation Report for Operable Unit 1* (Parsons, 2011) on February 4, 2011 and requested that this RAWP be developed for OU-1 of the Site.

The primary objective of this RAWP is to provide the basis for and describe the proposed remedial action for the Site which will address MGP related impacts encountered during the previous investigations conducted at the Site. The investigation activities were performed in accordance with the NYSDEC approved *Site Characterization Work Plan for the Former West 45th Street Works Site* (Parsons, 2005) and the *Remedial Investigation Work Plan* (Parsons, 2006). The results of the investigation activities were presented in the approved *Remedial Investigation Report for Operable Unit 1* (Parsons, 2011). This RAWP has been prepared in accordance with the requirements set forth in 6 NYCRR Part 375 *Environmental Remediation Programs* (6 NYCRR 375) and the NYSDEC's *Final Technical Guidance for Site Investigation and Remediation* (DER 10) (NYSDEC, 2010) and is based on the investigation results previously presented in various reports for the Site.

A description of the procedures and protocols that will be followed while conducting the proposed remedial actions is presented in this RAWP, which includes institutional controls and groundwater monitoring for the Site. The proposed remedial actions presented herein are based on the present and anticipated future use of the Site as a non-residential use. The proposed remedial actions will provide protection of human health and the environment. This document has been organized as follows:

- Section 1 Introduction;
- Section 2 Site Description and History;
- Section 3 Summary of Remedial Investigation and Exposure Assessment;
- Section 4 Remedial Goals, Remedial Action Objectives and Proposed Remedial Action;
- Section 5 Schedule;
- Section 6 Project Management and Organization
- Section 7 References

SITE DESCRIPTION AND HISTORY

2.1 SITE DESCRIPTION

The former West 45th Street Gas Works Site occupies portions of Tax Blocks 1092, 1093 and 1107 from 44th to 46th Street, between 11th Avenue and the Hudson River in New York, New York. As mentioned previously, the Site has been divided into two distinct units: OU-1 and OU-2. OU-1, which is the subject of this RAWP, is located between West 44th Street and West 45th Street on Tax Blocks 1092 and 1107 (Figure 2).

The portion of Block 1092 not truncated by roadway reconfiguration includes Tax Lots 7R and 16 (Figure 2). Multiple-story (with basement) concrete buildings used primarily as warehouses or storage currently occupy Tax Lot 7R. Based on a review of New York City building records, the buildings on Lot 7R have basements which are used on a limited basis as a boiler room and book vault. The United Parcel Service (UPS) currently owns Tax Lot 16, which is covered with asphalt and used for truck parking and fueling. UPS currently maintains gasoline and diesel fuel pumps and underground storage tanks (USTs) on the lot. Block 1107 is a portion of the existing waterfront located west of Blocks 1092 and 1093. The area is currently occupied by the West Side Highway and piers along the Hudson River. The Intrepid Sea, Air, and Space Museum visitors' center is located to the north.

There are no known plans to change from the current site usage.

2.2 ADJOINING PROPERTY DESCRIPTION

Various multiple-story buildings occupy the eastern end of Tax Block 1092, along 11th Avenue, which is outside the former MGP footprint. A variety of single level and multiple-story buildings, parking lots, and a parking garage are located within Tax Block 1093, situated across West 45th Street from OU-1. OU-2 comprises the west half of Tax Block 1093. State Highway Route 9A, the Hudson River, and City Pier 21 and 30 are located directly west of the Site. UPS currently owns and operates the building located one block south of Tax Block 1092 which is located between West 43rd and 44th Streets. This building includes an underground parking garage in the eastern portion of the building.

Within a one-quarter mile radius of the West 45th Street Site, the neighboring properties consist of residential buildings, restaurants, commercial storage facilities, commercial and private parking lots, retail stores, tourist attractions, and automotive repair and dry-cleaning facilities. Commercial structures including storage and moving facilities, automotive repair and cleaning companies are present to the northwest and southwest of the Site along Highway Route 9A. The Intrepid Sea, Air, and Space Museum is located to the west of the Site along the Hudson River. Other attractions such as restaurants and recreational activity centers are also located along the piers within the general vicinity of the Site. Residential properties including multi-story apartment buildings, commercial retail facilities as well as public parking lots are present east of the Site.

The areas to the north and south of the Site mainly consist of light industrial and commercial facilities. The area buildings are generally well maintained and the roads are in good condition. The roads receive a heavy volume of traffic. The area has a high density of people working in the businesses and living in the multifamily and high-rise housing.

2.3 SITE HISTORY

The West 45th Street Gas Works (MGP) plant operated from 1877 to 1913. Gas was manufactured using the coal gas process from 1877 to the mid–1890s prior to switching to a carbureted gas process. A complete history of the former MGP site is presented in a report entitled West 45th Street Gas Works Site History Report (Parsons, 2002). A general overview of the site history is provided herein.

Former MGP structures located on OU-1 included a retort house, generator house, purifying house, and five gasholders and associated structures. Four of the gasholders each had a capacity of 375,000 cubic feet and one holder with a capacity of approximately 184,000 cubic feet. Most of the buildings and structures associated with the former MGP facility were removed in 1913. However, subsurface remnants of the gasholders are still present. Following demolition of the MGP structures, portions of the property were sold to other owners. The approximate locations of the former MGP structures are shown on Figure 2.

The entire expanse of Tax Lot 7R has, since 1923, consisted of multiple-story concrete buildings (with basements) used primarily as warehouses or storage. Tax Lot 7R overlies the area of the MGP formerly containing portions of the generator house, condenser, and engine house, as well as parts of the purifying house, retort house, office and meter house, and fire pump (Sanborn, 1911). Since both existing buildings have basements, it is likely that the majority of the former MGP structures and the original ground surfaces have been removed.

Portions of Tax Lot 16 contained bus repair shops and storage structures (including pits under a concrete floor and a laundry) from the 1940s through the 1960s. The remainder of the tax lot has been used for bus or truck parking. Gasoline pumps and underground storage tanks have existed on portions of the property at various points after demolition of the MGP. UPS currently maintains both pumps and USTs on the lot. Lot 16 overlies the former location of the five former gasholder structures. One portion of the lot was excavated to the brick foundation of the holders (at about 10 feet below grade) for new construction, while footings for the same structure were excavated to solid ground, noted to range from 15 to 30 feet below grade (Parsons, 2002). Portions of the gasholders still exist beneath the parking lot, in areas where later structures or USTs were not constructed.

The western end of original Block 1092 currently is under Highway Route 9A. This section of the block once contained portions of the generator house, retort house, coal shed, and various scrubber and coal tar tanks. It is likely that parts of these structures were removed during the significant reconstruction and utility work that has occurred along Highway route 9A.

SUMMARY OF REMEDIAL INVESTIGATION AND EXPOSURE ASSESSMENT

Previous investigations of OU-1 include a historical research to evaluate ownership, occupancy, use, and operations over time (including pre-gas works use, use during gas works operation, and post-gas works use). A site reconnaissance was conducted in April 2002 to ascertain current conditions and neighboring property use and a review of federal, state, and local databases was conducted to assess other sites in the vicinity that may be impacting the former gas works site and the neighboring properties. Research undertaken included review of in-house documents and photographs provided by Con Edison, as well as materials gathered at the Municipal Archives of the City of New York, Municipal Reference and Research Center of the City of New York, New York City Recorder of Deeds office, New York City Department of Buildings, New York Public Library, Library of Congress, NYSDEC, Environmental Protection Agency, and various web sites that post historical maps and journal articles. Environmental Data Resources, Inc. (EDR) compiled the radius search data for the Site (EDR, 2002). Results of these efforts are documented in a report entitled West 45th Street Gas Works Site History Report (Parsons, 2002).

Parsons conducted field investigations at OU-1 in accordance with the NYSDEC and NYSDOH-approved *Site Characterization Work Plan for the Former West 45th Street Works Site* (Parsons, 2005) and the *Remedial Investigation Work Plan* (Parsons, 2006). During these field investigations, soil, soil gas, groundwater, and free product samples were collected for laboratory analysis. All sampling locations are shown on Figure 3. Table 1 provides a summary of each of the samples submitted for laboratory analysis during the field investigation activities. Parsons submitted a *Remedial Investigation Report* (*RIR*) (Parsons, 2011) summarizing the field investigation results to NYSDEC which was approved on February 4, 2011.

The information gathered during the field investigation activities at the Site are summarized in following subsections.

3.1 SITE GEOLOGY AND HYDROGEOLOGY

The Site is underlain by approximately three to 12 feet of fill material, consisting of sand, gravel and silt with cobbles, cement and brick fragments. In general, deposits of fine to medium grained sand, silt and some gravel underlie the fill. A peat layer was observed ranging from one to four feet in thickness in the soil borings advanced in the vicinity of the UPS building located between West 43rd and West 44th Streets. A north-south cross-section of the Site is shown on Figure 4 (cross section A-A') and two east-west cross sections are shown on Figures 5 and 6 (cross sections B-B' and C-C', respectively).

Suspected bedrock was encountered at depths between 25 and 34 feet within the UPS parking lot, which is elevated in relation to the surrounding areas. Bedrock was generally shallower (between two and 23.5 feet bgs) along the 43rd Street, 44th Street, 45th Street, 46th Street, 11th

Ave and Route 9A sidewalks. Inferred bedrock elevations under the Manhattan Mini Storage and Time Moving & Storage Warehouse buildings are significantly shallower than bedrock elevations where the former gasholders were located. A bedrock trough appears to be present in the vicinity of MW-20 and SB-48. The bedrock trough appears to start in the general vicinity of the former gasholders and terminate under the UPS building prior to West 43rd Street. Sharp variations in bedrock depths may be due to the extreme folding in the natural bedrock that is known to underlie Manhattan. These variations may also be attributed to manmade alterations to bedrock during construction (e.g., streets/utility corridors, subsurface structures, and building foundations). Figure 7 summarizes the suspected bedrock elevations encountered at the Site during the investigation activities based on observations and refusal during drilling activities.

Two sets of groundwater levels were used to assess groundwater flow conditions at the Site. The first set of data was collected between March 13 and 18, 2006 as part of the tidal study; a second round of water levels was obtained on May 22, 2007. Results from both data sets are described below.

Tidal Study Results – March 2006

In March 2006, pressure transducers were installed in six monitoring wells (MW-2, MW-3, MW-5, MW-7, MW-8 and MW-9) for a four day period. The transducers recorded water levels every 10 seconds during the study. The logger data obtained from the tidal study conducted at OU-1 and OU-2 are summarized in Table 2. The water level changes in the monitoring wells were plotted and compared with high and low tide readings obtained from a gauge located at the battery and with barometric readings from La Guardia Airport. The Hudson River is tidal with two high tides and two low tides every day that range over five feet during this period. The hydrograph of the Hudson River water levels and the water level elevations from the six monitoring wells indicate the wells MW-2, MW-3, MW-5, MW-7 and MW-8 do not show tidal fluctuations. During the study period, water levels in these wells showed a decreasing trend with no apparent tidal influence on the shallow aquifer. There appears to be some tidal effects measured in well MW-9. The water levels in monitoring well MW-9 shows some oscillations roughly at the same frequency of the tidal peaks from the Hudson River. However, the oscillations are minor (i.e., 0.1 to 0.2 feet).

Groundwater Gauging Event - May 2007

Groundwater was encountered beneath the Site at elevations ranging from -2.54 to 9.42 feet above mean sea level (AMSL), approximately 1.64 to 10.8 feet bgs. Groundwater levels in monitoring wells MW-4, MW-5 and MW-8 appear to be significantly higher than the general groundwater table surface. This may be due to differential recharge. MW-19 also appears to be high. This well is adjacent to a planter which may be allowing higher rates of infiltration in this area. Wells MW-20 and MW-10 are adjacent to the street and appear to be low. This may be due to utility corridors beneath the street. Utilities can act as drains due to the gravel pack, and/or improperly maintained piping (i.e., broken storm drains). The groundwater levels and corresponding elevations are summarized in Table 2 and on the groundwater contour map (Figure 8). The groundwater contours based on the May 2007 event are generally consistent with the groundwater conditions noted during the March 2006 Tidal Study.

3.2 NATURE AND EXTENT OF IMPACTS

3.2.1 Former MGP Structures, NAPL, and Soil

During the test pit excavations at the OU-1 Site, below grade remains of brick walls were observed to be present at all five former gasholders. Soil borings installed within the former gasholders identified potential steel-lined bottoms in the larger gasholders. However, based on field observations at soil boring SB-33, a holder bottom may not be present in the small gasholder. Non-aqueous phase liquid (NAPL) was observed in close proximity to the former small gasholder.

As shown on Figure 7, NAPL was encountered outside of the gasholders immediately north of West 44th Street and appears to extend south beneath West 44th Street, generally consistent with the apparent bedrock trough in this area. However, NAPL was not observed further to the south beneath the UPS building located between West 44th and 43rd Streets. NAPL was also observed in MW-9, the source of which is unclear. Solidified coal tar material was noted in soil borings SB-43 and SB-44 which are located along West 44th Street and adjacent to two of the larger gasholders (Figure 7). Forensic hydrocarbon fingerprinting of both the solidified coal tar and NAPL materials observed at soil borings SB-39, SB-43 and MW-9 were similar in nature to carbureted water gas tar, suggesting that they originated from former MGP operations. Other than the gasholders, no other remnants of former MGP structures were encountered during the field investigation.

A summary of volatile organic compound (VOC) results for OU-1 and OU-2 soil samples collected during the field investigation activities are shown in Figure 9 and Figure 10, respectively. A summary of semi-volatile organic compound (SVOC) results for OU-1 and OU-2 soil samples collected during the field investigation activities is shown on Figure 11 and Figure 12, respectively. Soil sample results for OU-1 are also summarized in Table 3. Total VOC concentrations in all subsurface soil samples ranged from non-detect to 5,771 ppm. Total SVOC concentrations in all subsurface soil samples ranged from non-detect to 2,867 ppm. The highest total VOC and SVOC concentrations were typically detected in soil samples collected in the vicinity of the former gasholders and apparent bedrock trough that extends to the south of the Site across West 44th Street. The three highest total VOC concentrations and three of the four highest total SVOC concentrations were detected at soil boring locations SB-30, SB-39 and SB-48. These locations are in close proximity to the former gasholders or are located within the apparent bedrock trough. Soil samples collected from within the former large gasholders generally did not exceed the Unrestricted Soil Cleanup Objectives (USCOs) or Restricted Soil Cleanup Objectives (RSCOs) for commercial use for VOCs or SVOCs. However, several USCOs for VOCs and SVOCs and a couple RSCOs for commercial use for SVOCs were exceeded in a soil sample collected from the former small gasholder. Outside of the soil samples that are located within close proximity to the former gasholders at OU-1 and the bedrock trough, two other locations contained more than one VOC concentration above the USCOs, MW-19 and MW-7. However, these locations did not exceed the RSCOs for commercial use. Monitoring well MW-19 is situated immediately adjacent to the former gasholder at OU-2. Monitoring well MW-7 is situated in the vicinity of the former retort house, generator house, and condenser based on information from the Site History Report (Parsons, 2002).

Metals were detected throughout the Site in soil at concentrations exceeding the NYSDEC USCOs or RSCOs for commercial use. Analytical results for metals in soil indicated the presence of 12 metals at concentrations that exceeded the USCOs in at least one of the boring locations. Six metals (arsenic, barium, copper, lead, mercury and cyanide) were detected at concentrations exceeding the RSCOs for commercial use. The exceedances were present throughout the Site with no discernable pattern and are consistent with urban fill materials.

Based on the soil analytical results, the following conclusions were presented in the RIR (Parsons, 2011).

- Subsurface soil at OU-1 appears to be impacted by former MGP operations. Site soils have been impacted primarily with benzene, toluene, ethylbenzene, and xylene (BTEX) and polynuclear aromatic hydrocarbons (PAHs). The greatest impacts to soil were found in areas where visible NAPL was encountered in the subsurface.
- Remnants of former gasholder structures are present within the UPS parking lot. The majority of impacted soils at OU-1 were encountered outside and along the perimeter of the former gasholders, especially the small gasholder, and within an isolated area extending south of the small gasholder.
- Impacted soils encountered at OU-1 appear to be limited to depths greater than nine feet bgs, with the exception of solidified coal tar observed in an isolated area along the northern sidewalk of West 44th Street. Solidified coal tar was observed in this area at depths of between three and five feet bgs.

3.2.2 Groundwater

Table 4 summarizes the laboratory analytical results for VOCs, SVOCs, and metals detected in OU-1 groundwater samples during the May 2007 sampling event. Thirteen VOCs, 20 SVOCs and 21 metal compounds were detected in the groundwater samples collected during this sampling event.

For VOCs, each of the BTEX compounds and isopropylbenzene were detected at concentrations exceeding their applicable Groundwater Quality Standards (GWQS) or guidance values in six of the 11 monitoring wells (MW-5, MW-7, MW-8, MW-9, MW-19 and MW-20) sampled during the May 2007 sampling event. Concentrations exceeding the GWQS for SVOCs were detected in eight of the 11 monitoring wells sampled during this event. No SVOCs were detected above GWQS or guidance values in monitoring wells MW-11, MW-16 and MW-55 during the May 2007 sampling event. Five of the 21 detected metal compounds (i.e., antimony, iron, magnesium, manganese and sodium) were detected at concentrations exceeding the GWQS. Results for the analysis of cyanide indicated all detected concentrations were below the GWQS and available cyanide was not detected in any of the groundwater samples collected during the May 2007 sampling event.

In general, groundwater impacts are primarily limited to the east of Highway Route 9A, and the highest VOC and SVOC concentrations are being detected in monitoring wells MW-9 and MW-19 (Figure 13). Monitoring well MW-9 is located in the vicinity of the UPS refueling area and former gasholders at the Site while MW-10 is located in close proximity to the large gasholder

at OU-2. Methyl tert-butyl ether (MTBE) was detected in monitoring wells MW-5, MW-9 and MW-10 during the May 2007 monitoring event. Two of these monitoring wells, MW-9 and MW-10, are downgradient of the UPS refueling area based on groundwater contours generated during the May 2007 gauging event (Figure 8).

3.2.3 Soil Vapor

Table 5 presents the soil gas analytical results. Thirty-seven compounds were detected in the soil gas samples at concentrations ranging from $0.33\,\mu\text{g/m}^3$ to $610\,\mu\text{g/m}^3$. The highest total concentration of VOCs was detected in the sample collected at 1-foot bgs at location MW-9. In addition, this is the only soil gas sample in which MTBE was detected. As previously noted, monitoring well MW-9 is located in the vicinity of the UPS fueling area. VOCs including non-MGP related compounds (Freon, chlorinated compounds or methyl tert-butyl ether) were detected in each of the soil gas samples collected. In general, VOC concentrations were higher in the shallow sample (one foot bgs) at soil gas locations SB-27 and SG-2 while higher VOC concentrations were detected in the deeper sample at SG-3 and MW-9.

3.3 QUALITATIVE HUMAN EXPOSURE ASSESSMENT SUMMARY

The information collected during both the Site Characterization and Remedial Investigation has been used to qualitatively assess potential exposure pathways for the various detected compounds at OU-1.

The Former West 45th Street Gas Works Site is located in a highly urbanized area, which is primarily commercial. Accordingly, the current surface at the Site is covered by concrete, asphalt and buildings. Therefore, surface soils are not a potential exposure pathway.

Results from several subsurface soil samples indicate the presence of solidified coal tar and NAPL-impacted soils, as well as VOC and SVOC concentrations exceeding the USCOs or RSCOs for commercial use. The solidified coal tar impacted soils are located beneath the northern West 44th Street Sidewalk (SB-43 and SB-44) at depths ranging from three to five feet. Therefore, it is unlikely that these materials would be encountered during routine use of this area but they may be exposed during maintenance activities (e.g., utility work). The NAPL-impacted subsurface soils were noted at depths ranging from 12 to 33 feet bgs and are covered by the UPS parking lot, West 44th Street and its associated sidewalks. Soils containing the highest total VOC and SVOC concentrations were detected at depths ranging from nine to 33 feet bgs and were generally located within the same areas as the NAPL impacted soils, as well as under the southern sidewalk of West 46th Street and eastern sidewalk of Highway Route 9A. Due to their depths, it is unlikely that NAPL-impacted subsurface soils, or soils containing the highest total VOC or SVOC concentrations, would be encountered during routine use of the area or during maintenance activities. Exposure to impacted subsurface soils may occur during potential future construction activities. However, there are no known plans for future construction activities at the Site.

Groundwater results identified VOC and SVOC concentrations exceeding GWQS at the Site. These GWQS and guidance values are protective of groundwater quality assuming that groundwater is used as a drinking water source. However, groundwater is currently not used at the Site or this area of Manhattan for a potable water source and there are no plans for future use of potable or commercial/industrial groundwater at the Site. Accordingly, the use of Class GA

standards and guidance values for comparison to site groundwater data is conservative. Given the depth of groundwater at OU-1, between 6 and 11 feet bgs, potential exposure to groundwater may occur during future construction activities or maintenance of deep underground utilities such as sewers.

The Hudson River is located west of the Site. VOC and SVOC concentrations in soil samples collected from soil borings and monitoring wells installed along the bike path, adjacent to the Hudson River and downgradient of the former MGP structures, were all below the RSCOs for commercial use. They were all below the USCOs as well with one exception, acetone. However, acetone is a common laboratory artifact and was not detected in groundwater samples collected from monitoring wells MW-16 or MW-55. No VOCs or SVOCs were detected in groundwater at MW-16. The VOC detection in MW-16 was slightly above the GWQS and the SVOC detection was below the GWQS. Both of these monitoring wells are located adjacent to the Hudson River.

Soil gas may be a potential pathway for exposure at OU-1. Soil gas sampling results indicate the presence of VOCs, including non-MGP related compounds (Freon, chlorinated compounds, methyl tert-butyl ether), in soil gas samples collected adjacent to buildings located on Block 1092 including the Time Moving & Storage Warehouse, Manhattan Mini-storage, and the two buildings located on the eastern portion of the block adjacent to 11th Avenue. However, further investigation of potential soil vapor intrusion within the UPS building by Con Edison is not warranted due to following reasons 1) MGP source materials (NAPL) was not encountered in soil borings conducted within the building basement, 2) the area of the building located nearest to NAPL-impacted soils associated with OU-1 is operated primarily as a parking garage with a ventilation system and does not contain ground floor or below grade offices, and 3) results indicate that the western portion of the UPS building where offices are present has not been impacted by former MGP operations at OU-1.

Overall, there is no current pathway for human exposure to impacted soils or groundwater at OU-1 during day-to-day operations. However, exposure to impacted soils or groundwater may be possible during intrusive activities (e.g., repair of underground utilities or structures, potential future construction at the Site).

REMEDIAL GOALS, REMEDIAL ACTION OBJECTIVES AND PROPOSED REMEDIAL ACTION

4.1 REMEDIAL GOALS

The remedial goal for the Site is to ensure that the MGP-related contamination does not present a threat to human health or the environment considering the manner in which the OU-1 properties are utilized. This goal will be achieved by putting into place a plan to prevent uncontrolled exposure to MGP impacted soil and groundwater.

4.2 APPLICABLE STANDARDS, CRITERIA AND GUIDANCE VALUES

The NYSDEC *DER-10* includes a complete list of Standards, Criteria and Guidance (SCGs). The SCGs for soil and groundwater include the 6 NYCRR Part 375-6 RSCOs for commercial use and the NYSDEC *Division of Water Technical and Operational Guidance Series -Water Quality Standards* (*WQS*) - 6 NYCRR 700 to 706 (NYSDEC, 1998). These SCGs represent available criteria and guidance used by the NYSDEC to evaluate soil and groundwater quality. It should be noted, however, that neither the 375-6 SCOs or WQS are directly applicable to the Site groundwater because the local groundwater is not used as a drinking water source, nor will likely be used in the future due to its impaired quality (e.g., very high sodium chloride levels, historic fill impacts and other non-MGP-related contaminants).

4.3 REMEDIAL ACTION OBJECTIVES

Remedial Action Objectives (RAOs) are medium-specific objectives which achieve protection of public health and the environment. RAOs were established based on contaminated media, identified contaminants of concern, SCGs, and results of the exposure assessment. SCGs are promulgated requirements and non-promulgated guidance which guide Site activities during investigation and remediation. The standards and criteria are set forth in Federal or New York State law and they are either directly applicable or relevant and appropriate to a contaminant, remedial action, location, or other circumstance. Guidance includes non-promulgated criteria which should be considered, for investigation and/or remediation. The following generic RAOs are identified on the NYSDEC website and are to be used at the Site:

Groundwater

RAOs for Public Health Protection:

- Prevent ingestion of groundwater with contaminant levels exceeding drinking water standards.
- Prevent contact with, or inhalation of volatiles, from contaminated groundwater.

RAOs for Environmental Protection:

 Restore ground water aquifer to pre-disposal/pre-release conditions, to the extent practicable. • Prevent the discharge of contaminants to surface water.

Soil

RAOs for Public Health Protection:

- Prevent ingestion/direct contact with contaminated soil.
- Prevent inhalation of or exposure from contaminants volatilizing from contaminants in soil.

RAOs for Environmental Protection:

- Prevent migration of contaminants that would result in groundwater or surface water contamination.
- Prevent impacts to biota from ingestion/direct contact with soil causing toxicity or impacts from bioaccumulation through the terrestrial food chain.

Currently, 6 NYCRR 375 subchapter 1.8(f)9 requires that land use criterion be considered when selecting a remedy for a site. As per 6 NYCRR 375 subchapter 1.8(g), the use of an individual property is to be either unrestricted or restricted. Unrestricted use is a use without imposed restrictions following remediation to Part 375-6 Remedial Program Soil Cleanup Objectives (SCOs) for unrestricted use (i.e., 6 NYCRR Table 6.8 [a]). Restricted uses include imposed controls and restrictions, such as institutional and engineering controls following remediation to Part 375 SCOs for restricted use such as restricted residential, commercial, or industrial use (i.e., 6 NYRCRR Table 6.8 [b]). The individual properties within OU-1 boundary (i.e., buildings and roads) are already developed and usage is not anticipated to change in the near or long term future. Therefore, proper institutional and engineering controls will be sufficient to achieve the RAOs. In summary, to achieve the remedial goals and RAOs for the OU-1 Site, attainment of Track 4 SCOs for commercial use is proposed in accordance with 6 NYCRR Part 375.

The current zones for each parcel based on the New York City Planning Commission Zoning Map 8c are included in Appendix A.

4.4 PROPOSED REMEDIAL ALTERNATIVE

The proposed remedial alternative consists of the following elements and is summarized on Figure 14;

- 1. Annual groundwater monitoring using the existing OU-1 monitoring well network.
- 2. Development and implementation of a SMP which will include a Soil Excavation and Handling Plan that will be implemented during future intrusive activities that will encounter MGP-impacted materials. The plan will include procedures to control site worker exposure to MGP-impacted materials, community air monitoring, and proper soil handling/disposal procedures.
- 3. Establishment of institutional controls in the form of deed restrictions on those properties within the former MGP site boundary as shown on Figure 14; specifically Manhattan Tax Map Block 1092, Lots 7R and 16. These deed restrictions will note the presence of possible contaminants and require the owner to allow compliance

- with conditions of the SMP. Institutional controls on these listed properties will also include a prohibition of groundwater usage, and allow use of the properties for commercial and industrial purposes as defined by local zoning laws.
- 4. Annual site inspections of areas subject to the SMP conditions or institutional controls identified on Figure 14 of the RAWP, to document the site usage and any change in OU-1 site features (e.g., paving, buildings). Changes to site use and/or site features may require re-evaluation of remedial alternatives and/or the extent of areas requiring SMPs and deed restrictions.

Considering the current and future usage of the OU-1 Site, the remedial alternative outlined above is proposed. As discussed below, and per DER-10 subsection 4.2(a)1, the proposed remedial alternative was evaluated against following two threshold criteria.

• Overall Protection of Public Health and the Environment

This criterion is an assessment of whether the alternative meets requirements that are protective of human health and the environment. Overall protection of human health and the environment considers how the proposed remedial alternative prevents or mitigates potential risks. Since the OU-1 is currently paved or covered with concrete building slabs, the potential for exposure to MGP-impacted soil is minimal. In addition, groundwater on-site and in the vicinity of the Site is not utilized for potable purposes. The proposed remedial alternative consists of the development and implementation of a long-term monitoring program and institutional controls to avoid the creation of a completed exposure pathway.

By developing institutional controls on subsurface soils and institutional and engineering controls for groundwater, the risk of human exposure to residual impacts for soil and groundwater can be significantly limited at OU-1. As per NYSDEC's DER-10, a Site Management Plan (SMP) is required where an implementation of institutional and engineering controls is required. The SMP will be applied to the areas shown on Figure 14.

• Compliance with remedial goals, RAOs, and applicable SCGs

By implementing a SMP, direct contact with soil and groundwater will be eliminated or controlled. Exposure to MGP impacted materials will be under controlled conditions reducing potential risks to workers and the community.

4.4.1 Groundwater Monitoring Program

Groundwater samples will be collected from the existing OU-1 monitoring well network which includes MW-7 to MW-11, MW-16, and MW-20 (Figure 14) on an annual basis. Following four sampling events, the data will be evaluated and a recommendation will be made for future monitoring activities. If appropriate based on the data obtained, site conditions, and site use, Con Edison may request from the NYSDEC and NYSDOH that the monitoring frequency and/or parameters be modified.

During each groundwater monitoring event, a comprehensive round of groundwater levels will also be obtained from all accessible monitoring wells at both OU-1 and OU-2.

4.4.2 Site Management Plan

The purpose of the SMP is to provide:

- A description of EC/ICs for OU-1;
- The basic operation and intended role of each implemented EC/IC;
- A description of the features that should be evaluated during each periodic inspection and compliance certification period;
- A description of plans and procedures to be followed for implementation of EC/ICs, such as the implementation of an Excavation Plan for the safe handling of MGP related impacted soils that may be disturbed during maintenance, redevelopment or subsurface utility repair/relocation;
- Any other provisions necessary to identify or establish methods for implementing the EC/ICs required by the site remedy, as determined by the NYSDEC; and
- A description of the reporting requirements for these controls.
- A description of the key components of the ICs created as to be stated in the Deed Restriction documentation for the portions of the site where they apply (Lots 7A and 16 on Block 1092);

The SMP will be developed for the areas shown on Figure 14 once NYSDEC approves this RAWP for OU-1. At a minimum, the SMP will include following items:

- The notification requirements for future soil disturbance activities that will encounter MGP-impacted materials, including building renovation/expansion, subsurface utility line repair/relocation, and new construction;
- Soil Excavation and Handling Plan;
- A flow chart showing guidelines for intrusive activities (Figure 15)
- Monitoring of ECs for groundwater;
- Requirements for evaluation of the need for additional investigation or further delineation based on accessibility due to new site construction or changes in site use;
- Requirements for annual inspections and certifications in accordance with DER-10; and
- Groundwater Monitoring Program.

4.4.3 Health and Safety

For future intrusive construction activities, the contractor or owner will prepare a site-specific Health and Safety Plan (HASP) that meets the requirements of DER-10, and 29 CFR 1910, 29 CFR 1926, and all other applicable federal, New York State and local laws and regulations.

The New York State Department of Health (NYSDOH) requires that during intrusion activities at contaminated sites, real-time monitoring for VOCs and particulates (i.e., dust) be conducted at the downwind perimeter of each designated work area. This air monitoring should be conducted during future intrusive remediation or construction excavation activities in

accordance with the NYSDOH Generic Community Air Monitoring Plan (CAMP) provided as Appendix B.

The purpose of the air monitoring program is to ensure that the community and general public are not exposed to hazardous constituents at levels above accepted regulatory limits. For the future remediation and construction activities, the worker protection and community air monitoring will be conducted by a contractor or owner's representative who will have the authority to act as the Site Health and Safety Officer (HSO).

4.4.4 Deed Restrictions

The deed restrictions envisioned for the affected property (see areas subject to institutional controls on Figure 14) include the restriction of property use to a commercial purpose and groundwater use restrictions until such time that the soil and groundwater are of acceptable quality as determined by NYSDEC.

4.4.5 Annual Site Inspections

In accordance with DER-10 Section 6.3, a Periodic Review Report (PRR) will be submitted to the NYSDEC to document the efficacy of the institutional controls. An inspection checklist that will be used during the PRR is included in Appendix C. The PRR will be signed by a professional engineer or other qualified environmental professional. If changes are noted, the PRR will include documentation explaining why the certification cannot be rendered and a statement of proposed corrective measures with a proposed schedule for implementing the corrective action.

SCHEDULE

The schedule presented below is based on completing the RAWP and submitting Deed Restrictions (DR) for the affected OU-1 property. It is anticipated that the Final RAWP will be prepared after public comments are received on this RAWP. It is important to note that the schedule shown below presents the duration of time to complete the described tasks and tasks are dependent upon the successful completion of an earlier task (e.g. Final RAWP cannot be completed until the public comments are received).

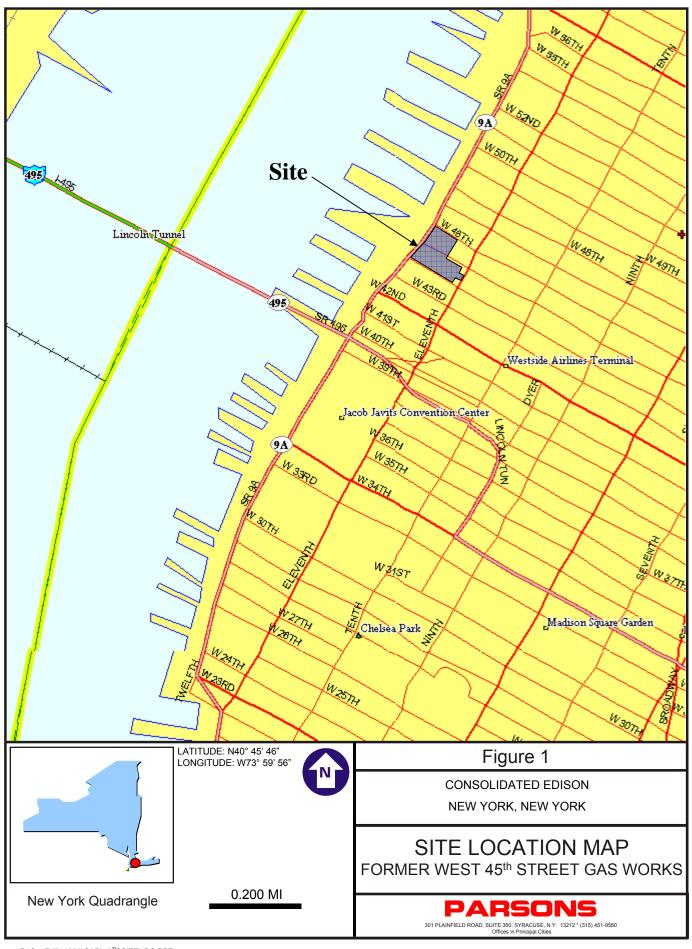
Task	Duration
Public Comments	30 Days
Revised RAWP as per the public comments	6 Weeks
Draft SMP	12 Weeks
NYSDEC Comments on SMP	6 Weeks
Deed Restriction(s)	TBD
Final SMP	4 Weeks

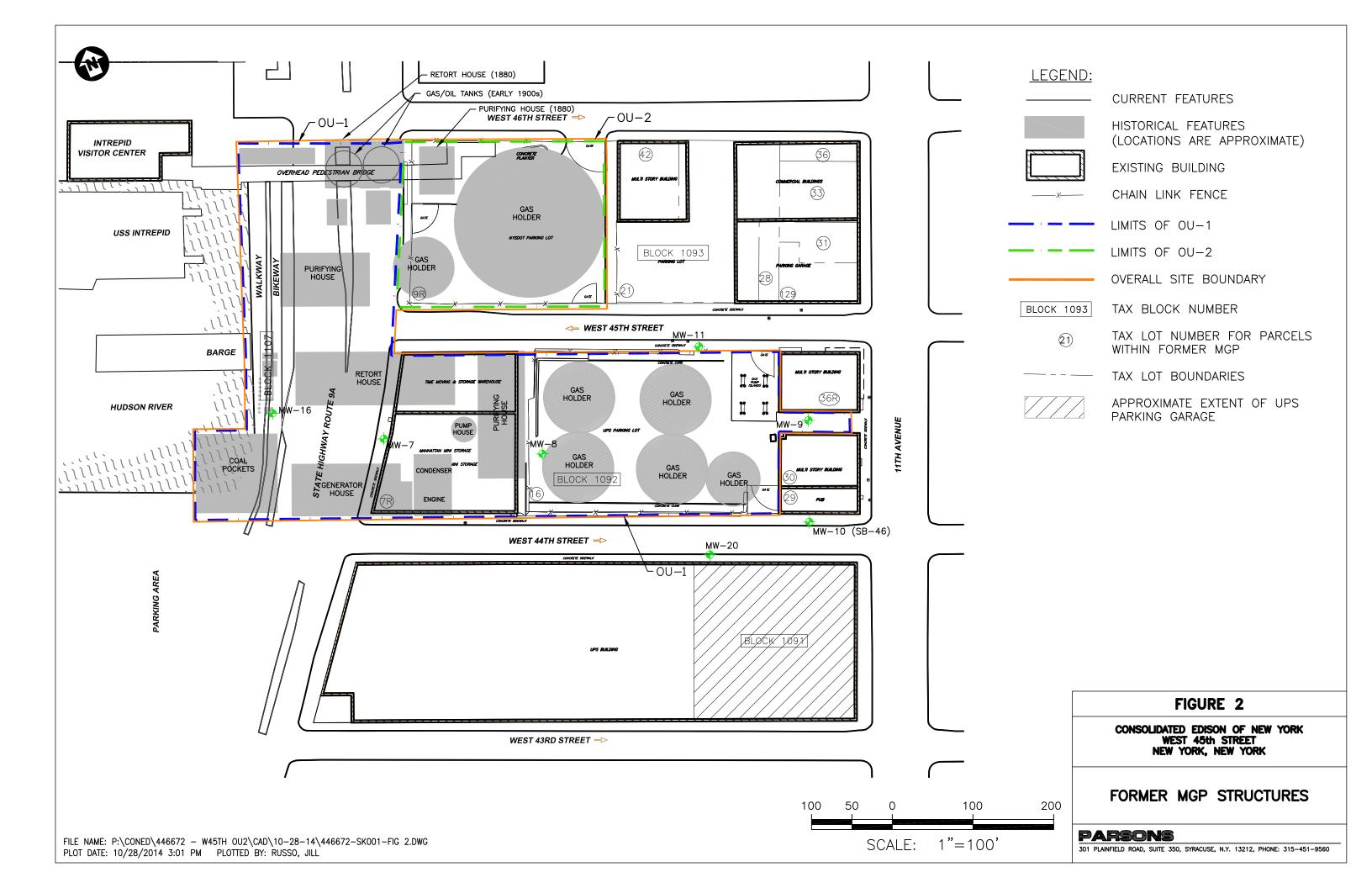
REFERENCES

- EDR, 2002. Environmental Data Resources (EDR) Inc., 2002. Report of E. 111th St. Works, E. 111th St./Second Avenue, Manhattan, NY. Inquiry Number 745386.1s. March 14, 2002.
- NYSDOH, 2005. New York State Department of Health (NYSDOH), 2005. Guidance for Evaluating Soil Vapor Intrusion in New York State. Public Comment Draft February 2005.
- NYSDEC. 1998. Division of Water Technical and Operational Guidance Series (1.1.1), Ambient Water Quality Standards and Guidance Values and Groundwater Effluent Limitations. June 1998.
- NYSDEC, 2006. 6 NYCRR Part 375 Environmental Remediation Programs, New York State Department of Environmental Conservation, December 14, 2006.
- NYSDEC, 2010. DER-10 Technical Guidance for Site Investigation and Remediation, May 3, 2010.
- NYSDEC, 2009. Commissioner Policy CP-43 Groundwater Monitoring Well Decommissioning. August 2009.
- Parsons, 2002. West 45th Street Gas Works, Site History Report. Prepared on behalf of con Edison.
- Parsons, 2003. Site Characterization Report for the Former West 45th Street Gas Works Site (Operable Unit 2). Prepared on the behalf of con Edison.
- Parsons, 2005. Site Characterization Work Plan for the Former West 45th Street Works Site. Prepared on the behalf of Con Edison.
- Parsons, 2006. Remedial Investigation Work Plan. Prepared on the behalf of Con Edison.
- Parsons, 2011. Remedial Investigation Report for the Former West 45th Street Gas Works Site. Prepared on the behalf of Con Edison.
- Sanborn, 1911. Sanborn Insurance Maps Supplied by EDR for years 1911, 1939, 1951, 1969, 1980, 1986, 1991, 1994, and 1996.
- USEPA, 1999. United Stated Environmental Protection Agency CLP National Functional Guidelines for Organic Data Review, USEPA, October 1999.
- USEPA, 2004. United Stated Environmental Protection Agency CLP National Functional Guidelines for Inorganic Data Review, USEPA, October 2004.

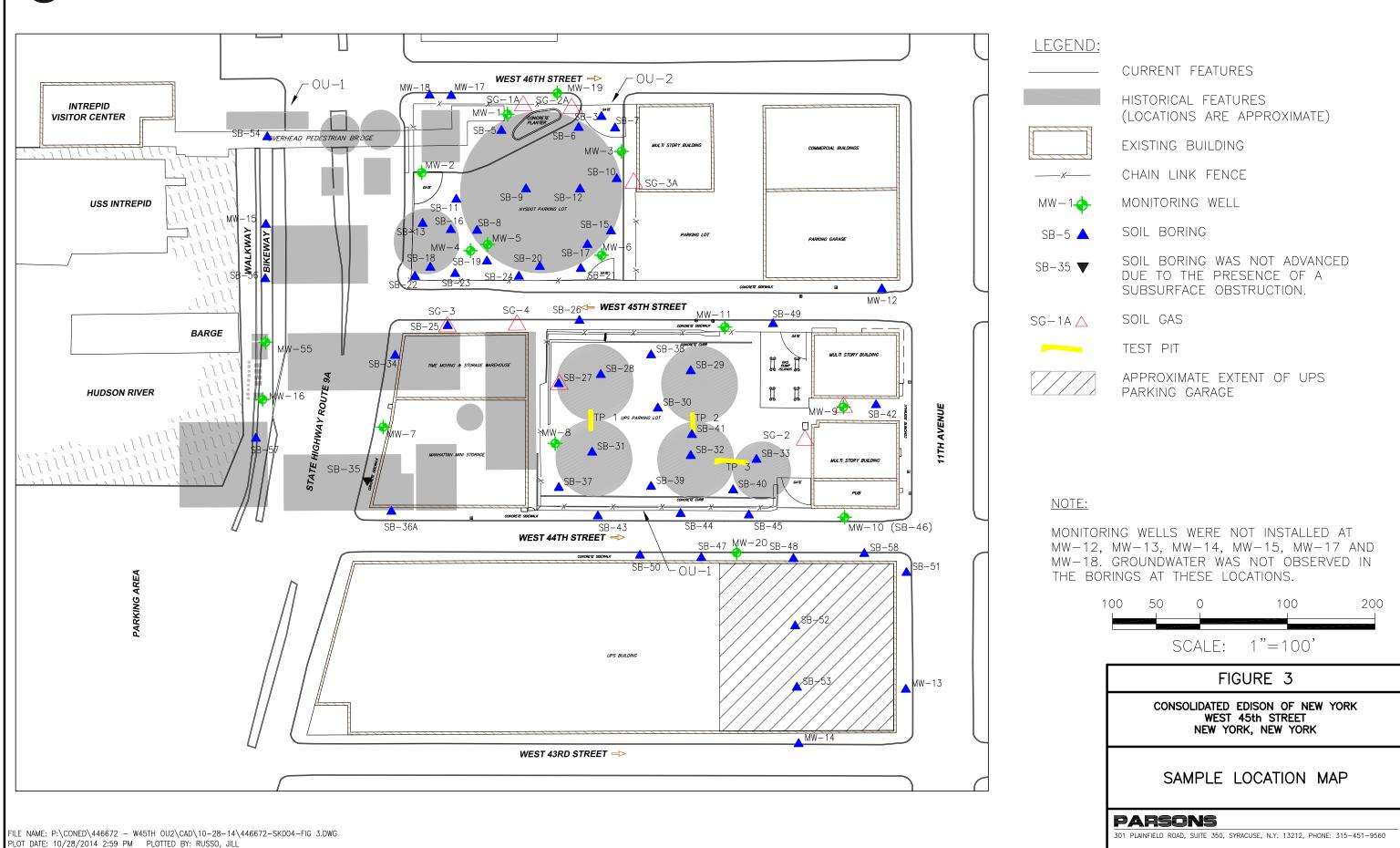
.

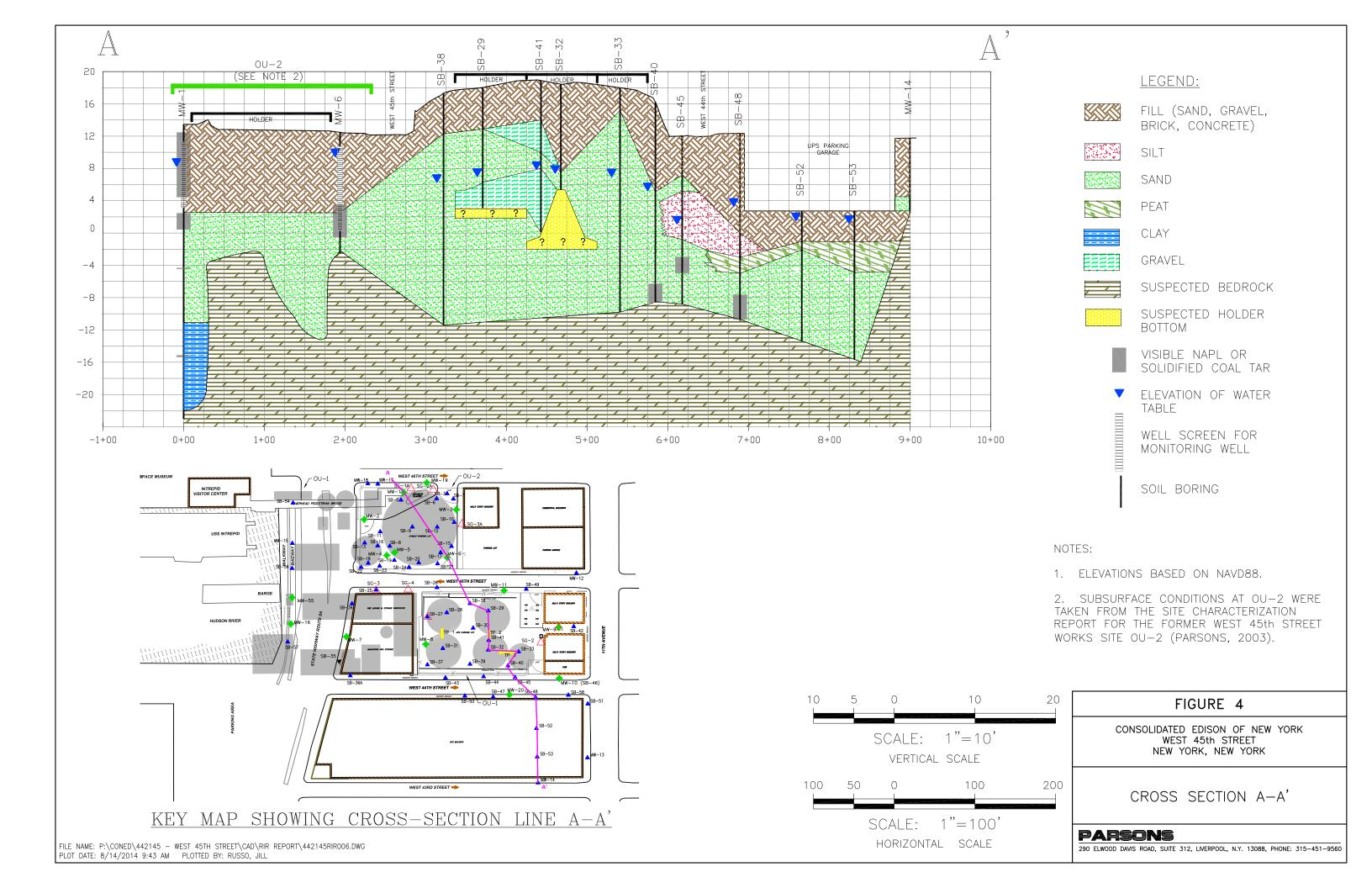
FIGURES

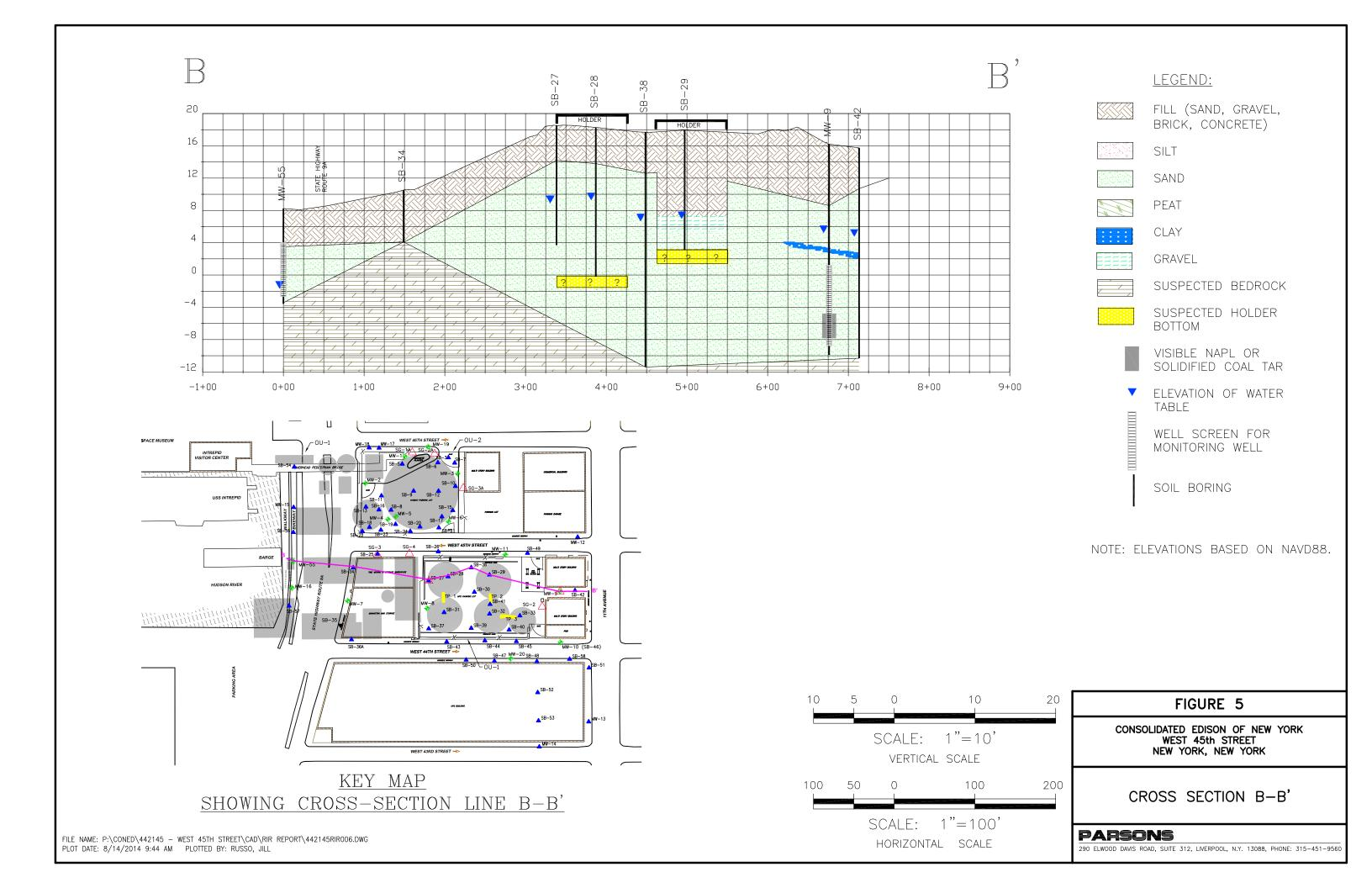


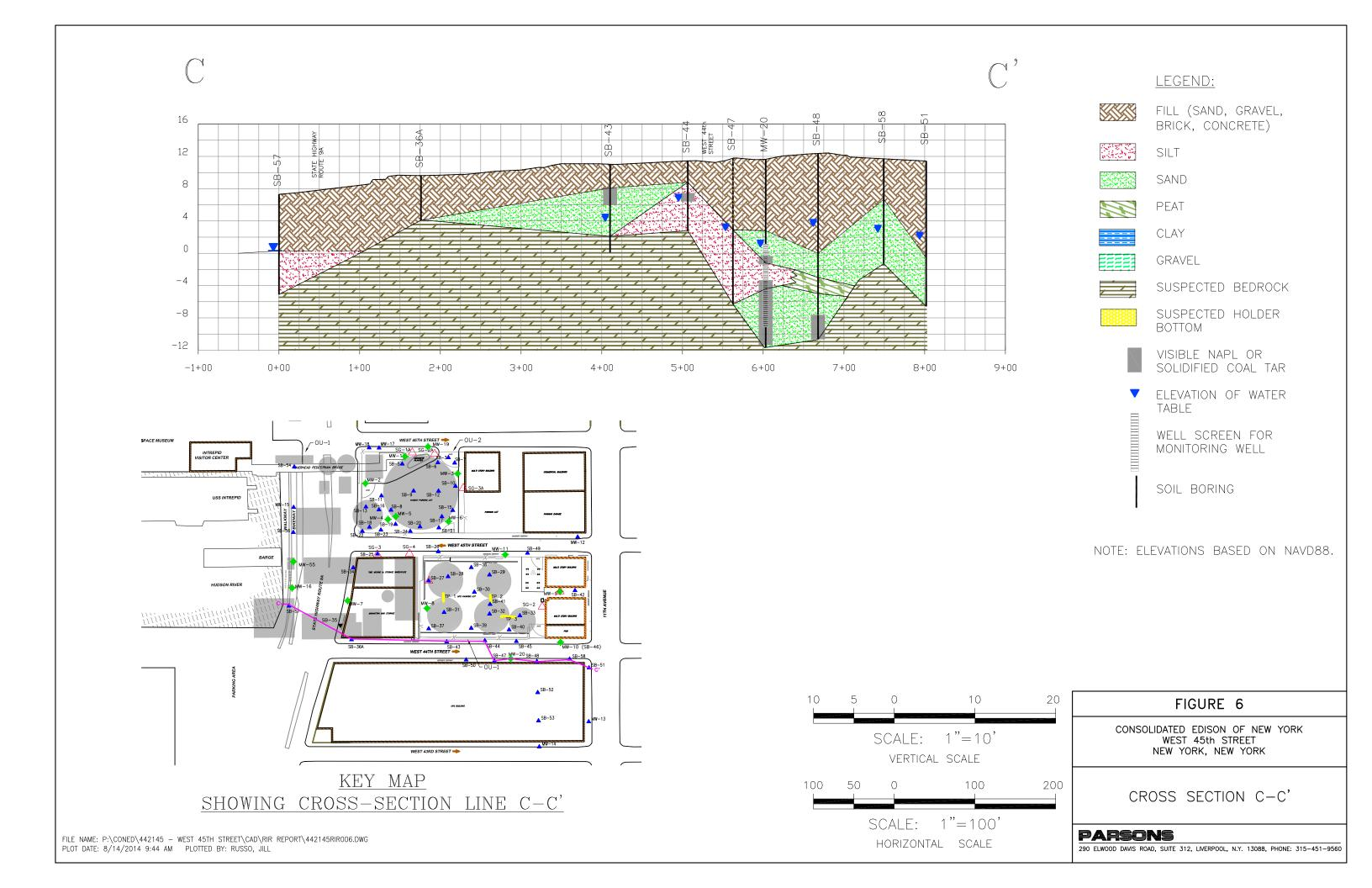




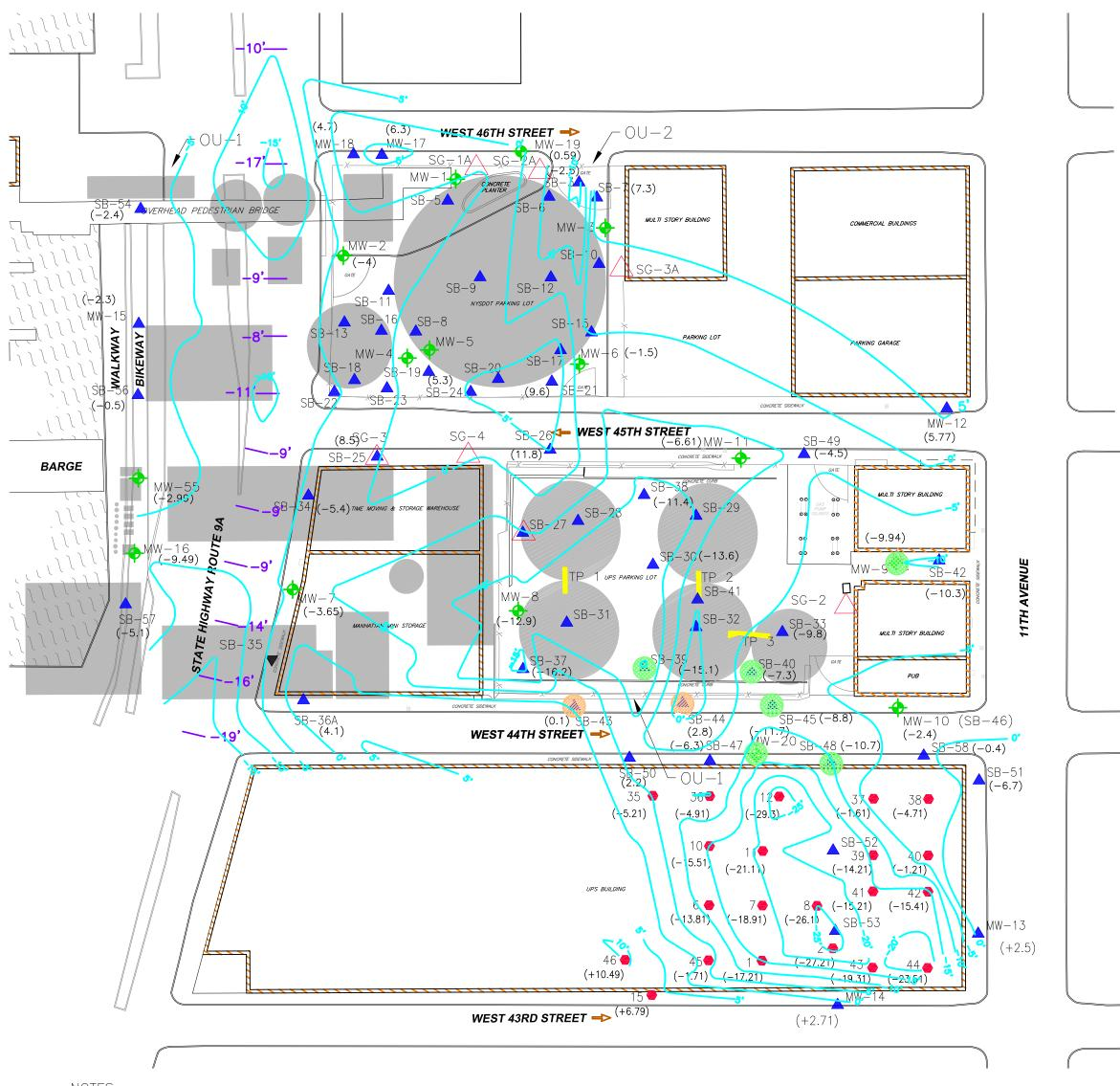












TEST PIT HISTORICAL BORINGS (10.15) SUSPECTED BEDROCK ELEVATION (NAVD88)

LEGEND:

MW-1-

SB-35 ▼

SOLIDIFIED COAL TAR OBSERVED

CURRENT FEATURES

HISTORICAL FEATURES

EXISTING BUILDING

CHAIN LINK FENCE

MONITORING WELL

SOIL BORING

MEDIAN

(LOCATIONS ARE APPROXIMATE)

9----- INTERCEPTING SEWER

NAPL OBSERVED

SUSPECTED BEDROCK ELEVATION 5 FT CONTOURS (DASHED WHERE INFERRED)

SOIL BORING SB-35 WAS NOT ADVANCED DUE TO THE PRESENCE SUBSURFACE OBSTRUCTION.

NAPL OBSERVATIONS

COAL TAR OBSERVATIONS

LOCATION APPROXIMATE DEPTH
OBSERVED (FEET bgs)

SB-43 3-5'
SB-44 4-5'

 LOCATION
 APPROXIMATE DEPTH OBSERVED (FEET bgs)

 MW-9
 21-24'

 MW-20
 12-13'; 15-23'

 SB-39
 31-33'

 SB-40
 23-25'

 SB-45
 15-17'

 SB-48
 20-23'

NOTES:

- 1. CONTOURS TO BEDROCK ARE BASED ON INTERPRETATION OF AVAILABLE DESCRIPTIONS OF BORING LOGS AND FIELD NOTES.
- 2. CONTOURS HAVE BEEN DRAWN IN REFERENCE TO NATURAL BEDROCK STRUCTURE, TRENDING IN A NORTHEAST DIRECTION, DIPPING AT APPROXIMATELY 55 TO 75 DEGREES SOUTHWEST.
- 3. ELEVATIONS ALONG STATE HIGHWAY ROUTE 9A WERE TAKEN FROM THE CITY OF NEW YORK BUREAU OF WATER POLLUTION CONTROL SEWER MAPS (INTERCEPTING SEWER), JULY 1968.
- 4. NON-BEDROCK REFUSAL WAS ENCOUNTERED AT MW-1, MW-3, MW-4, MW-5, SB-27, SB-28, SB-29, SB-31, SB-32 AND SB-41.
- 5. HISTORICAL BORING LOCATIONS AND ELEVATIONS ARE ESTIMATED BASED ON HISTORICAL DRAWINGS OBTAINED FROM UPS DATED 1959. IT WAS ASSUMED ELEVATIONS ILLUSTRATED ON THE HISTORICAL DRAWINGS WERE BASED ON NGVD29. ELEVATIONS WERE CONVERTED TO NAVD88.
- 6. ELEVATIONS BASED ON NAVD88.

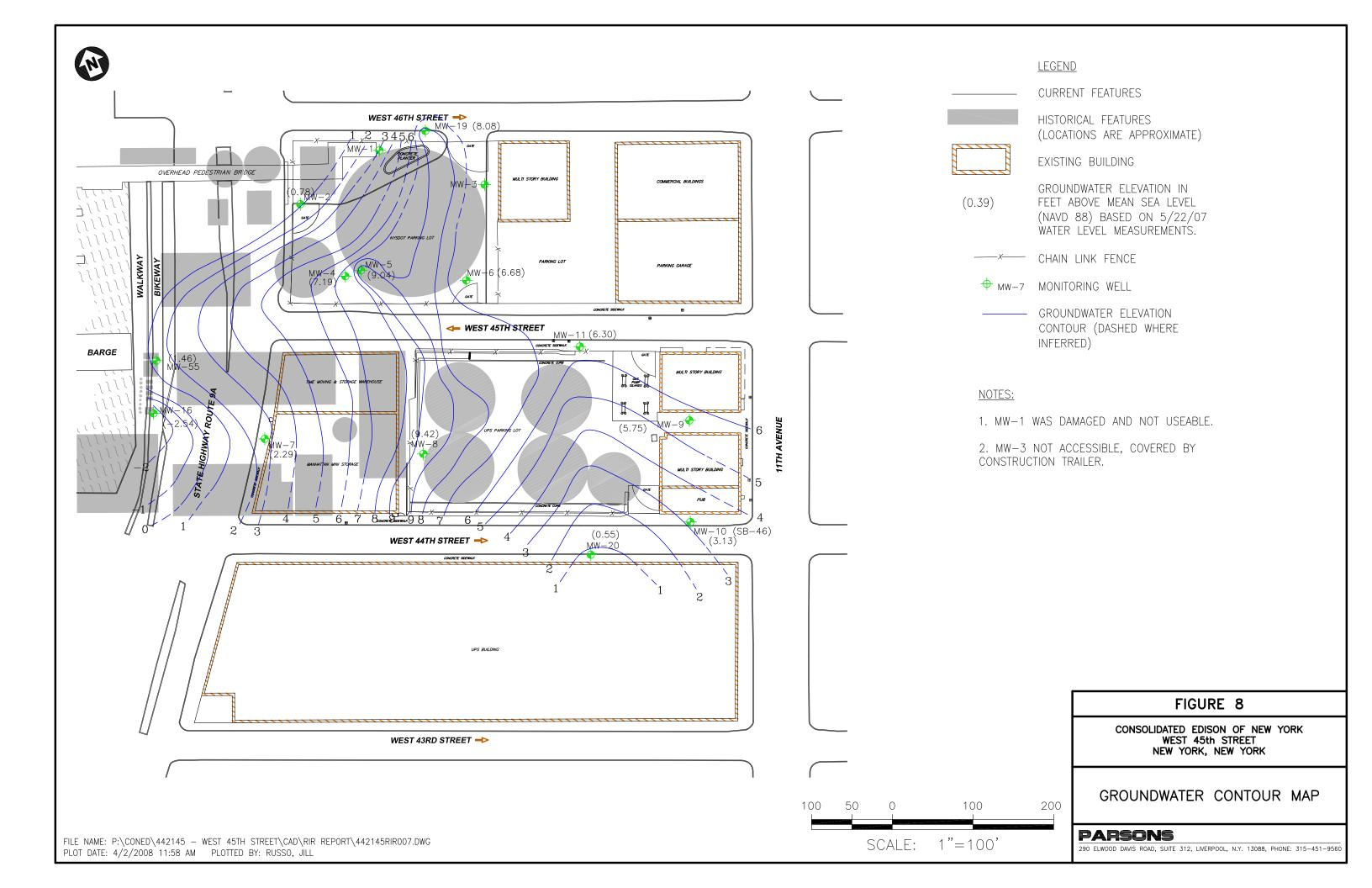
80 40 0 80 160 SCALE: 1"=80' CONSOLIDATED EDISON OF NEW YORK
WEST 45th STREET
NEW YORK, NEW YORK

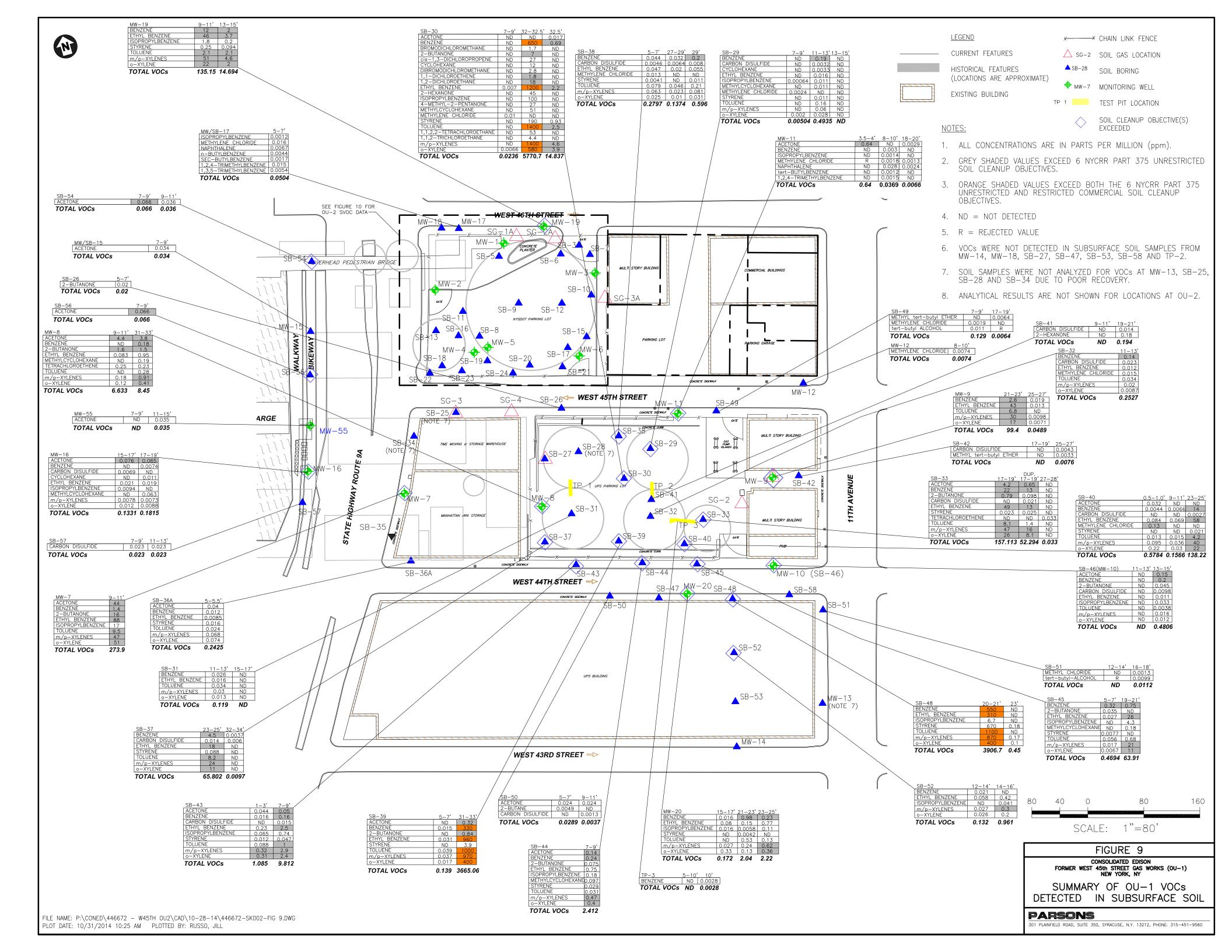
FIGURE 7

SUSPECTED BEDROCK ELEVATIONS AND NAPL SUMMARY

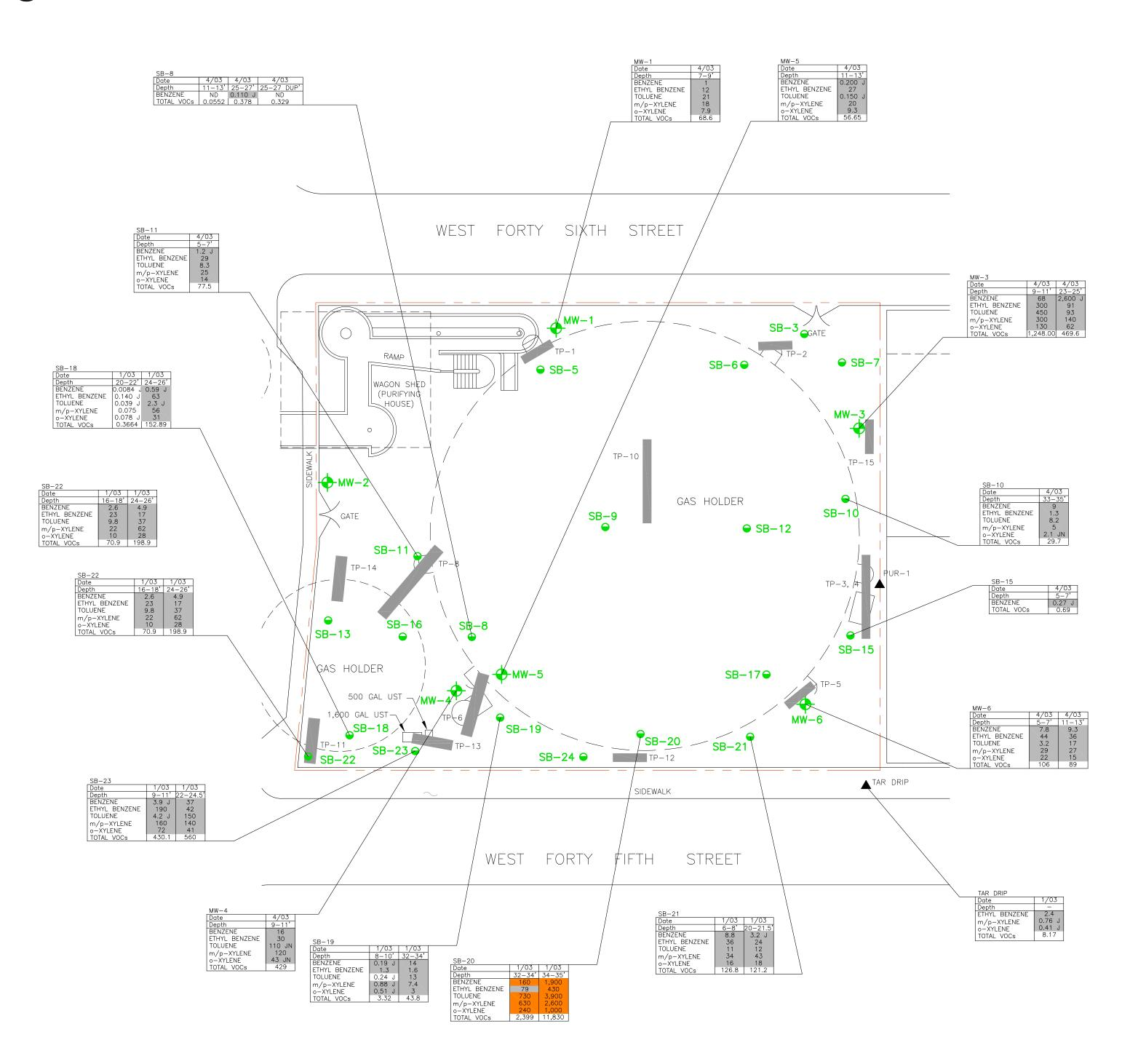
PARSONS301 PLAINFIELD ROAD, SUITE 350, SYRACUSE, N.Y. 13212, PHONE: 315-451-9560

FILE NAME: S:\446340 - W45TH ST\CAD\446340-C004.DWG PLOT DATE: 6/16/2011 10:41 AM PLOTTED BY: MCFARLANE, TANESHA









LEGEND:

---- FORMER MGP STRUCTURES

● SB-23 SOIL BORING LOCATION

♦ MW-1 MONITORING WELL LOCATION

TEST PIT LOCATION

▲ GRAB SAMPLE LOCATION

NOTES:

ALL CONCENTRATIONS ARE IN PARTS PER MILLION (PPM)

47 J SHADED VALUES EXCEEDS 6 NYCRR PART 375 UNRESTRICTED SOIL USE CLEANUP OBJECTIVES

110 J BOLD VALUES EXCEEDS 6 NYCRR PART 375 UNRESTRICTED AND COMMERCIAL USE SOIL CLEANUP OBJECTIVES

VOCs	6 NYCRR	6 NYCRR
	Part 375	Part 375
	Unrestricted Use	Commercial
	Soil	Use
	Cleanup	Soil
	Objectives	Cleanup
Benzene	0.06	44
Ethyl Benzene	1	390
Toluene	0.7	500
m/p-Xylene	0.26	500
o-Xylene	0.26	

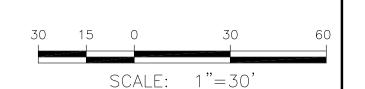


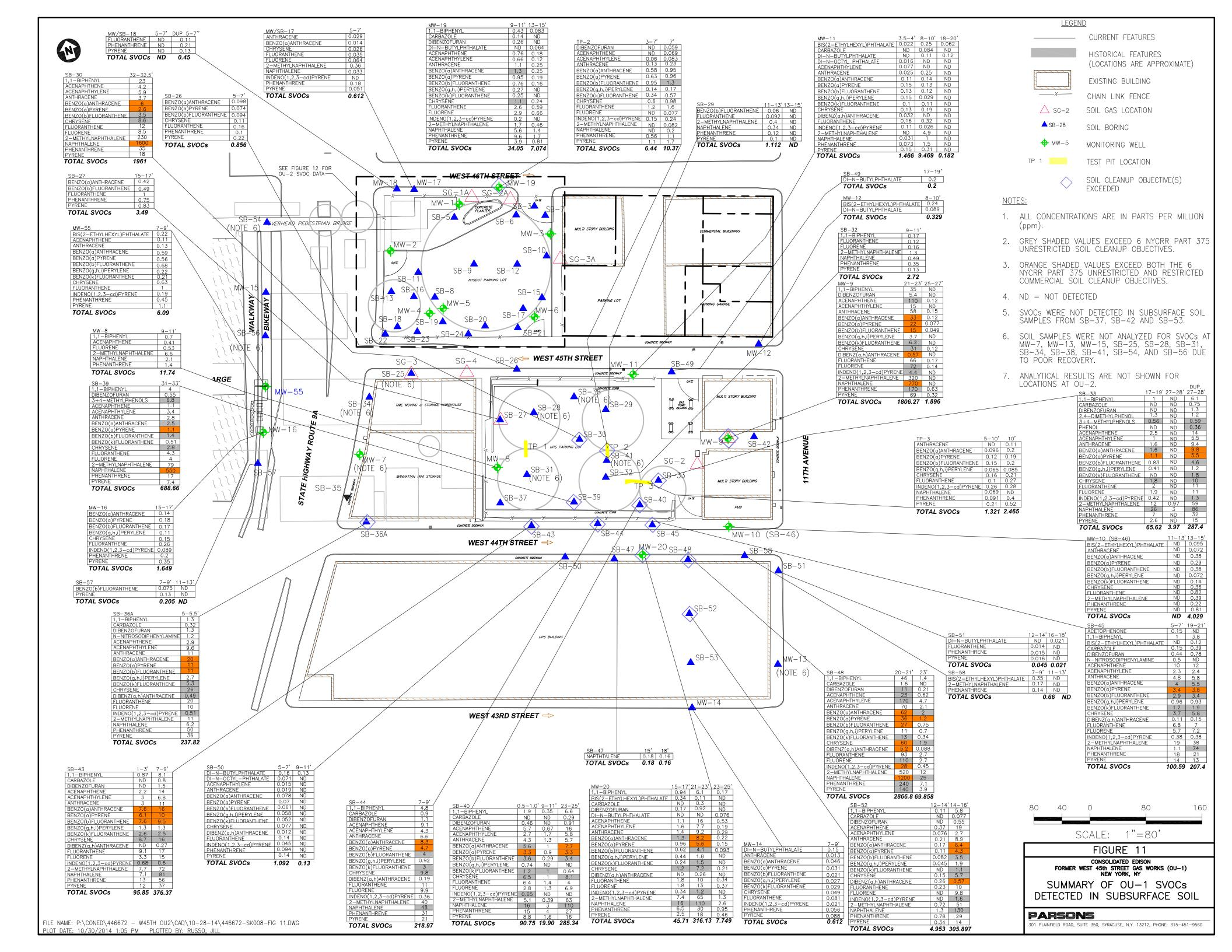
FIGURE 10

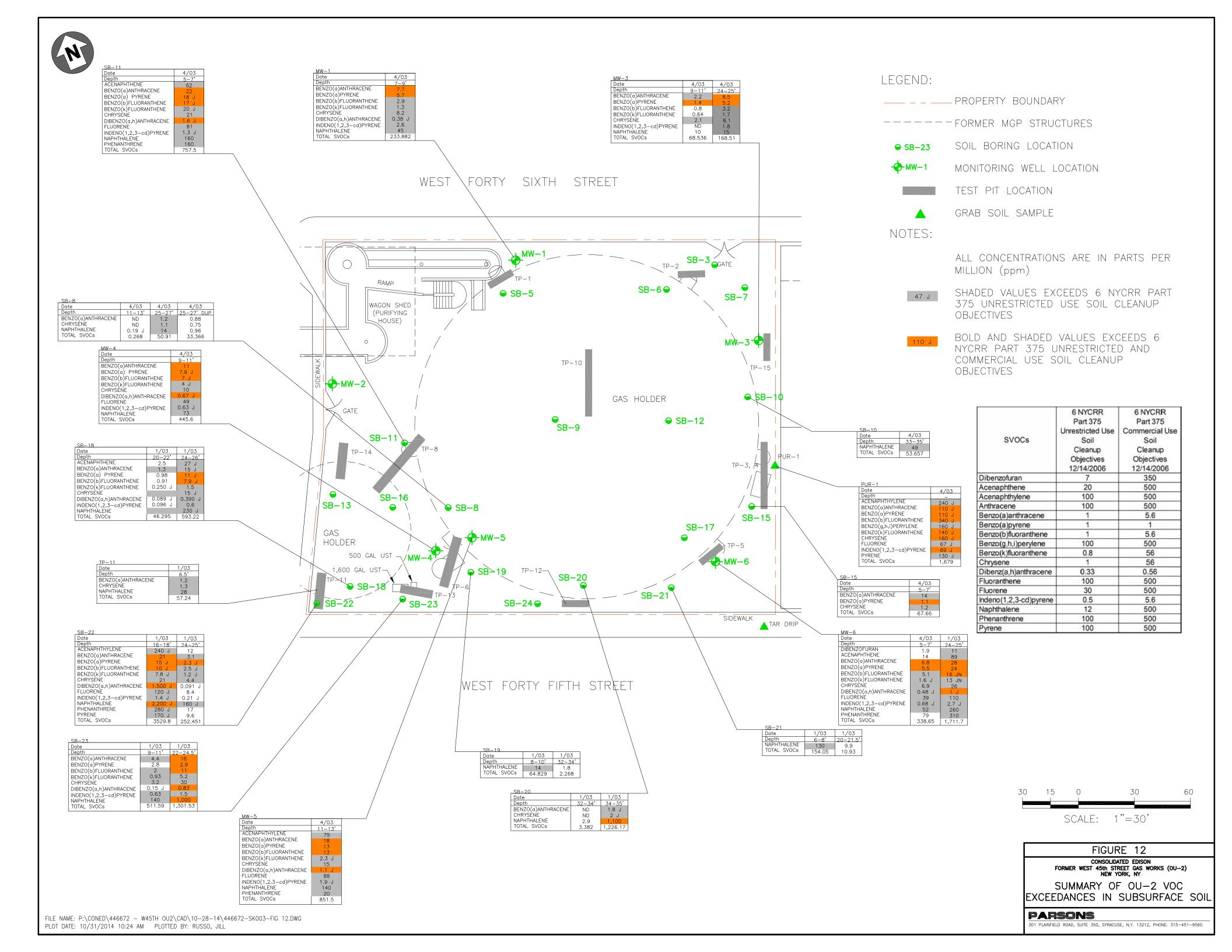
CONSOLIDATED EDISON
FORMER WEST 45th STREET GAS WORKS (OU-2)
NEW YORK, NY

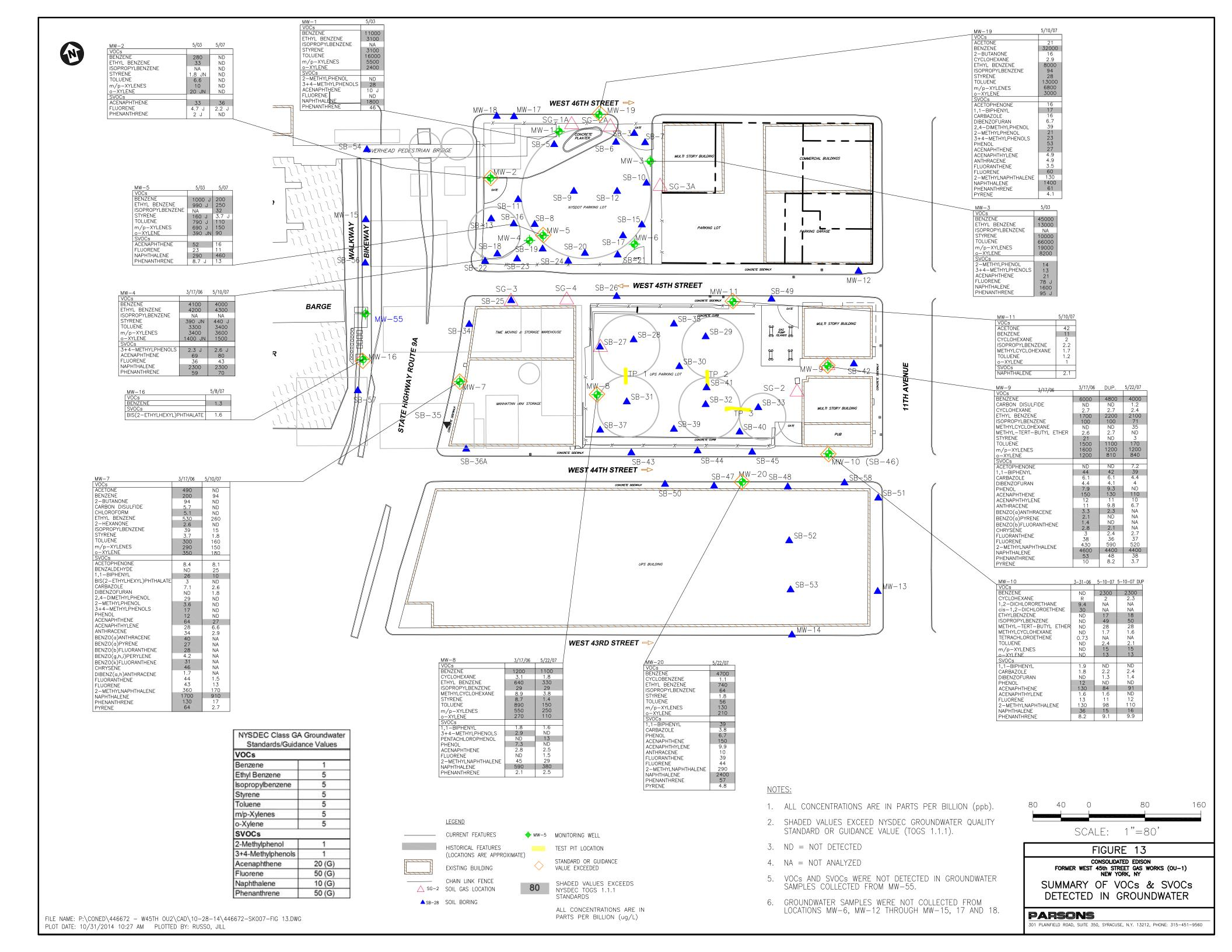
SUMMARY OF OU-2 VOC
EXCEEDANCES IN SUBSURFACE SOIL

PARSONS

301 PLAINFIELD ROAD, SUITE 350, SYRACUSE, N.Y. 13212, PHONE: 315-451-9560









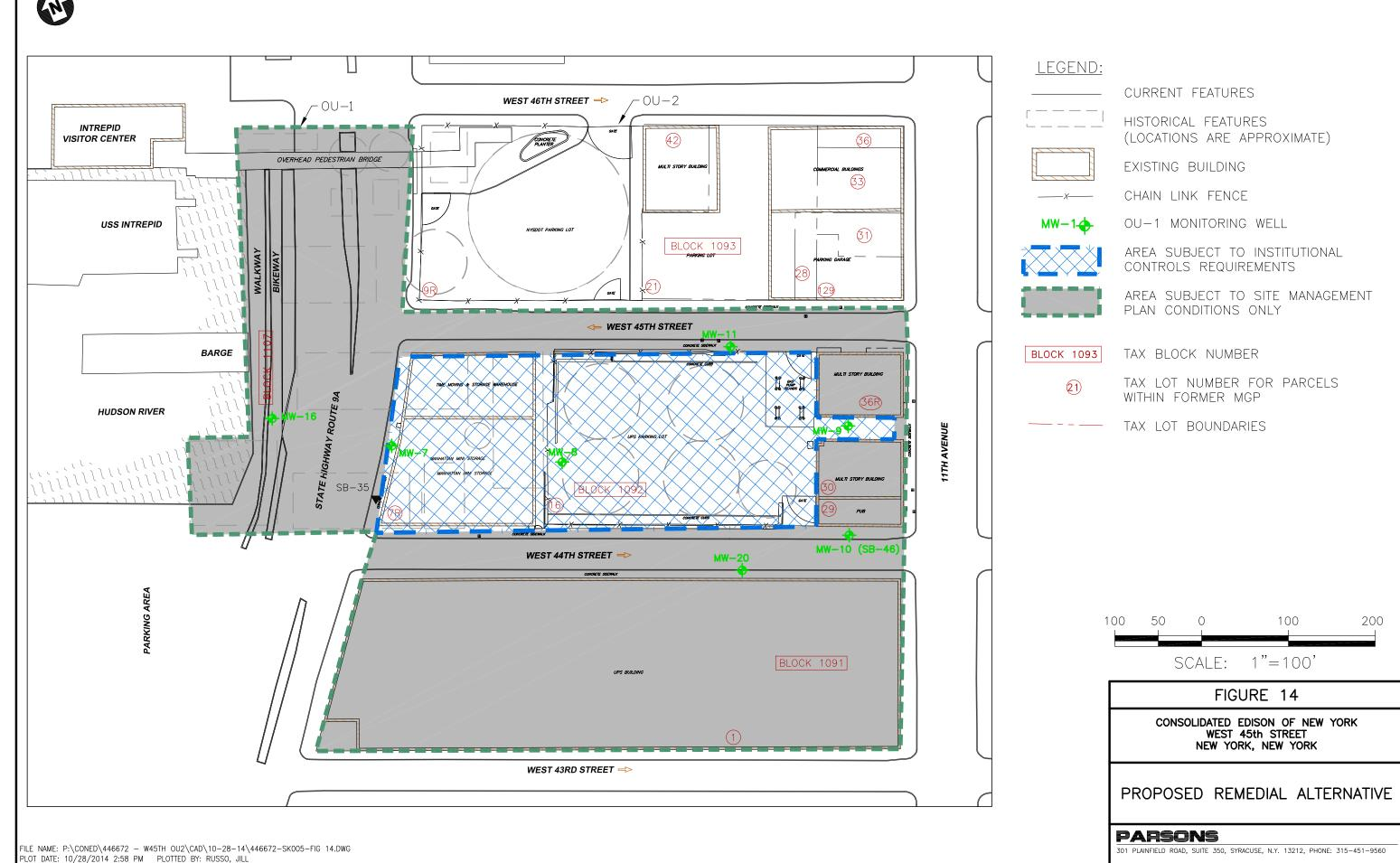
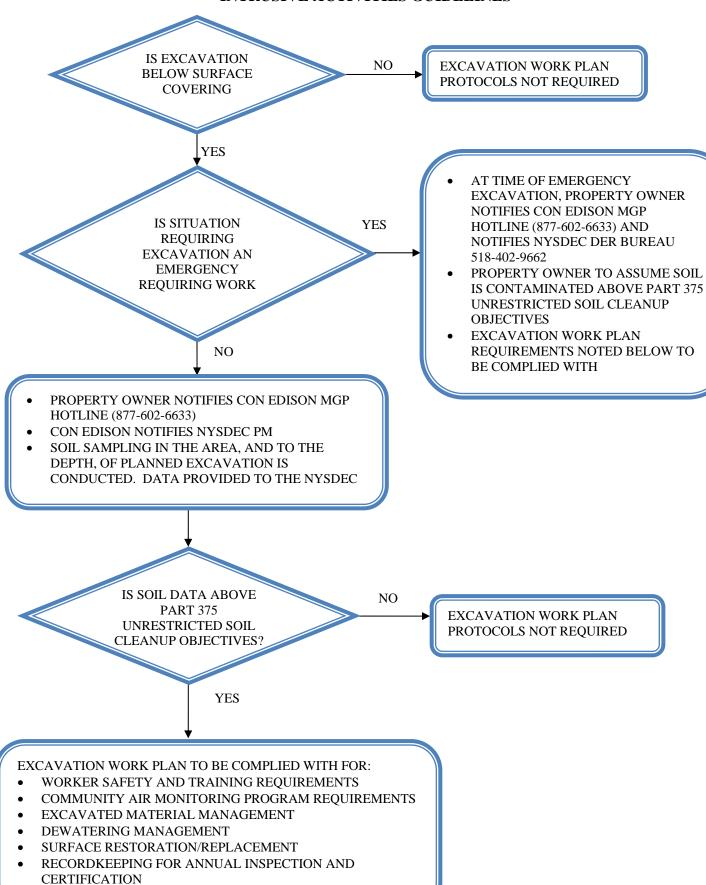


Figure 15
Former West 45th Street Gas Works Site – OU 1
Remedial Action Work Plan
INTRUSIVE ACTIVITIES GUIDELINES



TABLES

Table 1 Remedial Action Work Plan West 45th Street Operable Unit 1 - Sample Summary

Location	Sample ID	Depth (bgs)	TCL VOCs	TCL SVOCs	TAL Metals	Cyanide	Hydrocarbon Fingerprint	Available Cyanide	TO-15
		SOIL SAMPI							
MW-7	MW-7 (9-11)	9-11'	X						<u>L</u>
MW-8	MW-8 (9-11)	9-11'	X	X	X	X			<u> </u>
	MW-8 (31-33)	31-33'	X						<u> </u>
MW-9	MW-9 (21-23)	21-23'	X	X	X	X	X		
2 077 10	MW-9 (25-27)	25-27'	X	X	X	X			
MW-10	SB-46 (11-13)	11-13'	X	X	X	X			
MW-11	SB-46 (13-15) MW-11 (3.5-4)	13-15' 3.5-4	X	X	X	X			
IVI VV -1 1	MW-11 (3.3-4) MW-11 (8-10)	8-10'	X	X	X	X			
	MW-11 (8-10)	18-20'	X	X	X	X			
MW-12	MW-12(8-10)	8-10'	X	X	X	X			
MW-14	MW-14(7-9)	7-9'	X	X	X	X			
MW-15	MW-15(7-9)	7-9'	X						
MW-16	MW-16(15-17)	15-17'	X	X	X	X			
	MW-16(17-19)	17-19	X						
MW-17	MW-17(5-7)	5-7'	X	X	X	X			
MW-18	MW-18(5-7)	5-7'	X	X	X	X			
	MW-18(500-700)*	5-7'	X	X	X	X			
MW-19	MW-19(9-11)	9-11'	X	X	X	X			
	MW-19(13-15)	13-15'	X	X	X	X			
MW-20	MW-20(15-17)	15-17'	X	X	X	X			
	MW-20(21-23)	21-23'	X	X	X	X			
	MW-20(23-25)	23-25'	X	X	X	X			
MW-55	MW-55(7-9)	7-9'	X	X	X	X			
	MW-55(11-13)	11-13'	X						
SB-26	SB-26 (5-7)	5-7'	X	X	X	X			
SB-27	SB-27 (9-11)	9-11'	X						
	SB-27 (15-17)	15-17'	X	X	X	X			
SB-29	SB-29 (7-9)	7-9'	X						
	SB-29 (11-13)	11-13'	X	X	X	X			
	SB-29 (13-15)	13-15'	X	X	X	X			
SB-30	SB-30 (7-9)	7-9'	X						
	SB-30 (32-32.5)	32-32.5'	X	X	X	X			
CD 21	SB-30 (32.5)	32.5'	X		37				
SB-31	SB-31 (11-13)	11-13'	X		X				
CD 22	SB-31 (15-17)	15-17' 9-11'	X	v	v	v			
SB-32	SB-32 (9-11) SB-32 (11-13)	11-13'	X	X	X	X			
SB-33	SB-32 (11-13) SB-33 (17-19)	17-19'	X	X	X	X			
3D-33	SB-33 (17-19)*	17-19'	X	X	X	X			
	SB-33 (27-28)	27-28'	X	X	X	X			
SB-36A	SB-36A (5-5.5)	5-5.5'	X	X	X	X			╁
SB-37	SB-37 (23-25)	23-25'	X						
3D 37	SB-37 (32-34)	32-34'	X	X	X	X			
SB-38	SB-38 (5-7)	5-7'	X						
02 00	SB-38 (27-29)	27-29'	X						
	SB-38 (29)	29'	X						
SB-39	SB-39 (5-7)	5-7'	X						
	SB-39 (29-31)	29-31'					X		
	SB-39 (31-33)	31-33'	X	X	X	X			
SB-40	SB-40 (0.5-1.0)	0.5-1.0'	X	X	X	X			Ĺ
	SB-40 (9-11)	9-11'	X	X	X	X			$oxed{L}$
	SB-40 (23-25)	23-25'	X	X	X	X			
SB-41	SB-41 (9-11)	9-11'	X						
	SB-41 (19-21)	19-21'	X						
SB-42	SB-42 (17-19)	17-19'	X	X	X	X			-
OD 46	SB-42 (25-27)	25-27'	X						
SB-43	SB-43 (1-3)	1-3'	X	X	X	X	77		
	SB-43 (3.5')	3.5'	*7	37	37	37	X		-
CD 44	SB-43 (7-9)	7-9'	X	X	X	X			-
SB-44 SD-45	SB-44 (7-9)	7-9'	X	X	X	X			-
SB-45	SB-45 (5-7)	5-7'	X	X	X	X			_
SB-46	SB-45 (19-21)	19-21'	X		X	X			⊢
υ υ-4 0	SB-46 (11-13) SB-46 (13-15)	11-13' 13-15'	X	X	X	X			₩

Table 1 Remedial Action Work Plan West 45th Street Operable Unit 1 - Sample Summary

Location	Sample ID	Depth (bgs)	TCL VOCs	TCL SVOCs	TAL Metals	Cyanide	Hydrocarbon Fingerprint	Available Cyanide	TO-15
SB-47	SB-47(15)	15'	X	X	X	X			
	SB-47 (18)	18'	X	X	X	X			
SB-48	SB-48 (20-21)	20-21'	X	X	X	X			
	SB-48 (23)	23'	X	X	X	X			
SB-49	SB-49(7-9)	7-9'	X						
	SB-49(17-19)	17-19'	X	X	X	X			
SB-50	SB-50(5-7)	5-7'	X	X	X	X			
	SB-50(9-11)	9-11'	X	X	X	X			
SB-51	SB-51(12-14)	12-14'	X	X	X	X			
~~	SB-51(16-18)	16-18'	X	X	X	X			
SB-52	SB-52(12-14)	12-14'	X	X	X	X			
CD 52	SB-52(14-16)	14-16'	X	X	X	X			
SB-53	SB-53(15-17)	15-17'	X	X	X	X			
SB-54	SB-53(17-19)	17-19' 7-9'	X	X	X	X			
SB-54	SB-54(7-9)		X						
SB-56	SB-54(9-11) SB-56(7-9)	9-11' 7-9'	X						
SB-50	SB-57(7-9)	7-9'	X	X	X	X			
3D-37	SB_57(11-13)	11-13'	X	X	X	X			
SB-58	SB-58(7-9)	7-9'	X	X	X	X			
3 D -30	SB-58(11-13)	11-13'	X	X	X	X			
TP-2	TP-2 (3-7)	3-7'	X	X	X	X			
11 2	TP-2 (7)	7'	X	X	X	X			
TP-3	TP-3 (5-10)	5-10'	X	X	X	X			
	TP-3 (10)	10'	X	X	X	X			
	\ /	UNDWATER S	SAM	PLE	S				
MW-7	MW-7	NA	X	X	X	X		X	
MW-7 Diss	MW-7 Diss	NA			X				
MW-8	MW-8	NA	X	X	X	X		X	
MW-9	MW-9	NA	X	X	X	X		X	
MW-9 Diss	MW-9 Diss	NA			X				
MW-9	MW-9*	NA	X	X	X	X		X	
MW-9 Diss	MW-9 Diss*	NA			X				
MW-10	MW-10	NA	X	X	X	X		X	
MW-2	MW-2	NA	X	X	X	X		X	
MW-2 Diss	MW-2 Diss	NA			X				
MW-5	MW-5	NA	X	X	X	X		X	
MW-7	MW-7	NA	X	X	X	X		X	
MW-8	MW-8	NA	X	X	X	X		X	
MW-9	MW-9	NA	X	X	X	X		X	
MW-10	MW-10	NA	X	X	X	X		X	
MW-10	MW-100*	NA	X	X	X	X		X	
MW-11	MW-11	NA	X	X	X	X		X	
MW-11 Diss	MW-11 Diss	NA	37	37	X	37		37	
MW-16	MW-16	NA	X	X	X	X		X	
MW-19	MW-19	NA	X	X	X	X		X	
MW-20 MW-55	MW-20 MW-55	NA NA	X	X	X	X		X	
IVI VV -JJ		OIL GAS SAM			Λ	Λ			
MW-9	MW-9 (1')	1'							X
MW-9	MW-9 (1)	6'	1	1	1				X
SB-27	SB-27 (1')	1'	1	1	1				X
SB-27	SB-27 (1')*	1'				<u> </u>			X
SB-27	SB-27 (6')	6'	1	1	1				X
SG-27	SG-2 (1')	1'	1	1	1				X
SG-2	SG-2 (6')	6'	1	1	1				X
SG-3	OU-1 SG-3 (1')	1'	1	1	1				X
SG-3	OU-1 SG-3 (4')	4'							X
SG-4	OU-1 SG-4 (1')	1'	1	1	1				X
J-T	00-130-4(1)	1	l	l	l		l	I	Λ

¹⁾ Due to poor recovery and insufficient sample volume, a number of samples could not be submitted for all analyses at monitoring well locations MW-7, 8, 15, 16, 55 and soil boring locations SB-27, 29-32, 37-39, 41, 42, 49, 54 and 56.

^{*} Indicates a duplicate sample.

Table 2 Remedial Action Work Plan West 45th Street Operable Unit 1 - Summary of Groundwater Elevations

Tidal Study - March 2006

Well ID	Highest Groundwater	Lowest Groundwater	Average Groundwater	Range of
	Elevation (feet AMSL)	Elevation (feet AMSL)	Elevation (feet AMSL)	Groundwater
				Elevations (feet)
MW-2	0.57	0.32	0.39	0.25
MW-3	6.88	6.2	6.37	0.68
MW-4	7.48	7.05	7.24	0.43
MW-5	8.59	8.28	8.44	0.31
MW-6	7.37	6.77	7.12	0.6
MW-7	2.21	1.83	1.94	0.38
MW-8	9.33	9.11	9.32	0.22
MW-9	5.41	4.71	4.76	0.7

Groundwater Gauging Event - May 2007

Well ID	Depth to Water (1) (feet)	Top of Casing Elevation (feet AMSL)	Groundwater Elevation (feet AMSL)
MW-2	8.29	9.07	0.78
MW-3	See Note 2	12.03	NA
MW-4	2.71	9.9	7.19
MW-5	1.64	10.68	9.04
MW-6	4.1	10.78	6.68
MW-7	7.61	9.9	2.29
MW-8	8.7	18.12	9.42
MW-9	10.49	16.24	5.75
MW-10	9.23	12.36	3.13
MW-11	6.46	12.76	6.30
MW-16	10.45	7.91	-2.54
MW-19	6.22	14.3	8.08
MW-20	10.8	11.35	0.55
MW-55	9.89	11.35	1.46

Notes:

- (1) Measured from top of PVC well casing on May 22, 2007.
- (2) Well not accessible. Covered by construction trailer.

AMSL = Above Mean Sea Level

NA = Not Available

Elevations are based on the North American Vertical Datum of 1988 (NAVD88).

Consolidated Edi	son			Sample ID:	MW-7(9-11)	MW- 8(9-11)	MW- 8(31-33)	MW- 9(21-23)	MW- 9(25-27)	MW-11(3.5-4.0')
W 45th Street				Lab Sample Id:	X1835-02	X1835-09	X1835-10	X1508-14	X1508-15	010700779-1
Validated Soil Ar	nalytical Data	6 NYCRR Part	6 NYCRR Part	Depth:	9-11'	9-11'	31-33'	21-23'	25-27'	3.5-4.0'
Detected Compor	und Summary	375 Unrestricted	375 Restricted	Source:	Chemtech	Chemtech	Chemtech	Chemtech	Chemtech	EMSL Analytical
•	•	Use Soil	Soil Cleanup	SDG:	X1835	X1835	X1835	X1508	X1508	10700779
		Cleanup	Objectives	Matrix:	SOIL	SOIL	SOIL	SOIL	SOIL	Soil
		Objectives	Commercial Use	Sampled:	3/4/2006	3/7/2006	3/7/2006	2/10/2006	2/10/2006	2/19/2007
		12/14/2006	12/14/2006	Validated:	5/15/2006	5/15/2006	5/15/2006	6/14/2006	6/14/2006	6/6/2007
CAS NO.	COMPOUND			UNITS:	1					
	VOLATILES									
67-64-1	Acetone	0.05	500	mg/Kg	44 J	4.4 J	3.8 J	ND	ND	0.64 J
71-43-2	Benzene	0.06	44	mg/Kg	1.4 J	ND	0.18 J	2.6 J	0.019 J	ND
75-27-4	Bromodichloromethane			mg/Kg	ND	ND	ND	ND	ND	ND
78-93-3	2-Butanone	0.12	500	mg/Kg	16 J	1.6 J	1.5 J	ND	ND	ND
75-65-0	tert-Butyl Alcohol			mg/Kg	NA	NA	NA	NA	NA	R
104-51-8	n-Butylbenzene	12	500	mg/Kg	NA	NA	NA	NA	NA	ND
135-98-8	sec-Butylbenzene	11	500	mg/Kg	NA	NA	NA	NA	NA	ND
98-06-6	tert-Butylbenzene	5.9	500	mg/Kg	NA	NA	NA	NA	NA	ND
75-15-0	Carbon Disulfide			mg/Kg	ND	ND	ND	ND	ND	ND
110-82-7	Cyclohexane			mg/Kg	ND	ND	ND	ND	ND	NA
124-48-1	Dibromochloromethane			mg/Kg	ND	ND	ND	ND	ND	ND
75-35-4	1,1-Dichloroethene	0.33	500	mg/Kg	ND	ND	ND	ND	ND	ND
107-06-2	1,2-Dichloroethane	0.02	30	mg/Kg	ND	ND	ND	ND	ND	ND
10061-01-5	cis-1,3-Dichloropropene			mg/Kg	ND	ND	ND	ND	ND	ND
100-41-4	Ethyl Benzene	1	390	mg/Kg	88	0.083 J	0.95	43	0.013 J	ND
591-78-6	2-Hexanone			mg/Kg	ND	ND	ND	ND	ND	ND
98-82-8	Isopropylbenzene			mg/Kg	17	ND	ND	ND	ND	ND
108-10-1	4-Methyl-2-Pentanone			mg/Kg	ND	ND	ND	ND	ND	ND
1634-04-4	Methyl tert-butyl Ether	0.93	500	mg/Kg	ND	ND	ND	ND	ND	ND
108-87-2	Methylcyclohexane			mg/Kg	ND	ND	0.19 J	ND	ND	NA
75-09-2	Methylene Chloride	0.05	500	mg/Kg	ND	ND	ND	ND	ND	R
91-20-3	Naphthalene	12	500	mg/Kg	NA	NA	NA	NA	NA	ND
100-42-5	Styrene			mg/Kg	ND	ND	ND	ND	ND	ND
79-00-5	1,1,2-Trichloroethane			mg/Kg	ND	ND	ND	ND	ND	ND
79-34-5	1,1,2,2-Tetrachloroethane			mg/Kg	ND	ND	ND	ND	ND	ND
127-18-4	Tetrachloroethene	1.3	150	mg/Kg	ND	0.25 J	0.23 J	ND	ND	ND
108-88-3	Toluene	0.7	500	mg/Kg	9.5	ND	0.28 J	6.8	ND	ND
95-63-6	1,2,4-Trimethylbenzene	3.6	190	mg/Kg	NA	NA	NA	NA	NA	ND
108-67-8	1,3,5-Trimethylbenzene	8.4	190	mg/Kg	NA	NA	NA	NA	NA	ND
136777-61-2	m/p-Xylenes	0.26	500	mg/Kg	47	0.18 J	0.91 J	30	0.0098 J	ND
1330-20-7	o-Xylene	0.26	300	mg/Kg	51	0.12 J	0.41 J	17	0.0071 J	ND
	Total VOCs				273.9	6.633	8.45	99.4	0.0489	0.64

- (1) NYSDEC 6 NYCRR Part 375 Environmental Remediation Programs (December 2006)
- (2) -- indicates no cleanup objective or background level is available.
- (3) NA indicates compound was not analyzed for.
- (4) ND indicates compound was not detected.
- (5) J indicates an estimated concentration.
- (6) R indicates a rejected value.
- (7) Shaded values exceed 6 NYCRR Part 375 Unrestricted Soil Cleanup Objectives.
- (8) Bold and boxed values exceed 6 NYCRR Part 375 Restricted Soil Cleanup Objectives for Commercial Use.

Consolidated Edi	ison			Sample ID:	MW-7(9-11)	MW- 8(9-11)	MW- 8(31-33)	MW- 9(21-23)	MW- 9(25-27)	MW-11(3.5-4.0')
W 45th Street				Lab Sample Id:	X1835-02	X1835-09	X1835-10	X1508-14	X1508-15	010700779-1
Validated Soil A	nalytical Data	6 NYCRR Part	6 NYCRR Part	Depth:	9-11'	9-11'	31-33'	21-23'	25-27'	3.5-4.0'
Detected Compo	und Summary	375 Unrestricted	375 Restricted	Source:	Chemtech	Chemtech	Chemtech	Chemtech	Chemtech	EMSL Analytical
1	•	Use Soil	Soil Cleanup	SDG:	X1835	X1835	X1835	X1508	X1508	10700779
		Cleanup	Objectives	Matrix:	SOIL	SOIL	SOIL	SOIL	SOIL	Soil
		Objectives	Commercial Use	Sampled:	3/4/2006	3/7/2006	3/7/2006	2/10/2006	2/10/2006	2/19/2007
		12/14/2006	12/14/2006	Validated:	5/15/2006	5/15/2006	5/15/2006	6/14/2006	6/14/2006	6/6/2007
CAS NO.	COMPOUND			UNITS:	1					
	SEMIVOLATILES									
98-86-2	Acetophenone			mg/Kg	NA	ND	NA	ND	ND	NA
92-52-4	1,1-Biphenyl			mg/Kg	NA	0.7 J	NA	35	ND	NA
117-81-7	Bis(2-ethylhexyl)phthalate			mg/Kg	NA	ND	NA	ND	ND	0.022
86-74-8	Carbazole			mg/Kg	NA	ND	NA	ND	ND	ND
132-64-9	Dibenzofuran	7	350	mg/Kg	NA	ND	NA	5.4	ND	ND
105-67-9	2,4-Dimethylphenol			mg/Kg	NA	ND	NA	ND	ND	ND
84-74-2	Di-n-butylphthalate			mg/Kg	NA	ND	NA	ND	ND	ND
117-84-0	Di-n-octyl phthalate			mg/Kg	NA	ND	NA	ND	ND	0.016
106-44-5	3+4-Methylphenols	0.33	500	mg/Kg	NA	ND	NA	ND	ND	NA
86-30-6	N-Nitrosodiphenylamine			mg/Kg	NA	ND	NA	ND	ND	ND
108-95-2	Phenol	0.33	500	mg/Kg	NA	ND	NA	ND	ND	ND
	PAHs									
83-32-9	Acenaphthene	20	500	mg/Kg	NA	0.41 J	NA	110 J	0.12 J	ND
208-96-8	Acenaphthylene	100	500	mg/Kg	NA	ND	NA	15	ND	0.077
120-12-7	Anthracene	100	500	mg/Kg	NA	ND	NA	58	0.15 J	0.025
120-12-7	Benzo(a)anthracene	1	5.6	mg/Kg	NA	ND	NA	33 J	0.12 J	0.11
50-32-8	Benzo(a)pyrene	1	1	mg/Kg	NA	ND	NA	22 J	0.077 J	0.15
205-99-2	Benzo(b)fluoranthene	1	5.6	mg/Kg	NA	ND	NA	15	0.049 J	0.13
191-24-2	Benzo(g,h,i)perylene	100	500	mg/Kg	NA	ND	NA	3.7	ND	0.15
207-08-9	Benzo(k)fluoranthene	0.8	56	mg/Kg	NA	ND	NA	6.2	ND	0.1
218-01-9	Chrysene	1	56	mg/Kg	NA	ND	NA	31	0.12 J	0.13
53-70-3	Dibenz(a,h)anthracene	0.33	0.56	mg/Kg	NA	ND	NA	0.57 J	ND	0.032
206-44-0	Fluoranthene	100	500	mg/Kg	NA	ND	NA	66	0.17 J	0.16
86-73-7	Fluorene	30	500	mg/Kg	NA	0.53 J	NA	72	0.14 J	ND
193-39-5	Indeno(1,2,3-cd)pyrene	0.5	5.6	mg/Kg	NA	ND	NA	4.4	ND	0.11
91-57-6	2-Methylnaphthalene			mg/Kg	NA	6.6	NA	320	ND	ND
91-20-3	Naphthalene	12	500	mg/Kg	NA	2.1	NA	770	ND	0.031
85-01-8	Phenanthrene	100	500	mg/Kg	NA	1.4 J	NA	170	0.63	0.073
129-00-0	Pyrene	100	500	mg/Kg	NA	ND	NA	69 J	0.32 J	0.15
	Total PAHs			mg/Kg		11.04		1765.87	1.896	1.428
	Total SVOCs			mg/Kg		11.74		1806.27	1.896	1.466

- (1) NYSDEC 6 NYCRR Part 375 Environmental Remediation Programs (December 2006)
- (2) -- indicates no cleanup objective or background level is available.
- (3) NA indicates compound was not analyzed for.
- (4) ND indicates compound was not detected.
- (5) J indicates an estimated concentration.
- (6) R indicates a rejected value.
- (7) Shaded values exceed 6 NYCRR Part 375 Unrestricted Soil Cleanup Objectives.
- (8) Bold and boxed values exceed 6 NYCRR Part 375 Restricted Soil Cleanup Objectives for Commercial Use.

Table 3
Remedial Action Work Plan
West 45th Street Operable Unit 1 - Validated Subsurface Soil Analytical Data
Detected Compound Summary

Consolidated Ed	dison			Sample ID:	MW-7(9-11)	MW- 8(9-11)	MW- 8(31-33)	MW- 9(21-23)	MW- 9(25-27)	MW-11(3.5-4.0')
W 45th Street				Lab Sample Id:	X1835-02	X1835-09	X1835-10	X1508-14	X1508-15	010700779-1
Validated Soil A	Analytical Data	6 NYCRR Part	6 NYCRR Part	Depth:	9-11'	9-11'	31-33'	21-23'	25-27'	3.5-4.0'
Detected Comp	ound Summary	375 Unrestricted	375 Restricted	Source:	Chemtech	Chemtech	Chemtech	Chemtech	Chemtech	EMSL Analytical
	•	Use Soil	Soil Cleanup	SDG:	X1835	X1835	X1835	X1508	X1508	10700779
		Cleanup	Objectives	Matrix:	SOIL	SOIL	SOIL	SOIL	SOIL	Soil
		Objectives	Commercial Use	Sampled:	3/4/2006	3/7/2006	3/7/2006	2/10/2006	2/10/2006	2/19/2007
		12/14/2006	12/14/2006	Validated:	5/15/2006	5/15/2006	5/15/2006	6/14/2006	6/14/2006	6/6/2007
CAS NO.	COMPOUND			UNITS:	1					
	INORGANICS									
7429-90-5	Aluminum			mg/Kg	NA	4570	NA	3060 J	4770 J	4600 J
7440-36-0	Antimony			mg/Kg	NA	ND	NA	ND	ND	ND
7440-38-2	Arsenic	13	16	mg/Kg	NA	6.29	NA	0.987 J	0.78 J	3
7440-39-3	Barium	350	400	mg/Kg	NA	265 J	NA	56.8	85.1 J	47
7440-41-7	Beryllium	7.2	590	mg/Kg	NA	0.3 J	NA	0.263 J	0.325 J	ND
7440-43-9	Cadmium	2.5	9.3	mg/Kg	NA	0.231 J	NA	ND	ND	ND
7440-70-2	Calcium			mg/Kg	NA	7710	NA	1470 J	3280 J	2600 J
7440-47-3	Chromium			mg/Kg	NA	11.2	NA	10.6	14.2 J	8.7 J
7440-48-4	Cobalt			mg/Kg	NA	6.19	NA	4.46 J	5.73 J	4.3
7440-50-8	Copper	50	270	mg/Kg	NA	49.6	NA	13.7	15.5 J	41
7439-89-6	Iron			mg/Kg	NA	10400	NA	7040 J	9850 J	14000 J
7439-92-1	Lead	63	1,000	mg/Kg	NA	113	NA	3.58	4.42 J	75 J
7439-95-4	Magnesium			mg/Kg	NA	3200	NA	1330 J	3280 J	1500 J
7439-96-5	Manganese	1,600	10,000	mg/Kg	NA	95.7	NA	723 J	720 J	110 J
7439-97-6	Mercury	0.18	2.8	mg/Kg	NA	0.095	NA	0.012	ND	0.15
7440-02-0	Nickel	30	310	mg/Kg	NA	14.6	NA	8.14	10.1 J	9.5
7440-09-7	Potassium			mg/Kg	NA	2200	NA	767 J	2270 Ј	740
7782-49-2	Selenium	3.9	1,500	mg/Kg	NA	ND	NA	0.454 J	0.692 J	ND
7440-22-4	Silver	2	1,500	mg/Kg	NA	R	NA	0.89 J	1.11 J	ND
7440-23-5	Sodium			mg/Kg	NA	676	NA	183 J	137 J	ND
7440-28-0	Thallium			mg/Kg	NA	ND	NA	ND	1.56	ND
7440-62-2	Vanadium			mg/Kg	NA	27.2 J	NA	13.3 J	21.1 J	12 J
7440-66-6	Zinc	109	10,000	mg/Kg	NA	181	NA	16.9 J	24.7 J	77
57-12-5	Cyanide	27	27	mg/Kg	NA	1.29	NA	ND	ND	ND

- (1) NYSDEC 6 NYCRR Part 375 Environmental Remediation Programs (December 2006)
- (2) -- indicates no cleanup objective or background level is available.
- (3) NA indicates compound was not analyzed for.
- (4) ND indicates compound was not detected.
- (5) J indicates an estimated concentration.
- (6) R indicates a rejected value.
- (7) Shaded values exceed 6 NYCRR Part 375 Unrestricted Soil Cleanup Objectives.
- (8) Bold and boxed values exceed 6 NYCRR Part 375 Restricted Soil Cleanup Objectives for Commercial Use.

Consolidated Ed	ison			Sample ID:	MW-11(8-10')	MW-11(18-20')	MW-12(8-10')	MW-14(7-9')	MW-15(7-9)	MW-16(15-17)
W 45th Street				Lab Sample Id:	010701015-3	010701015-4	010701015-2	010700957-2	Y2489-02	Y2518-04
Validated Soil A	nalytical Data	6 NYCRR Part	6 NYCRR Part	Depth:	8-10'	18-20'	8-10'	7-9'	7-9'	15-17'
Detected Compo	-	375 Unrestricted	375 Restricted	Source:	EMSL Analytical	EMSL Analytical	EMSL Analytical	EMSL Analytical	Chemtech	Chemtech
Detected compo	Summary	Use Soil	Soil Cleanup	SDG:	10701015	10701015	10701015	10700957	Y2489	Y2518
		Cleanup	Objectives	Matrix:	Soil	Soil	Soil	Soil	SOIL	SOIL
		Objectives	3		3/2/2007	3/2/2007	3/2/2007	2/28/2007	4/26/2007	4/27/2007
		12/14/2006	12/14/2006	Validated:	6/20/2007	6/20/2007	6/20/2007	6/19/2007	6/20/2007	6/21/2007
CAS NO.	COMPOUND			UNITS:		0, 20, 200	0, = 0, = 0 0		0, = 0, = 0 0	
	VOLATILES									
67-64-1	Acetone	0.05	500	mg/Kg	ND	0.0029 J	ND	ND	0.034 J	0.076 J
71-43-2	Benzene	0.06	44	mg/Kg	0.003	ND	ND	ND	ND	ND
75-27-4	Bromodichloromethane			mg/Kg	ND	ND	ND	ND	ND	ND
78-93-3	2-Butanone	0.12	500	mg/Kg	ND	ND	ND	ND	ND	ND
75-65-0	tert-Butyl Alcohol			mg/Kg	R	R	R	R	NA	NA
104-51-8	n-Butylbenzene	12	500	mg/Kg	ND	ND	ND	ND	NA	NA
135-98-8	sec-Butylbenzene	11	500	mg/Kg	ND	ND	ND	ND	NA	NA
98-06-6	tert-Butylbenzene	5.9	500	mg/Kg	0.0012	ND	ND	ND	NA	NA
75-15-0	Carbon Disulfide			mg/Kg	ND	ND	ND	ND	ND	0.0069 J
110-82-7	Cyclohexane			mg/Kg	NA	NA	NA	NA	ND	ND
124-48-1	Dibromochloromethane			mg/Kg	ND	ND	ND	ND	ND	ND
75-35-4	1,1-Dichloroethene	0.33	500	mg/Kg	ND	ND	ND	ND	ND	ND
107-06-2	1,2-Dichloroethane	0.02	30	mg/Kg	ND	ND	ND	ND	ND	ND
10061-01-5	cis-1,3-Dichloropropene			mg/Kg	ND	ND	ND	ND	ND	ND
100-41-4	Ethyl Benzene	1	390	mg/Kg	ND	ND	ND	ND	ND	0.021 J
591-78-6	2-Hexanone			mg/Kg	ND	ND	ND	ND	ND	ND
98-82-8	Isopropylbenzene			mg/Kg	0.0014	ND	ND	ND	ND	0.0094 J
108-10-1	4-Methyl-2-Pentanone			mg/Kg	ND	ND	ND	ND	ND	ND
1634-04-4	Methyl tert-butyl Ether	0.93	500	mg/Kg	ND	ND	ND	ND	ND	ND
108-87-2	Methylcyclohexane			mg/Kg	NA	NA	NA	NA	ND	ND
75-09-2	Methylene Chloride	0.05	500	mg/Kg	0.0018 J	0.0013 J	0.0074 J	ND	ND	ND
91-20-3	Naphthalene	12	500	mg/Kg	0.028 J	0.0024	ND	ND	NA	NA
100-42-5	Styrene			mg/Kg	ND	ND	ND	ND	ND	ND
79-00-5	1,1,2-Trichloroethane			mg/Kg	ND	ND	ND	ND	ND	ND
79-34-5	1,1,2,2-Tetrachloroethane			mg/Kg	ND	ND	ND	ND	ND	ND
127-18-4	Tetrachloroethene	1.3	150	mg/Kg	ND	ND	ND	ND	ND	ND
108-88-3	Toluene	0.7	500	mg/Kg	ND	ND	ND	ND	ND	ND
95-63-6	1,2,4-Trimethylbenzene	3.6	190	mg/Kg	0.0015 J	ND	ND	ND	NA	NA
108-67-8	1,3,5-Trimethylbenzene	8.4	190	mg/Kg	ND	ND	ND	ND	NA	NA
136777-61-2	m/p-Xylenes	0.26	500	mg/Kg	ND	ND	ND	ND	ND	0.0078 J
1330-20-7	o-Xylene	0.26	300	mg/Kg	ND	ND	ND	ND	ND	0.012 J
	Total VOCs				0.0369	0.0066	0.0074	ND	0.034	0.1331

- (1) NYSDEC 6 NYCRR Part 375 Environmental Remediation Programs (December 2006)
- (2) -- indicates no cleanup objective or background level is available.
- (3) NA indicates compound was not analyzed for.
- (4) ND indicates compound was not detected.
- (5) J indicates an estimated concentration.
- (6) R indicates a rejected value.
- (7) Shaded values exceed 6 NYCRR Part 375 Unrestricted Soil Cleanup Objectives.
- (8) Bold and boxed values exceed 6 NYCRR Part 375 Restricted Soil Cleanup Objectives for Commercial Use.

Consolidated Ed	lison			Sample ID:	MW-11(8-10')	MW-11(18-20')	MW-12(8-10')	MW-14(7-9')	MW-15(7-9)	MW-16(15-17)
W 45th Street				Lab Sample Id:	010701015-3	010701015-4	010701015-2	010700957-2	Y2489-02	Y2518-04
Validated Soil A	Analytical Data	6 NYCRR Part	6 NYCRR Part	Depth:	8-10'	18-20'	8-10'	7-9'	7-9'	15-17'
Detected Compo	ound Summary	375 Unrestricted	375 Restricted	Source:	EMSL Analytical	EMSL Analytical	EMSL Analytical	EMSL Analytical	Chemtech	Chemtech
1	•	Use Soil	Soil Cleanup	SDG:	10701015	10701015	10701015	10700957	Y2489	Y2518
		Cleanup	Objectives	Matrix:	Soil	Soil	Soil	Soil	SOIL	SOIL
		Objectives	Commercial Use	Sampled:	3/2/2007	3/2/2007	3/2/2007	2/28/2007	4/26/2007	4/27/2007
		12/14/2006	12/14/2006	Validated:	6/20/2007	6/20/2007	6/20/2007	6/19/2007	6/20/2007	6/21/2007
CAS NO.	COMPOUND			UNITS:	1					
	SEMIVOLATILES									
98-86-2	Acetophenone			mg/Kg	NA	NA	NA	NA	NA	ND
92-52-4	1,1-Biphenyl			mg/Kg	NA	NA	NA	NA	NA	ND
117-81-7	Bis(2-ethylhexyl)phthalate			mg/Kg	0.25 J	0.062	0.24	ND	NA	ND
86-74-8	Carbazole			mg/Kg	0.084	ND	ND	ND	NA	ND
132-64-9	Dibenzofuran	7	350	mg/Kg	ND	ND	ND	ND	NA	ND
105-67-9	2,4-Dimethylphenol			mg/Kg	ND	ND	ND	ND	NA	ND
84-74-2	Di-n-butylphthalate			mg/Kg	0.11	0.12	0.089	0.15	NA	ND
117-84-0	Di-n-octyl phthalate			mg/Kg	ND	ND	ND	ND	NA	ND
106-44-5	3+4-Methylphenols	0.33	500	mg/Kg	NA	NA	NA	NA	NA	ND
86-30-6	N-Nitrosodiphenylamine			mg/Kg	ND	ND	ND	ND	NA	ND
108-95-2	Phenol	0.33	500	mg/Kg	ND	ND	ND	ND	NA	ND
	PAHs									
83-32-9	Acenaphthene	20	500	mg/Kg	ND	ND	ND	ND	NA	ND
208-96-8	Acenaphthylene	100	500	mg/Kg	ND	ND	ND	ND	NA	ND
120-12-7	Anthracene	100	500	mg/Kg	0.25	ND	ND	0.013	NA	ND
120-12-7	Benzo(a)anthracene	1	5.6	mg/Kg	0.14 J	ND	ND	0.046	NA	0.14 J
50-32-8	Benzo(a)pyrene	1	1	mg/Kg	0.13	ND	ND	0.031	NA	0.18 J
205-99-2	Benzo(b)fluoranthene	1	5.6	mg/Kg	0.12	ND	ND	0.021	NA	0.17 J
191-24-2	Benzo(g,h,i)perylene	100	500	mg/Kg	0.029	ND	ND	0.027	NA	0.11 J
207-08-9	Benzo(k)fluoranthene	0.8	56	mg/Kg	0.11	ND	ND	0.029	NA	ND
218-01-9	Chrysene	1	56	mg/Kg	0.19 J	ND	ND	0.049	NA	0.15 J
53-70-3	Dibenz(a,h)anthracene	0.33	0.56	mg/Kg	ND	ND	ND	ND	NA	ND
206-44-0	Fluoranthene	100	500	mg/Kg	0.32	ND	ND	0.081	NA	0.26 J
86-73-7	Fluorene	30	500	mg/Kg	ND	ND	ND	ND	NA	ND
193-39-5	Indeno(1,2,3-cd)pyrene	0.5	5.6	mg/Kg	0.026	ND	ND	0.021	NA	0.089 J
91-57-6	2-Methylnaphthalene			mg/Kg	4.9	ND	ND	ND	NA	ND
91-20-3	Naphthalene	12	500	mg/Kg	1	ND	ND	ND	NA	ND
85-01-8	Phenanthrene	100	500	mg/Kg	1.5	ND	ND	0.056	NA	0.2 J
129-00-0	Pyrene	100	500	mg/Kg	0.31 J	ND	ND	0.088	NA	0.35 J
	Total PAHs			mg/Kg	9.025	ND	ND	0.462		1.649
	Total SVOCs			mg/Kg	9.469	0.182	0.329	0.612		1.649

- (1) NYSDEC 6 NYCRR Part 375 Environmental Remediation Programs (December 2006)
- (2) -- indicates no cleanup objective or background level is available.
- (3) NA indicates compound was not analyzed for.
- (4) ND indicates compound was not detected.
- (5) J indicates an estimated concentration.
- (6) R indicates a rejected value.
- (7) Shaded values exceed 6 NYCRR Part 375 Unrestricted Soil Cleanup Objectives.
- (8) Bold and boxed values exceed 6 NYCRR Part 375 Restricted Soil Cleanup Objectives for Commercial Use.

Table 3
Remedial Action Work Plan
West 45th Street Operable Unit 1 - Validated Subsurface Soil Analytical Data
Detected Compound Summary

Consolidated Ed	ison			Sample ID:	MW-11(8-10')	MW-11(18-20')	MW-12(8-10')	MW-14(7-9')	MW-15(7-9)	MW-16(15-17)
W 45th Street				Lab Sample Id:	010701015-3	010701015-4	010701015-2	010700957-2	Y2489-02	Y2518-04
Validated Soil A	nalytical Data	6 NYCRR Part	6 NYCRR Part	Depth:	8-10'	18-20'	8-10'	7-9'	7-9'	15-17'
Detected Compo	ound Summary	375 Unrestricted	375 Restricted	Source:	EMSL Analytical	EMSL Analytical	EMSL Analytical	EMSL Analytical	Chemtech	Chemtech
	•	Use Soil	Soil Cleanup	SDG:	10701015	10701015	10701015	10700957	Y2489	Y2518
		Cleanup	Objectives	Matrix:	Soil	Soil	Soil	Soil	SOIL	SOIL
		Objectives	Commercial Use	Sampled:	3/2/2007	3/2/2007	3/2/2007	2/28/2007	4/26/2007	4/27/2007
		12/14/2006	12/14/2006	Validated:	6/20/2007	6/20/2007	6/20/2007	6/19/2007	6/20/2007	6/21/2007
CAS NO.	COMPOUND			UNITS:						
	INORGANICS									
7429-90-5	Aluminum			mg/Kg	3600 J	2900 J	8500 J	6200 J	NA	10100
7440-36-0	Antimony			mg/Kg	ND	ND	ND	ND	NA	26.2 J
7440-38-2	Arsenic	13	16	mg/Kg	1.6 J	1 J	2 J	2.2 J	NA	5.51
7440-39-3	Barium	350	400	mg/Kg	28	26	41	95 J	NA	85 J
7440-41-7	Beryllium	7.2	590	mg/Kg	ND	ND	ND	ND	NA	0.45 J
7440-43-9	Cadmium	2.5	9.3	mg/Kg	ND	ND	ND	ND	NA	1.28
7440-70-2	Calcium			mg/Kg	1700 J	950 J	1000 J	1300 J	NA	60700 J
7440-47-3	Chromium			mg/Kg	6.2	10	14	13 J	NA	21.9 J
7440-48-4	Cobalt			mg/Kg	2.6 J	3 J	5 J	4.6 J	NA	7.38 J
7440-50-8	Copper	50	270	mg/Kg	6.7 J	6.4 J	12 J	16 J	NA	18.4
7439-89-6	Iron			mg/Kg	5700 J	6100 J	13000 J	19000 J	NA	11900 J
7439-92-1	Lead	63	1,000	mg/Kg	15 J	2.4 J	5.8 J	8.8 J	NA	123 J
7439-95-4	Magnesium			mg/Kg	1000	1100	2500	2500 J	NA	14300
7439-96-5	Manganese	1,600	10,000	mg/Kg	61 J	53 J	120 J	R	NA	465 J
7439-97-6	Mercury	0.18	2.8	mg/Kg	0.042	ND	ND	0.034 J	NA	0.3 J
7440-02-0	Nickel	30	310	mg/Kg	4.4 J	6.3 J	10 J	11 J	NA	16.1
7440-09-7	Potassium			mg/Kg	290 J	520 J	890 J	730 J	NA	3300 J
7782-49-2	Selenium	3.9	1,500	mg/Kg	ND	ND	ND	ND	NA	ND
7440-22-4	Silver	2	1,500	mg/Kg	ND	ND	ND	2 J	NA	0.404 J
7440-23-5	Sodium			mg/Kg	ND	ND	330 J	ND	NA	1310
7440-28-0	Thallium			mg/Kg	ND	ND	ND	ND	NA	ND
7440-62-2	Vanadium			mg/Kg	7.6 J	13 J	20 J	13 J	NA	29.9
7440-66-6	Zinc	109	10,000	mg/Kg	18 J	11 J	30 J	25 J	NA	112 J
57-12-5	Cyanide	27	27	mg/Kg	ND	ND	ND	ND	NA	ND

- (1) NYSDEC 6 NYCRR Part 375 Environmental Remediation Programs (December 2006)
- (2) -- indicates no cleanup objective or background level is available.
- (3) NA indicates compound was not analyzed for.
- (4) ND indicates compound was not detected.
- (5) J indicates an estimated concentration.
- (6) R indicates a rejected value.
- (7) Shaded values exceed 6 NYCRR Part 375 Unrestricted Soil Cleanup Objectives.
- (8) Bold and boxed values exceed 6 NYCRR Part 375 Restricted Soil Cleanup Objectives for Commercial Use.

Table 3
Remedial Action Work Plan
West 45th Street Operable Unit 1 - Validated Subsurface Soil Analytical Data
Detected Compound Summary

1								Dup of MW-18(5-7)		
Consolidated Edi	ison			Sample ID:	MW-16(17-19)	MW-17(5-7')	MW-18(5-7)	MW-18(500-700)	MW-19(9-11)	MW-19(13-15)
W 45th Street				Lab Sample Id:	Y2518-05	010700970-1	Y2633-05	Y2633-06	Y2633-01	Y2633-04
Validated Soil A	nalytical Data	6 NYCRR Part		Depth:	17-19'	5-7'	5-7'	5-7'	9-11'	13-15'
Detected Compo	ound Summary	375 Unrestricted	375 Restricted	Source:	Chemtech	EMSL Analytical	Chemtech	Chemtech	Chemtech	Chemtech
		Use Soil	Soil Cleanup	SDG:	Y2518	10700970	Y2633	Y2633	Y2633	Y2633
		Cleanup	Objectives	Matrix:	SOIL	Soil	SOIL	SOIL	SOIL	SOIL
		Objectives	Commercial Use	Sampled:	4/27/2007	3/1/2007	5/7/2007	5/7/2007	5/7/2007	5/7/2007
		12/14/2006	12/14/2006	Validated:	6/21/2007	6/19/2007	6/24/2007	6/24/2007	6/24/2007	6/24/2007
CAS NO.	COMPOUND			UNITS:						
	VOLATILES									
67-64-1	Acetone	0.05	500	mg/Kg	0.065 J	ND	ND	ND	ND	ND
71-43-2	Benzene	0.06	44	mg/Kg	0.0074 J	ND	ND	ND	12	2 J
75-27-4	Bromodichloromethane			mg/Kg	ND	ND	ND	ND	ND	ND
78-93-3	2-Butanone	0.12	500	mg/Kg	ND	ND	ND	ND	ND	ND
75-65-0	tert-Butyl Alcohol			mg/Kg	NA	R	NA	NA	NA	NA
104-51-8	n-Butylbenzene	12	500	mg/Kg	NA	0.0044	NA	NA	NA	NA
135-98-8	sec-Butylbenzene	11	500	mg/Kg	NA	0.0017	NA	NA	NA	NA
98-06-6	tert-Butylbenzene	5.9	500	mg/Kg	NA	ND	NA	NA	NA	NA
75-15-0	Carbon Disulfide			mg/Kg	ND	ND	ND	ND	ND	ND
110-82-7	Cyclohexane			mg/Kg	0.011 J	NA	ND	ND	ND	ND
124-48-1	Dibromochloromethane			mg/Kg	ND	ND	ND	ND	ND	ND
75-35-4	1,1-Dichloroethene	0.33	500	mg/Kg	ND	ND	ND	ND	ND	ND
107-06-2	1,2-Dichloroethane	0.02	30	mg/Kg	ND	ND	ND	ND	ND	ND
10061-01-5	cis-1,3-Dichloropropene			mg/Kg	ND	ND	ND	ND	ND	ND
100-41-4	Ethyl Benzene	1	390	mg/Kg	0.019 J	ND	ND	ND	46	3.7 J
591-78-6	2-Hexanone			mg/Kg	ND	ND	ND	ND	ND	ND
98-82-8	Isopropylbenzene			mg/Kg	ND	0.0012	ND	ND	1.8	0.2
108-10-1	4-Methyl-2-Pentanone			mg/Kg	ND	ND	ND	ND	ND	ND
1634-04-4	Methyl tert-butyl Ether	0.93	500	mg/Kg	ND	ND	ND	ND	ND	ND
108-87-2	Methylcyclohexane			mg/Kg	0.063	NA	ND	ND	ND	ND
75-09-2	Methylene Chloride	0.05	500	mg/Kg	ND	0.016 J	ND	ND	ND	ND
91-20-3	Naphthalene	12	500	mg/Kg	NA	0.0067	NA	NA	NA	NA
100-42-5	Styrene			mg/Kg	ND	ND	ND	ND	0.25 J	0.094
79-00-5	1,1,2-Trichloroethane			mg/Kg	ND	ND	ND	ND	ND	ND
79-34-5	1,1,2,2-Tetrachloroethane			mg/Kg	ND	ND	ND	ND	ND	ND
127-18-4	Tetrachloroethene	1.3	150	mg/Kg	ND	ND	ND	ND	ND	ND
108-88-3	Toluene	0.7	500	mg/Kg	ND	ND	ND	ND	2.1	2.1 J
95-63-6	1,2,4-Trimethylbenzene	3.6	190	mg/Kg	NA	0.015	NA	NA	NA	NA
108-67-8	1,3,5-Trimethylbenzene	8.4	190	mg/Kg	NA	0.0054	NA	NA	NA	NA
136777-61-2	m/p-Xylenes	0.26	500	mg/Kg	0.0073 J	ND	ND	ND	51	4.6 J
1330-20-7	o-Xylene	0.26	500	mg/Kg	0.0088 J	ND	ND	ND	22	2 J
	Total VOCs				0.1815	0.0504	ND	ND	135.15	14.694

- (1) NYSDEC 6 NYCRR Part 375 Environmental Remediation Programs (December 2006)
- (2) -- indicates no cleanup objective or background level is available.
- (3) NA indicates compound was not analyzed for.
- (4) ND indicates compound was not detected.
- (5) J indicates an estimated concentration.
- (6) R indicates a rejected value.
- (7) Shaded values exceed 6 NYCRR Part 375 Unrestricted Soil Cleanup Objectives.
- (8) Bold and boxed values exceed 6 NYCRR Part 375 Restricted Soil Cleanup Objectives for Commercial Use.

Table 3
Remedial Action Work Plan
West 45th Street Operable Unit 1 - Validated Subsurface Soil Analytical Data
Detected Compound Summary

								Dup of MW-18(5-7)		
Consolidated E	Edison			Sample ID:	MW-16(17-19)	MW-17(5-7')	MW-18(5-7)	MW-18(500-700)	MW-19(9-11)	MW-19(13-15)
W 45th Street				Lab Sample Id:	Y2518-05	010700970-1	Y2633-05	Y2633-06	Y2633-01	Y2633-04
Validated Soil	Analytical Data	6 NYCRR Part	6 NYCRR Part	Depth:	17-19'	5-7'	5-7'	5-7'	9-11'	13-15'
Detected Com	pound Summary	375 Unrestricted	375 Restricted	Source:	Chemtech	EMSL Analytical	Chemtech	Chemtech	Chemtech	Chemtech
		Use Soil	Soil Cleanup	SDG:	Y2518	10700970	Y2633	Y2633	Y2633	Y2633
		Cleanup	Objectives	Matrix:	SOIL	Soil	SOIL	SOIL	SOIL	SOIL
		Objectives	Commercial Use	Sampled:	4/27/2007	3/1/2007	5/7/2007	5/7/2007	5/7/2007	5/7/2007
		12/14/2006	12/14/2006	Validated:	6/21/2007	6/19/2007	6/24/2007	6/24/2007	6/24/2007	6/24/2007
CAS NO.	COMPOUND			UNITS:						
	SEMIVOLATILES									
98-86-2	Acetophenone			mg/Kg	NA	NA	ND	ND	ND	ND
92-52-4	1,1-Biphenyl			mg/Kg	NA	NA	ND	ND	0.43	0.083 J
117-81-7	Bis(2-ethylhexyl)phthalate			mg/Kg	NA	ND	ND	ND	ND	ND
86-74-8	Carbazole			mg/Kg	NA	ND	ND	ND	0.14 J	ND
132-64-9	Dibenzofuran	7	350	mg/Kg	NA	ND	ND	ND	0.26 J	ND
105-67-9	2,4-Dimethylphenol			mg/Kg	NA	ND	ND	ND	ND	ND
84-74-2	Di-n-butylphthalate			mg/Kg	NA	ND	ND	ND	ND	0.064 J
117-84-0	Di-n-octyl phthalate			mg/Kg	NA	ND	ND	ND	ND	ND
106-44-5	3+4-Methylphenols	0.33	500	mg/Kg	NA	NA	ND	ND	ND	ND
86-30-6	N-Nitrosodiphenylamine			mg/Kg	NA	ND	ND	ND	ND	ND
108-95-2	Phenol	0.33	500	mg/Kg	NA	ND	ND	ND	ND	ND
	PAHs									
83-32-9	Acenaphthene	20	500	mg/Kg	NA	ND	ND	ND	0.76	0.18 J
208-96-8	Acenaphthylene	100	500	mg/Kg	NA	ND	ND	ND	0.66	0.12 J
120-12-7	Anthracene	100	500	mg/Kg	NA	0.029	ND	ND	1.1	0.25 J
120-12-7	Benzo(a)anthracene	1	5.6	mg/Kg	NA	0.014	ND	ND	1.3	0.25 J
50-32-8	Benzo(a)pyrene	1	1	mg/Kg	NA	ND	ND	ND	0.95	0.19 J
205-99-2	Benzo(b)fluoranthene	1	5.6	mg/Kg	NA	ND	ND	ND	0.76	0.16 J
191-24-2	Benzo(g,h,i)perylene	100	500	mg/Kg	NA	ND	ND	ND	0.27 J	ND
207-08-9	Benzo(k)fluoranthene	0.8	56	mg/Kg	NA	ND	ND	ND	0.25 J	ND
218-01-9	Chrysene	1	56	mg/Kg	NA	0.026	ND	ND	1.1	0.24 J
53-70-3	Dibenz(a,h)anthracene	0.33	0.56	mg/Kg	NA	ND	ND	ND	ND	ND
206-44-0	Fluoranthene	100	500	mg/Kg	NA	0.035	ND	0.11 J	2.6	0.59
86-73-7	Fluorene	30	500	mg/Kg	NA	0.064	ND	ND	2.9	0.66
193-39-5	Indeno(1,2,3-cd)pyrene	0.5	5.6	mg/Kg	NA	ND	ND	ND	0.2 J	ND
91-57-6	2-Methylnaphthalene			mg/Kg	NA	0.36	ND	ND	1.7	0.46
91-20-3	Naphthalene	12	500	mg/Kg	NA	0.033	ND	ND	5.6 J	1.4
85-01-8	Phenanthrene	100	500	mg/Kg	NA	0.18	ND	0.21 J	9.6 J	1.7
129-00-0	Pyrene	100	500	mg/Kg	NA	0.051	ND	0.13 J	3.9 J	0.81
	Total PAHs			mg/Kg		0.792	ND	0.45	33.65	7.01
	Total SVOCs			mg/Kg		0.792	ND	0.45	34.48	7.157

- (1) NYSDEC 6 NYCRR Part 375 Environmental Remediation Programs (December 2006)
- (2) -- indicates no cleanup objective or background level is available.
- (3) NA indicates compound was not analyzed for.
- (4) ND indicates compound was not detected.
- (5) J indicates an estimated concentration.
- (6) R indicates a rejected value.
- (7) Shaded values exceed 6 NYCRR Part 375 Unrestricted Soil Cleanup Objectives.
- (8) Bold and boxed values exceed 6 NYCRR Part 375 Restricted Soil Cleanup Objectives for Commercial Use.

Table 3
Remedial Action Work Plan
West 45th Street Operable Unit 1 - Validated Subsurface Soil Analytical Data
Detected Compound Summary

								Dup of MW-18(5-7)		
Consolidated E	dison			Sample ID:	MW-16(17-19)	MW-17(5-7')	MW-18(5-7)	MW-18(500-700)	MW-19(9-11)	MW-19(13-15)
W 45th Street				Lab Sample Id:	Y2518-05	010700970-1	Y2633-05	Y2633-06	Y2633-01	Y2633-04
Validated Soil	Analytical Data	6 NYCRR Part	6 NYCRR Part	Depth:	17-19'	5-7'	5-7'	5-7'	9-11'	13-15'
Detected Comp	ound Summary	375 Unrestricted	375 Restricted	Source:	Chemtech	EMSL Analytical	Chemtech	Chemtech	Chemtech	Chemtech
		Use Soil	Soil Cleanup	SDG:	Y2518	10700970	Y2633	Y2633	Y2633	Y2633
		Cleanup	Objectives	Matrix:	SOIL	Soil	SOIL	SOIL	SOIL	SOIL
		Objectives	Commercial Use	Sampled:	4/27/2007	3/1/2007	5/7/2007	5/7/2007	5/7/2007	5/7/2007
		12/14/2006	12/14/2006	Validated:	6/21/2007	6/19/2007	6/24/2007	6/24/2007	6/24/2007	6/24/2007
CAS NO.	COMPOUND			UNITS:						
	INORGANICS									
7429-90-5	Aluminum			mg/Kg	NA	3200	28900	10400	6690	4000
7440-36-0	Antimony			mg/Kg	NA	ND	15.8 J	ND	ND	ND
7440-38-2	Arsenic	13	16	mg/Kg	NA	ND	ND	0.735 J	1.21	1.24
7440-39-3	Barium	350	400	mg/Kg	NA	28	375 J	130 J	46.5 J	36.4 J
7440-41-7	Beryllium	7.2	590	mg/Kg	NA	ND	0.315 J	0.234 J	0.346	0.372
7440-43-9	Cadmium	2.5	9.3	mg/Kg	NA	ND	0.475 J	ND	ND	ND
7440-70-2	Calcium			mg/Kg	NA	7300 J	4210	2860	4100	4840
7440-47-3	Chromium			mg/Kg	NA	13	75.4 J	26.5 J	13.5 J	10.8 J
7440-48-4	Cobalt			mg/Kg	NA	2.8	30.5 J	10.3 J	5.29	4.23
7440-50-8	Copper	50	270	mg/Kg	NA	7	55.1	27.1	14	9.48
7439-89-6	Iron			mg/Kg	NA	9900 J	49200	21500	12400	8070
7439-92-1	Lead	63	1,000	mg/Kg	NA	7.6	6.63	14.8	14	5.4
7439-95-4	Magnesium			mg/Kg	NA	6800 J	14800 J	4840 J	2780	2330
7439-96-5	Manganese	1,600	10,000	mg/Kg	NA	160 J	298	202	224	604
7439-97-6	Mercury	0.18	2.8	mg/Kg	NA	ND	0.054	0.044	0.016	0.014
7440-02-0	Nickel	30	310	mg/Kg	NA	5.4 J	35	13.2	10.4	9.61
7440-09-7	Potassium			mg/Kg	NA	740 J	13500 J	3790 J	1100	987
7782-49-2	Selenium	3.9	1,500	mg/Kg	NA	ND	ND	0.198 J	ND	ND
7440-22-4	Silver	2	1,500	mg/Kg	NA	ND	ND	ND	ND	ND
7440-23-5	Sodium			mg/Kg	NA	160	1320 J	371 J	394 J	351 J
7440-28-0	Thallium			mg/Kg	NA	ND	ND	ND	ND	ND
7440-62-2	Vanadium			mg/Kg	NA	15 J	166 J	55.8 J	18.9	20.7
7440-66-6	Zinc	109	10,000	mg/Kg	NA	11 J	103	57.1	33.1	ND
57-12-5	Cyanide	27	27	mg/Kg	NA	ND	ND	ND	ND	ND

- (1) NYSDEC 6 NYCRR Part 375 Environmental Remediation Programs (December 2006)
- (2) -- indicates no cleanup objective or background level is available.
- (3) NA indicates compound was not analyzed for.
- (4) ND indicates compound was not detected.
- (5) J indicates an estimated concentration.
- (6) R indicates a rejected value.
- (7) Shaded values exceed 6 NYCRR Part 375 Unrestricted Soil Cleanup Objectives.
- (8) **Bold** and boxed values exceed 6 NYCRR Part 375 Restricted Soil Cleanup Objectives for Commercial Use.

Consolidated Edi	son			Sample ID:	MW-20(15-17)	MW-20(21-23)	MW-20(23-25)	MW-55(7-9)	MW-55(11-15)	SB-26(5-7)
W 45th Street				Lab Sample Id:	Y2633-11	Y2633-12	Y2633-13	Y2518-02	Y2518-03	X1835-03
Validated Soil Ar	nalytical Data	6 NYCRR Part	6 NYCRR Part	Depth:	15-17'	21-23'	23-25'	7-9'	11-15'	5-7'
Detected Compor	und Summary	375 Unrestricted	375 Restricted	Source:	Chemtech	Chemtech	Chemtech	Chemtech	Chemtech	Chemtech
		Use Soil	Soil Cleanup	SDG:	Y2633	Y2633	Y2633	Y2518	Y2518	X1835
		Cleanup	Objectives	Matrix:	SOIL	SOIL	SOIL	SOIL	SOIL	SOIL
		Objectives	Commercial Use	Sampled:	5/8/2007	5/8/2007	5/8/2007	4/27/2007	4/27/2007	3/6/2006
		12/14/2006	12/14/2006	Validated:	6/24/2007	6/24/2007	6/24/2007	6/21/2007	6/21/2007	5/15/2006
CAS NO.	COMPOUND			UNITS:						
	VOLATILES									
67-64-1	Acetone	0.05	500	mg/Kg	ND	ND	ND	ND	0.035 J	ND
71-43-2	Benzene	0.06	44	mg/Kg	0.016 J	0.98	0.23	ND	ND	ND
75-27-4	Bromodichloromethane			mg/Kg	ND	ND	ND	ND	ND	ND
78-93-3	2-Butanone	0.12	500	mg/Kg	ND	ND	ND	ND	ND	0.02 J
75-65-0	tert-Butyl Alcohol			mg/Kg	NA	NA	NA	NA	NA	NA
104-51-8	n-Butylbenzene	12	500	mg/Kg	NA	NA	NA	NA	NA	NA
135-98-8	sec-Butylbenzene	11	500	mg/Kg	NA	NA	NA	NA	NA	NA
98-06-6	tert-Butylbenzene	5.9	500	mg/Kg	NA	NA	NA	NA	NA	NA
75-15-0	Carbon Disulfide			mg/Kg	ND	ND	ND	ND	ND	ND
110-82-7	Cyclohexane			mg/Kg	ND	ND	ND	ND	ND	ND
124-48-1	Dibromochloromethane			mg/Kg	ND	ND	ND	ND	ND	ND
75-35-4	1,1-Dichloroethene	0.33	500	mg/Kg	ND	ND	ND	ND	ND	ND
107-06-2	1,2-Dichloroethane	0.02	30	mg/Kg	ND	ND	ND	ND	ND	ND
10061-01-5	cis-1,3-Dichloropropene			mg/Kg	ND	ND	ND	ND	ND	ND
100-41-4	Ethyl Benzene	1	390	mg/Kg	0.08	0.15	0.77 J	ND	ND	ND
591-78-6	2-Hexanone			mg/Kg	ND	ND	ND	ND	ND	ND
98-82-8	Isopropylbenzene			mg/Kg	0.016 J	0.0058 J	0.11	ND	ND	ND
108-10-1	4-Methyl-2-Pentanone			mg/Kg	ND	ND	ND	ND	ND	ND
1634-04-4	Methyl tert-butyl Ether	0.93	500	mg/Kg	ND	ND	ND	ND	ND	ND
108-87-2	Methylcyclohexane			mg/Kg	ND	ND	ND	ND	ND	ND
75-09-2	Methylene Chloride	0.05	500	mg/Kg	ND	ND	ND	ND	ND	ND
91-20-3	Naphthalene	12	500	mg/Kg	NA	NA	NA	NA	NA	NA
100-42-5	Styrene			mg/Kg	ND	0.0042 J	ND	ND	ND	ND
79-00-5	1,1,2-Trichloroethane			mg/Kg	ND	ND	ND	ND	ND	ND
79-34-5	1,1,2,2-Tetrachloroethane			mg/Kg	ND	ND	ND	ND	ND	ND
127-18-4	Tetrachloroethene	1.3	150	mg/Kg	ND	ND	ND	ND	ND	ND
108-88-3	Toluene	0.7	500	mg/Kg	ND	0.53	0.13	ND	ND	ND
95-63-6	1,2,4-Trimethylbenzene	3.6	190	mg/Kg	NA	NA	NA	NA	NA	NA
108-67-8	1,3,5-Trimethylbenzene	8.4	190	mg/Kg	NA	NA	NA	NA	NA	NA
136777-61-2	m/p-Xylenes	0.26	500	mg/Kg	0.027 J	0.24	0.62	ND	ND	ND
1330-20-7	o-Xylene	0.26	500	mg/Kg	0.033	0.13	0.36	ND	ND	ND
	Total VOCs				0.172	2.04	2.22	ND	0.035	0.02

- (1) NYSDEC 6 NYCRR Part 375 Environmental Remediation Programs (December 2006)
- (2) -- indicates no cleanup objective or background level is available.
- (3) NA indicates compound was not analyzed for.
- (4) ND indicates compound was not detected.
- (5) J indicates an estimated concentration.
- (6) R indicates a rejected value.
- (7) Shaded values exceed 6 NYCRR Part 375 Unrestricted Soil Cleanup Objectives.
- (8) Bold and boxed values exceed 6 NYCRR Part 375 Restricted Soil Cleanup Objectives for Commercial Use.

Consolidated Ed	lison			Sample ID:	MW-20(15-17)	MW-20(21-23)	MW-20(23-25)	MW-55(7-9)	MW-55(11-15)	SB-26(5-7)
W 45th Street				Lab Sample Id:	Y2633-11	Y2633-12	Y2633-13	Y2518-02	Y2518-03	X1835-03
Validated Soil A	Analytical Data	6 NYCRR Part	6 NYCRR Part	Depth:	15-17'	21-23'	23-25'	7-9'	11-15'	5-7'
Detected Compo	ound Summary	375 Unrestricted	375 Restricted	Source:	Chemtech	Chemtech	Chemtech	Chemtech	Chemtech	Chemtech
	-	Use Soil	Soil Cleanup	SDG:	Y2633	Y2633	Y2633	Y2518	Y2518	X1835
		Cleanup	Objectives	Matrix:	SOIL	SOIL	SOIL	SOIL	SOIL	SOIL
		Objectives	Commercial Use	Sampled:	5/8/2007	5/8/2007	5/8/2007	4/27/2007	4/27/2007	3/6/2006
		12/14/2006	12/14/2006	Validated:	6/24/2007	6/24/2007	6/24/2007	6/21/2007	6/21/2007	5/15/2006
CAS NO.	COMPOUND			UNITS:						
	SEMIVOLATILES									
98-86-2	Acetophenone			mg/Kg	ND	ND	ND	ND	NA	ND
92-52-4	1,1-Biphenyl			mg/Kg	0.94	6.1	0.17 J	ND	NA	ND
117-81-7	Bis(2-ethylhexyl)phthalate			mg/Kg	0.34 J	0.11 J	ND	0.22 J	NA	ND
86-74-8	Carbazole			mg/Kg	ND	0.3 J	ND	ND	NA	ND
132-64-9	Dibenzofuran	7	350	mg/Kg	0.17 J	0.92	ND	ND	NA	ND
105-67-9	2,4-Dimethylphenol			mg/Kg	ND	ND	ND	ND	NA	ND
84-74-2	Di-n-butylphthalate			mg/Kg	ND	ND	0.076 J	ND	NA	ND
117-84-0	Di-n-octyl phthalate			mg/Kg	ND	ND	ND	ND	NA	ND
106-44-5	3+4-Methylphenols	0.33	500	mg/Kg	ND	ND	ND	ND	NA	ND
86-30-6	N-Nitrosodiphenylamine			mg/Kg	ND	ND	ND	ND	NA	ND
108-95-2	Phenol	0.33	500	mg/Kg	ND	ND	ND	ND	NA	ND
	PAHs									
83-32-9	Acenaphthene	20	500	mg/Kg	1.1	16	0.53	ND	NA	ND
208-96-8	Acenaphthylene	100	500	mg/Kg	1.6	7.7	0.19 J	0.11 J	NA	ND
120-12-7	Anthracene	100	500	mg/Kg	1.4	9.2	0.29 J	0.13 J	NA	ND
120-12-7	Benzo(a)anthracene	1	5.6	mg/Kg	1.3	8.2	0.22 J	0.59	NA	0.098 J
50-32-8	Benzo(a)pyrene	1	1	mg/Kg	0.96	5.6 J	0.15 J	0.56	NA	0.074 J
205-99-2	Benzo(b)fluoranthene	1	5.6	mg/Kg	0.62	4.1 J	0.093 J	0.68	NA	0.094 J
191-24-2	Benzo(g,h,i)perylene	100	500	mg/Kg	0.44 J	1.8 J	ND	0.22 J	NA	ND
207-08-9	Benzo(k)fluoranthene	0.8	56	mg/Kg	0.24 J	1.5 J	ND	0.21 J	NA	R
218-01-9	Chrysene	1	56	mg/Kg	1.2	7.2	0.21 J	0.63	NA	0.11 J
53-70-3	Dibenz(a,h)anthracene	0.33	0.56	mg/Kg	ND	0.26 J	ND	ND	NA	ND
206-44-0	Fluoranthene	100	500	mg/Kg	1.8	10	0.34 J	1	NA	0.16 J
86-73-7	Fluorene	30	500	mg/Kg	1.8	13	0.37 J	ND	NA	ND
193-39-5	Indeno(1,2,3-cd)pyrene	0.5	5.6	mg/Kg	0.34 J	1.2 J	ND	0.19 J	NA	ND
91-57-6	2-Methylnaphthalene			mg/Kg	7.4 J	65	1.3	ND	NA	ND
91-20-3	Naphthalene	12	500	mg/Kg	16 J	110	2.6	ND	NA	ND
85-01-8	Phenanthrene	100	500	mg/Kg	6.5 J	30	0.95	0.45	NA	0.1 J
129-00-0	Pyrene	100	500	mg/Kg	2.5	18	0.46	1.1	NA	0.22 J
	Total PAHs			mg/Kg	45.2	308.76	7.703	5.87		0.856
	Total SVOCs			mg/Kg	46.65	316.19	7.949	6.09		0.856

- (1) NYSDEC 6 NYCRR Part 375 Environmental Remediation Programs (December 2006)
- (2) -- indicates no cleanup objective or background level is available.
- (3) NA indicates compound was not analyzed for.
- (4) ND indicates compound was not detected.
- (5) J indicates an estimated concentration.
- (6) R indicates a rejected value.
- (7) Shaded values exceed 6 NYCRR Part 375 Unrestricted Soil Cleanup Objectives.
- (8) Bold and boxed values exceed 6 NYCRR Part 375 Restricted Soil Cleanup Objectives for Commercial Use.

Table 3
Remedial Action Work Plan
West 45th Street Operable Unit 1 - Validated Subsurface Soil Analytical Data
Detected Compound Summary

Consolidated Edi	son			Sample ID:	MW-20(15-17)	MW-20(21-23)	MW-20(23-25)	MW-55(7-9)	MW-55(11-15)	SB-26(5-7)
W 45th Street				Lab Sample Id:	Y2633-11	Y2633-12	Y2633-13	Y2518-02	Y2518-03	X1835-03
Validated Soil Ar	nalytical Data	6 NYCRR Part	6 NYCRR Part	Depth:	15-17'	21-23'	23-25'	7-9'	11-15'	5-7'
Detected Compo	und Summary	375 Unrestricted	375 Restricted	Source:	Chemtech	Chemtech	Chemtech	Chemtech	Chemtech	Chemtech
	•	Use Soil	Soil Cleanup	SDG:	Y2633	Y2633	Y2633	Y2518	Y2518	X1835
		Cleanup	Objectives	Matrix:	SOIL	SOIL	SOIL	SOIL	SOIL	SOIL
		Objectives	Commercial Use	Sampled:	5/8/2007	5/8/2007	5/8/2007	4/27/2007	4/27/2007	3/6/2006
		12/14/2006	12/14/2006	Validated:	6/24/2007	6/24/2007	6/24/2007	6/21/2007	6/21/2007	5/15/2006
CAS NO.	COMPOUND			UNITS:						
	INORGANICS									
7429-90-5	Aluminum			mg/Kg	9790	4060	4360	25100	NA	7620
7440-36-0	Antimony			mg/Kg	ND	ND	ND	ND	NA	ND
7440-38-2	Arsenic	13	16	mg/Kg	1.71	ND	ND	32.7	NA	3.65
7440-39-3	Barium	350	400	mg/Kg	82.8 J	65 J	58 J	544 J	NA	68 J
7440-41-7	Beryllium	7.2	590	mg/Kg	0.552	0.268 J	0.216 J	0.932 J	NA	0.458 J
7440-43-9	Cadmium	2.5	9.3	mg/Kg	ND	ND	ND	3.97	NA	ND
7440-70-2	Calcium			mg/Kg	1180	815	772	2450 J	NA	1760
7440-47-3	Chromium			mg/Kg	19.7 J	10.7 J	9.11 J	71.2 J	NA	17.4
7440-48-4	Cobalt			mg/Kg	7.61	4.66	3.93	30.8 J	NA	8.88
7440-50-8	Copper	50	270	mg/Kg	16.7	9.81	7.59	72	NA	21.5
7439-89-6	Iron			mg/Kg	17700	9970	8230	52700 J	NA	18000
7439-92-1	Lead	63	1,000	mg/Kg	7.24	3.17	3.79	223 J	NA	11.3
7439-95-4	Magnesium			mg/Kg	3310	1670	1600	15000	NA	2900
7439-96-5	Manganese	1,600	10,000	mg/Kg	446	419	332	508 J	NA	137
7439-97-6	Mercury	0.18	2.8	mg/Kg	0.014	ND	0.013	0.55 J	NA	0.042
7440-02-0	Nickel	30	310	mg/Kg	16.7	12.1	8.77	27	NA	16.3
7440-09-7	Potassium			mg/Kg	2190	785	881	2020 J	NA	1220
7782-49-2	Selenium	3.9	1,500	mg/Kg	ND	ND	ND	ND	NA	ND
7440-22-4	Silver	2	1,500	mg/Kg	ND	ND	ND	0.8 J	NA	R
7440-23-5	Sodium			mg/Kg	412 J	312 J	322 J	614	NA	433 J
7440-28-0	Thallium			mg/Kg	ND	ND	ND	ND	NA	ND
7440-62-2	Vanadium			mg/Kg	27	18.1	13.1	138	NA	21.1 J
7440-66-6	Zinc	109	10,000	mg/Kg	39.4	ND	ND	476 J	NA	46
57-12-5	Cyanide	27	27	mg/Kg	ND	ND	ND	ND	NA	ND

- (1) NYSDEC 6 NYCRR Part 375 Environmental Remediation Programs (December 2006)
- (2) -- indicates no cleanup objective or background level is available.
- (3) NA indicates compound was not analyzed for.
- (4) ND indicates compound was not detected.
- (5) J indicates an estimated concentration.
- (6) R indicates a rejected value.
- (7) Shaded values exceed 6 NYCRR Part 375 Unrestricted Soil Cleanup Objectives.
- (8) Bold and boxed values exceed 6 NYCRR Part 375 Restricted Soil Cleanup Objectives for Commercial Use.

Consolidated Ed	ison			Sample ID:	SB-27(9-11)	SB-27(15-17)	SB-29(7-9)	SB-29(11-13)	SB-29(13-15)	SB-30(7-9)
W 45th Street				Lab Sample Id:	X1591-06	X1591-07	X1591-02	X1591-03	X1591-04	X1418-11
Validated Soil A	nalytical Data	6 NYCRR Part	6 NYCRR Part	Depth:	9-11'	15-17'	7-9'	11-13'	13-15'	7-9'
Detected Compo	ound Summary	375 Unrestricted	375 Restricted	Source:	Chemtech	Chemtech	Chemtech	Chemtech	Chemtech	Chemtech
		Use Soil	Soil Cleanup	SDG:	X1591	X1591	X1591	X1591	X1591	X1418
		Cleanup	Objectives	Matrix:	SOIL	SOIL	SOIL	SOIL	SOIL	SOIL
		Objectives	Commercial Use	Sampled:	2/15/2006	2/15/2006	2/14/2006	2/14/2006	2/14/2006	2/1/2006
		12/14/2006	12/14/2006	Validated:	5/1/2006	5/1/2006	5/1/2006	5/1/2006	5/1/2006	6/14/2006
CAS NO.	COMPOUND			UNITS:						
	VOLATILES									
67-64-1	Acetone	0.05	500	mg/Kg	ND	ND	ND	ND	ND	ND
71-43-2	Benzene	0.06	44	mg/Kg	ND	ND	ND	0.19	ND	ND
75-27-4	Bromodichloromethane			mg/Kg	ND	ND	ND	ND	ND	ND
78-93-3	2-Butanone	0.12	500	mg/Kg	ND	ND	ND	ND	ND	ND
75-65-0	tert-Butyl Alcohol			mg/Kg	NA	NA	NA	NA	NA	NA
104-51-8	n-Butylbenzene	12	500	mg/Kg	NA	NA	NA	NA	NA	NA
135-98-8	sec-Butylbenzene	11	500	mg/Kg	NA	NA	NA	NA	NA	NA
98-06-6	tert-Butylbenzene	5.9	500	mg/Kg	NA	NA	NA	NA	NA	NA
75-15-0	Carbon Disulfide			mg/Kg	ND	ND	ND	0.0032 J	ND	ND
110-82-7	Cyclohexane			mg/Kg	ND	ND	ND	0.0033 J	ND	ND
124-48-1	Dibromochloromethane			mg/Kg	ND	ND	ND	ND	ND	ND
75-35-4	1,1-Dichloroethene	0.33	500	mg/Kg	ND	ND	ND	ND	ND	ND
107-06-2	1,2-Dichloroethane	0.02	30	mg/Kg	ND	ND	ND	ND	ND	ND
10061-01-5	cis-1,3-Dichloropropene			mg/Kg	ND	ND	ND	ND	ND	ND
100-41-4	Ethyl Benzene	1	390	mg/Kg	ND	ND	ND	0.016	ND	0.007 J
591-78-6	2-Hexanone			mg/Kg	ND	ND	ND	ND	ND	ND
98-82-8	Isopropylbenzene			mg/Kg	ND	ND	0.00064 J	0.011	ND	ND
108-10-1	4-Methyl-2-Pentanone			mg/Kg	ND	ND	ND	ND	ND	ND
1634-04-4	Methyl tert-butyl Ether	0.93	500	mg/Kg	ND	ND	ND	ND	ND	ND
108-87-2	Methylcyclohexane			mg/Kg	ND	ND	ND	0.011	ND	ND
75-09-2	Methylene Chloride	0.05	500	mg/Kg	ND	ND	0.0024 J	ND	ND	0.01 J
91-20-3	Naphthalene	12	500	mg/Kg	NA	NA	NA	NA	NA	NA
100-42-5	Styrene			mg/Kg	ND	ND	ND	0.011	ND	ND
79-00-5	1,1,2-Trichloroethane			mg/Kg	ND	ND	ND	ND	ND	ND
79-34-5	1,1,2,2-Tetrachloroethane			mg/Kg	ND	ND	ND	ND	ND	ND
127-18-4	Tetrachloroethene	1.3	150	mg/Kg	ND	ND	ND	ND	ND	ND
108-88-3	Toluene	0.7	500	mg/Kg	ND	ND	ND	0.16	ND	ND
95-63-6	1,2,4-Trimethylbenzene	3.6	190	mg/Kg	NA	NA	NA	NA	NA	NA
108-67-8	1,3,5-Trimethylbenzene	8.4	190	mg/Kg	NA	NA	NA	NA	NA	NA
136777-61-2	m/p-Xylenes	0.26	500	mg/Kg	ND	ND	ND	0.06	ND	ND
1330-20-7	o-Xylene	0.26	300	mg/Kg	ND	ND	0.002 J	0.028	ND	0.0066 J
	Total VOCs				ND	ND	0.00504	0.4935	ND	0.0236

- (1) NYSDEC 6 NYCRR Part 375 Environmental Remediation Programs (December 2006)
- (2) -- indicates no cleanup objective or background level is available.
- (3) NA indicates compound was not analyzed for.
- (4) ND indicates compound was not detected.
- (5) J indicates an estimated concentration.
- (6) R indicates a rejected value.
- (7) Shaded values exceed 6 NYCRR Part 375 Unrestricted Soil Cleanup Objectives.
- (8) Bold and boxed values exceed 6 NYCRR Part 375 Restricted Soil Cleanup Objectives for Commercial Use.

Consolidated Ed	dison			Sample ID:	SB-27(9-11)	SB-27(15-17)	SB-29(7-9)	SB-29(11-13)	SB-29(13-15)	SB-30(7-9)
W 45th Street				Lab Sample Id:	X1591-06	X1591-07	X1591-02	X1591-03	X1591-04	X1418-11
Validated Soil A	Analytical Data	6 NYCRR Part		Depth:	9-11'	15-17'	7-9'	11-13'	13-15'	7-9'
Detected Compo	ound Summary	375 Unrestricted	375 Restricted	Source:	Chemtech	Chemtech	Chemtech	Chemtech	Chemtech	Chemtech
		Use Soil	Soil Cleanup	SDG:	X1591	X1591	X1591	X1591	X1591	X1418
		Cleanup	Objectives	Matrix:	SOIL	SOIL	SOIL	SOIL	SOIL	SOIL
		Objectives	Commercial Use	Sampled:	2/15/2006	2/15/2006	2/14/2006	2/14/2006	2/14/2006	2/1/2006
		12/14/2006	12/14/2006	Validated:	5/1/2006	5/1/2006	5/1/2006	5/1/2006	5/1/2006	6/14/2006
CAS NO.	COMPOUND			UNITS:						
	SEMIVOLATILES									
98-86-2	Acetophenone			mg/Kg	NA	ND	NA	ND	ND	NA
92-52-4	1,1-Biphenyl			mg/Kg	NA	ND	NA	ND	ND	NA
117-81-7	Bis(2-ethylhexyl)phthalate			mg/Kg	NA	ND	NA	ND	ND	NA
86-74-8	Carbazole			mg/Kg	NA	ND	NA	ND	ND	NA
132-64-9	Dibenzofuran	7	350	mg/Kg	NA	ND	NA	ND	ND	NA
105-67-9	2,4-Dimethylphenol			mg/Kg	NA	ND	NA	ND	ND	NA
84-74-2	Di-n-butylphthalate			mg/Kg	NA	ND	NA	ND	ND	NA
117-84-0	Di-n-octyl phthalate			mg/Kg	NA	ND	NA	ND	ND	NA
106-44-5	3+4-Methylphenols	0.33	500	mg/Kg	NA	ND	NA	ND	ND	NA
86-30-6	N-Nitrosodiphenylamine			mg/Kg	NA	ND	NA	ND	ND	NA
108-95-2	Phenol	0.33	500	mg/Kg	NA	ND	NA	ND	ND	NA
	PAHs									
83-32-9	Acenaphthene	20	500	mg/Kg	NA	ND	NA	ND	ND	NA
208-96-8	Acenaphthylene	100	500	mg/Kg	NA	ND	NA	ND	ND	NA
120-12-7	Anthracene	100	500	mg/Kg	NA	ND	NA	ND	ND	NA
120-12-7	Benzo(a)anthracene	1	5.6	mg/Kg	NA	0.42 J	NA	ND	ND	NA
50-32-8	Benzo(a)pyrene	1	1	mg/Kg	NA	ND	NA	ND	ND	NA
205-99-2	Benzo(b)fluoranthene	1	5.6	mg/Kg	NA	0.49 J	NA	0.06 J	ND	NA
191-24-2	Benzo(g,h,i)perylene	100	500	mg/Kg	NA	ND	NA	ND	ND	NA
207-08-9	Benzo(k)fluoranthene	0.8	56	mg/Kg	NA	ND	NA	ND	ND	NA
218-01-9	Chrysene	1	56	mg/Kg	NA	ND	NA	ND	ND	NA
53-70-3	Dibenz(a,h)anthracene	0.33	0.56	mg/Kg	NA	ND	NA	ND	ND	NA
206-44-0	Fluoranthene	100	500	mg/Kg	NA	1 J	NA	0.092 J	ND	NA
86-73-7	Fluorene	30	500	mg/Kg	NA	ND	NA	ND	ND	NA
193-39-5	Indeno(1,2,3-cd)pyrene	0.5	5.6	mg/Kg	NA	ND	NA	ND	ND	NA
91-57-6	2-Methylnaphthalene			mg/Kg	NA	ND	NA	0.4 J	ND	NA
91-20-3	Naphthalene	12	500	mg/Kg	NA	ND	NA	0.34 J	ND	NA
85-01-8	Phenanthrene	100	500	mg/Kg	NA	0.75 J	NA	0.12 J	ND	NA
129-00-0	Pyrene	100	500	mg/Kg	NA	0.83 J	NA	0.1 J	ND	NA
	Total PAHs			mg/Kg		3.49		1.112	ND	
	Total SVOCs			mg/Kg		3.49		1.112	ND	

- (1) NYSDEC 6 NYCRR Part 375 Environmental Remediation Programs (December 2006)
- (2) -- indicates no cleanup objective or background level is available.
- (3) NA indicates compound was not analyzed for.
- (4) ND indicates compound was not detected.
- (5) J indicates an estimated concentration.
- (6) R indicates a rejected value.
- (7) Shaded values exceed 6 NYCRR Part 375 Unrestricted Soil Cleanup Objectives.
- (8) Bold and boxed values exceed 6 NYCRR Part 375 Restricted Soil Cleanup Objectives for Commercial Use.

Table 3
Remedial Action Work Plan
West 45th Street Operable Unit 1 - Validated Subsurface Soil Analytical Data
Detected Compound Summary

Consolidated Ed	lison			Sample ID:	SB-27(9-11)	SB-27(15-17)	SB-29(7-9)	SB-29(11-13)	SB-29(13-15)	SB-30(7-9)
W 45th Street				Lab Sample Id:	X1591-06	X1591-07	X1591-02	X1591-03	X1591-04	X1418-11
Validated Soil A	Analytical Data	6 NYCRR Part	6 NYCRR Part	Depth:	9-11'	15-17'	7-9'	11-13'	13-15'	7-9'
Detected Comp	ound Summary	375 Unrestricted	375 Restricted	Source:	Chemtech	Chemtech	Chemtech	Chemtech	Chemtech	Chemtech
•	•	Use Soil	Soil Cleanup	SDG:	X1591	X1591	X1591	X1591	X1591	X1418
		Cleanup	Objectives	Matrix:	SOIL	SOIL	SOIL	SOIL	SOIL	SOIL
		Objectives	Commercial Use	Sampled:	2/15/2006	2/15/2006	2/14/2006	2/14/2006	2/14/2006	2/1/2006
		12/14/2006	12/14/2006	Validated:	5/1/2006	5/1/2006	5/1/2006	5/1/2006	5/1/2006	6/14/2006
CAS NO.	COMPOUND			UNITS:	1					
	INORGANICS									
7429-90-5	Aluminum			mg/Kg	NA	13400 J	NA	9920 J	13700 J	NA
7440-36-0	Antimony			mg/Kg	NA	R	NA	R	14 J	NA
7440-38-2	Arsenic	13	16	mg/Kg	NA	1.05 J	NA	2.17	4.78	NA
7440-39-3	Barium	350	400	mg/Kg	NA	167 J	NA	224 J	1050 J	NA
7440-41-7	Beryllium	7.2	590	mg/Kg	NA	0.397 J	NA	0.394 J	0.192 J	NA
7440-43-9	Cadmium	2.5	9.3	mg/Kg	NA	ND	NA	ND	0.113 J	NA
7440-70-2	Calcium			mg/Kg	NA	11800 J	NA	12800 J	32400 J	NA
7440-47-3	Chromium			mg/Kg	NA	38.7 J	NA	15.7 J	41.7 J	NA
7440-48-4	Cobalt			mg/Kg	NA	16.3	NA	12.6	17.5	NA
7440-50-8	Copper	50	270	mg/Kg	NA	40.5 J	NA	40.5 J	50.5 J	NA
7439-89-6	Iron			mg/Kg	NA	22400 J	NA	13500 J	31800 J	NA
7439-92-1	Lead	63	1,000	mg/Kg	NA	38.9 J	NA	123 J	647 J	NA
7439-95-4	Magnesium			mg/Kg	NA	8240 J	NA	8560 J	7600 J	NA
7439-96-5	Manganese	1,600	10,000	mg/Kg	NA	163 J	NA	238 J	290 J	NA
7439-97-6	Mercury	0.18	2.8	mg/Kg	NA	0.115 J	NA	0.414 J	0.093 J	NA
7440-02-0	Nickel	30	310	mg/Kg	NA	30.3	NA	22.8	27	NA
7440-09-7	Potassium			mg/Kg	NA	8270 J	NA	5590 J	13400 J	NA
7782-49-2	Selenium	3.9	1,500	mg/Kg	NA	1.24 J	NA	1.07 J	2.79	NA
7440-22-4	Silver	2	1,500	mg/Kg	NA	ND	NA	ND	ND	NA
7440-23-5	Sodium			mg/Kg	NA	288 J	NA	294 J	1230 J	NA
7440-28-0	Thallium			mg/Kg	NA	0.829 J	NA	ND	ND	NA
7440-62-2	Vanadium			mg/Kg	NA	39 J	NA	19.7 J	100 J	NA
7440-66-6	Zinc	109	10,000	mg/Kg	NA	109 J	NA	90.8 J	504 J	NA
57-12-5	Cyanide	27	27	mg/Kg	NA	0.813	NA	6.77	ND	NA

- (1) NYSDEC 6 NYCRR Part 375 Environmental Remediation Programs (December 2006)
- (2) -- indicates no cleanup objective or background level is available.
- (3) NA indicates compound was not analyzed for.
- (4) ND indicates compound was not detected.
- (5) J indicates an estimated concentration.
- (6) R indicates a rejected value.
- (7) Shaded values exceed 6 NYCRR Part 375 Unrestricted Soil Cleanup Objectives.
- (8) Bold and boxed values exceed 6 NYCRR Part 375 Restricted Soil Cleanup Objectives for Commercial Use.

Consolidated Edis	son			Sample ID:	SB-30(32-32.5)	SB-30(32.5)	SB-31(11-13)	SB-31(15-17)	SB-32(9-11)	SB-32(11-13)
W 45th Street				Lab Sample Id:	X1418-09	X1418-10	X1508-12	X1508-13	X1508-09	X1508-10
Validated Soil An	alytical Data	6 NYCRR Part	6 NYCRR Part	Depth:	32-32.5'	32.5'	11-13'	15-17'	9-11'	11-13'
Detected Compou	and Summary	375 Unrestricted	375 Restricted	Source:	Chemtech	Chemtech	Chemtech	Chemtech	Chemtech	Chemtech
		Use Soil	Soil Cleanup	SDG:	X1418	X1418	X1508	X1508	X1508	X1508
		Cleanup	Objectives	Matrix:	SOIL	SOIL	SOIL	SOIL	SOIL	SOIL
		Objectives	Commercial Use	Sampled:	2/1/2006	2/1/2006	2/10/2006	2/10/2006	2/9/2006	2/9/2006
		12/14/2006	12/14/2006	Validated:	6/14/2006	6/14/2006	6/14/2006	6/14/2006	6/14/2006	6/14/2006
CAS NO.	COMPOUND			UNITS:						
	VOLATILES									
67-64-1	Acetone	0.05	500	mg/Kg	ND	0.017 J	ND	ND	NA	ND
71-43-2	Benzene	0.06	44	mg/Kg	650 J	0.69 J	0.026 J	ND	NA	0.14 J
75-27-4	Bromodichloromethane			mg/Kg	1.7 J	ND	ND	ND	NA	ND
78-93-3	2-Butanone	0.12	500	mg/Kg	7 J	ND	ND	ND	NA	ND
75-65-0	tert-Butyl Alcohol			mg/Kg	NA	NA	NA	NA	NA	NA
104-51-8	n-Butylbenzene	12	500	mg/Kg	NA	NA	NA	NA	NA	NA
135-98-8	sec-Butylbenzene	11	500	mg/Kg	NA	NA	NA	NA	NA	NA
98-06-6	tert-Butylbenzene	5.9	500	mg/Kg	NA	NA	NA	NA	NA	NA
75-15-0	Carbon Disulfide			mg/Kg	ND	ND	ND	ND	NA	0.023 J
110-82-7	Cyclohexane			mg/Kg	12 J	ND	ND	ND	NA	ND
124-48-1	Dibromochloromethane			mg/Kg	2.8 J	ND	ND	ND	NA	ND
75-35-4	1,1-Dichloroethene	0.33	500	mg/Kg	1.8 J	ND	ND	ND	NA	ND
107-06-2	1,2-Dichloroethane	0.02	30	mg/Kg	18 J	ND	ND	ND	NA	ND
10061-01-5	cis-1,3-Dichloropropene			mg/Kg	27 J	ND	ND	ND	NA	ND
100-41-4	Ethyl Benzene	1	390	mg/Kg	1200 J	2.2 J	0.016 J	ND	NA	0.012 J
591-78-6	2-Hexanone			mg/Kg	45 J	ND	ND	ND	NA	ND
98-82-8	Isopropylbenzene			mg/Kg	100 J	ND	ND	ND	NA	ND
108-10-1	4-Methyl-2-Pentanone			mg/Kg	27 Ј	ND	ND	ND	NA	ND
1634-04-4	Methyl tert-butyl Ether	0.93	500	mg/Kg	ND	ND	ND	ND	NA	ND
108-87-2	Methylcyclohexane			mg/Kg	51 J	ND	ND	ND	NA	ND
75-09-2	Methylene Chloride	0.05	500	mg/Kg	ND	ND	ND	ND	NA	0.015 J
91-20-3	Naphthalene	12	500	mg/Kg	NA	NA	NA	NA	NA	NA
100-42-5	Styrene			mg/Kg	190 J	0.93 J	ND	ND	NA	ND
79-00-5	1,1,2-Trichloroethane			mg/Kg	4.4 J	ND	ND	ND	NA	ND
79-34-5	1,1,2,2-Tetrachloroethane			mg/Kg	53 J	ND	ND	ND	NA	ND
127-18-4	Tetrachloroethene	1.3	150	mg/Kg	ND	ND	ND	ND	NA	ND
108-88-3	Toluene	0.7	500	mg/Kg	1400 J	2.5 J	0.034	ND	NA	0.034 J
95-63-6	1,2,4-Trimethylbenzene	3.6	190	mg/Kg	NA	NA	NA	NA	NA	NA
108-67-8	1,3,5-Trimethylbenzene	8.4	190	mg/Kg	NA	NA	NA	NA	NA	NA
136777-61-2	m/p-Xylenes	0.26	500	mg/Kg	1400 J	4.6 J	0.03 J	ND	NA	0.02 J
1330-20-7	o-Xylene	0.26	500	mg/Kg	580 J	3.9 J	0.013 J	ND	NA	0.0087 J
	Total VOCs				5770.7	14.837	0.119	ND		0.2527

- (1) NYSDEC 6 NYCRR Part 375 Environmental Remediation Programs (December 2006)
- (2) -- indicates no cleanup objective or background level is available.
- (3) NA indicates compound was not analyzed for.
- (4) ND indicates compound was not detected.
- (5) J indicates an estimated concentration.
- (6) R indicates a rejected value.
- (7) Shaded values exceed 6 NYCRR Part 375 Unrestricted Soil Cleanup Objectives.
- (8) Bold and boxed values exceed 6 NYCRR Part 375 Restricted Soil Cleanup Objectives for Commercial Use.

Consolidated Edi	son			Sample ID:	SB-30(32-32.5)	SB-30(32.5)	SB-31(11-13)	SB-31(15-17)	SB-32(9-11)	SB-32(11-13)
W 45th Street				Lab Sample Id:	X1418-09	X1418-10	X1508-12	X1508-13	X1508-09	X1508-10
Validated Soil Ar	nalytical Data	6 NYCRR Part	6 NYCRR Part	Depth:	32-32.5'	32.5'	11-13'	15-17'	9-11'	11-13'
Detected Compor	und Summary	375 Unrestricted	375 Restricted	Source:	Chemtech	Chemtech	Chemtech	Chemtech	Chemtech	Chemtech
•	,	Use Soil	Soil Cleanup	SDG:	X1418	X1418	X1508	X1508	X1508	X1508
		Cleanup	Objectives	Matrix:	SOIL	SOIL	SOIL	SOIL	SOIL	SOIL
		Objectives	Commercial Use	Sampled:	2/1/2006	2/1/2006	2/10/2006	2/10/2006	2/9/2006	2/9/2006
		12/14/2006	12/14/2006	Validated:	6/14/2006	6/14/2006	6/14/2006	6/14/2006	6/14/2006	6/14/2006
CAS NO.	COMPOUND			UNITS:						
	SEMIVOLATILES									
98-86-2	Acetophenone			mg/Kg	ND	NA	NA	NA	ND	NA
92-52-4	1,1-Biphenyl			mg/Kg	23	NA	NA	NA	0.17 J	NA
117-81-7	Bis(2-ethylhexyl)phthalate			mg/Kg	ND	NA	NA	NA	ND	NA
86-74-8	Carbazole			mg/Kg	ND	NA	NA	NA	ND	NA
132-64-9	Dibenzofuran	7	350	mg/Kg	ND	NA	NA	NA	ND	NA
105-67-9	2,4-Dimethylphenol			mg/Kg	ND	NA	NA	NA	ND	NA
84-74-2	Di-n-butylphthalate			mg/Kg	ND	NA	NA	NA	ND	NA
117-84-0	Di-n-octyl phthalate			mg/Kg	ND	NA	NA	NA	ND	NA
106-44-5	3+4-Methylphenols	0.33	500	mg/Kg	ND	NA	NA	NA	ND	NA
86-30-6	N-Nitrosodiphenylamine			mg/Kg	ND	NA	NA	NA	ND	NA
108-95-2	Phenol	0.33	500	mg/Kg	ND	NA	NA	NA	ND	NA
	PAHs									
83-32-9	Acenaphthene	20	500	mg/Kg	4.2 J	NA	NA	NA	ND	NA
208-96-8	Acenaphthylene	100	500	mg/Kg	5.9 J	NA	NA	NA	ND	NA
120-12-7	Anthracene	100	500	mg/Kg	3.7 J	NA	NA	NA	ND	NA
120-12-7	Benzo(a)anthracene	1	5.6	mg/Kg	6 J	NA	NA	NA	ND	NA
50-32-8	Benzo(a)pyrene	1	1	mg/Kg	2.6 J	NA	NA	NA	ND	NA
205-99-2	Benzo(b)fluoranthene	1	5.6	mg/Kg	3.5 J	NA	NA	NA	ND	NA
191-24-2	Benzo(g,h,i)perylene	100	500	mg/Kg	ND	NA	NA	NA	ND	NA
207-08-9	Benzo(k)fluoranthene	0.8	56	mg/Kg	ND	NA	NA	NA	ND	NA
218-01-9	Chrysene	1	56	mg/Kg	8.6 J	NA	NA	NA	ND	NA
53-70-3	Dibenz(a,h)anthracene	0.33	0.56	mg/Kg	ND	NA	NA	NA	ND	NA
206-44-0	Fluoranthene	100	500	mg/Kg	12 J	NA	NA	NA	0.12 J	NA
86-73-7	Fluorene	30	500	mg/Kg	8.5 J	NA	NA	NA	0.16 J	NA
193-39-5	Indeno(1,2,3-cd)pyrene	0.5	5.6	mg/Kg	ND	NA	NA	NA	ND	NA
91-57-6	2-Methylnaphthalene			mg/Kg	230	NA	NA	NA	1.3	NA
91-20-3	Naphthalene	12	500	mg/Kg	1600	NA	NA	NA	0.49	NA
85-01-8	Phenanthrene	100	500	mg/Kg	35	NA	NA	NA	0.35 J	NA
129-00-0	Pyrene	100	500	mg/Kg	18	NA	NA	NA	0.13 J	NA
	Total PAHs			mg/Kg	1938				2.55	
	Total SVOCs			mg/Kg	1961				2.72	

- (1) NYSDEC 6 NYCRR Part 375 Environmental Remediation Programs (December 2006)
- (2) -- indicates no cleanup objective or background level is available.
- (3) NA indicates compound was not analyzed for.
- (4) ND indicates compound was not detected.
- (5) J indicates an estimated concentration.
- (6) R indicates a rejected value.
- (7) Shaded values exceed 6 NYCRR Part 375 Unrestricted Soil Cleanup Objectives.
- (8) Bold and boxed values exceed 6 NYCRR Part 375 Restricted Soil Cleanup Objectives for Commercial Use.

Table 3
Remedial Action Work Plan
West 45th Street Operable Unit 1 - Validated Subsurface Soil Analytical Data
Detected Compound Summary

Consolidated Edi	son			Sample ID:	SB-30(32-32.5)	SB-30(32.5)	SB-31(11-13)	SB-31(15-17)	SB-32(9-11)	SB-32(11-13)
W 45th Street				Lab Sample Id:	X1418-09	X1418-10	X1508-12	X1508-13	X1508-09	X1508-10
Validated Soil Ar	nalytical Data	6 NYCRR Part	6 NYCRR Part	Depth:	32-32.5'	32.5'	11-13'	15-17'	9-11'	11-13'
Detected Compo	und Summary	375 Unrestricted	375 Restricted	Source:	Chemtech	Chemtech	Chemtech	Chemtech	Chemtech	Chemtech
	•	Use Soil	Soil Cleanup	SDG:	X1418	X1418	X1508	X1508	X1508	X1508
		Cleanup	Objectives	Matrix:	SOIL	SOIL	SOIL	SOIL	SOIL	SOIL
		Objectives	Commercial Use	Sampled:	2/1/2006	2/1/2006	2/10/2006	2/10/2006	2/9/2006	2/9/2006
		12/14/2006	12/14/2006	Validated:	6/14/2006	6/14/2006	6/14/2006	6/14/2006	6/14/2006	6/14/2006
CAS NO.	COMPOUND			UNITS:						
	INORGANICS									
7429-90-5	Aluminum			mg/Kg	3810 J	NA	5620 J	NA	5140 J	NA
7440-36-0	Antimony			mg/Kg	14.8 J	NA	ND	NA	16.6 J	NA
7440-38-2	Arsenic	13	16	mg/Kg	41.2	NA	2.68	NA	3.31	NA
7440-39-3	Barium	350	400	mg/Kg	1780	NA	64.3	NA	46.5	NA
7440-41-7	Beryllium	7.2	590	mg/Kg	0.413 J	NA	0.39 J	NA	0.29 J	NA
7440-43-9	Cadmium	2.5	9.3	mg/Kg	3.36	NA	0.117 J	NA	0.137 J	NA
7440-70-2	Calcium			mg/Kg	9490 J	NA	29500 Ј	NA	14400 J	NA
7440-47-3	Chromium			mg/Kg	15.8 J	NA	11.4	NA	6.81	NA
7440-48-4	Cobalt			mg/Kg	10.6 J	NA	3.48 J	NA	3.42 J	NA
7440-50-8	Copper	50	270	mg/Kg	430 J	NA	14.2	NA	11.7	NA
7439-89-6	Iron			mg/Kg	48500 J	NA	6590 J	NA	14200 J	NA
7439-92-1	Lead	63	1,000	mg/Kg	7490 J	NA	95.3	NA	23.2	NA
7439-95-4	Magnesium			mg/Kg	2400 J	NA	23100 J	NA	8820 J	NA
7439-96-5	Manganese	1,600	10,000	mg/Kg	173	NA	628 J	NA	251 J	NA
7439-97-6	Mercury	0.18	2.8	mg/Kg	0.828	NA	0.089	NA	0.308	NA
7440-02-0	Nickel	30	310	mg/Kg	11.3 J	NA	7.03	NA	4.22 J	NA
7440-09-7	Potassium			mg/Kg	1800	NA	1560 J	NA	1250 J	NA
7782-49-2	Selenium	3.9	1,500	mg/Kg	5.91	NA	0.512 J	NA	0.698 J	NA
7440-22-4	Silver	2	1,500	mg/Kg	ND	NA	0.64 J	NA	1.94	NA
7440-23-5	Sodium			mg/Kg	283 J	NA	434 J	NA	763	NA
7440-28-0	Thallium			mg/Kg	ND	NA	ND	NA	ND	NA
7440-62-2	Vanadium			mg/Kg	17.6	NA	9.87 J	NA	8.76 J	NA
7440-66-6	Zinc	109	10,000	mg/Kg	1090	NA	31.7 J	NA	30 J	NA
57-12-5	Cyanide	27	27	mg/Kg	213.52	NA		NA	17 J	NA

- (1) NYSDEC 6 NYCRR Part 375 Environmental Remediation Programs (December 2006)
- (2) -- indicates no cleanup objective or background level is available.
- (3) NA indicates compound was not analyzed for.
- (4) ND indicates compound was not detected.
- (5) J indicates an estimated concentration.
- (6) R indicates a rejected value.
- (7) Shaded values exceed 6 NYCRR Part 375 Unrestricted Soil Cleanup Objectives.
- (8) Bold and boxed values exceed 6 NYCRR Part 375 Restricted Soil Cleanup Objectives for Commercial Use.

Table 3
Remedial Action Work Plan
West 45th Street Operable Unit 1 - Validated Subsurface Soil Analytical Data
Detected Compound Summary

							Dup of SB-33(27-28)			
Consolidated Ed	ison			Sample ID:	SB-33(17-19)	SB-33(27-28)	SB-33(DUP-1)	SB-36A(5-5.5)	SB-37(23-25)	SB-37(32-34)
W 45th Street				Lab Sample Id:	X1508-05	X1508-06	X1508-07	X1996-11	X1508-02	X1508-03
Validated Soil A	nalytical Data	6 NYCRR Part	6 NYCRR Part	Depth:	17-19'	27-28'	27-28'	5-5.5'	23-25'	32-34'
Detected Compo	ound Summary	375 Unrestricted	375 Restricted	Source:	Chemtech	Chemtech	Chemtech	Chemtech	Chemtech	Chemtech
	Š	Use Soil	Soil Cleanup	SDG:	X1508	X1508	X1508	X1996	X1508	X1508
		Cleanup	Objectives	Matrix:	SOIL	SOIL	SOIL	SOIL	SOIL	SOIL
		Objectives	Commercial Use		2/8/2006	2/8/2006	2/8/2006	3/18/2006	2/7/2006	2/7/2006
		12/14/2006	12/14/2006	Validated:	6/14/2006	6/14/2006	4/25/2006	5/11/2006	6/14/2006	6/14/2006
CAS NO.	COMPOUND			UNITS:						
	VOLATILES									
67-64-1	Acetone	0.05	500	mg/Kg	4.2 J	ND	0.65 J	0.04 J	ND	ND
71-43-2	Benzene	0.06	44	mg/Kg	22 J	ND	13 J	0.012 J	4.5	0.0037 J
75-27-4	Bromodichloromethane			mg/Kg	ND	ND	ND	ND	ND	ND
78-93-3	2-Butanone	0.12	500	mg/Kg	0.79 J	ND	0.098 J	ND	ND	ND
75-65-0	tert-Butyl Alcohol			mg/Kg	NA	NA	NA	NA	NA	NA
104-51-8	n-Butylbenzene	12	500	mg/Kg	NA	NA	NA	NA	NA	NA
135-98-8	sec-Butylbenzene	11	500	mg/Kg	NA	NA	NA	NA	NA	NA
98-06-6	tert-Butylbenzene	5.9	500	mg/Kg	NA	NA	NA	NA	NA	NA
75-15-0	Carbon Disulfide			mg/Kg	ND	ND	0.021 J	ND	0.014 J	0.006 J
110-82-7	Cyclohexane			mg/Kg	ND	ND	ND	ND	ND	ND
124-48-1	Dibromochloromethane			mg/Kg	ND	ND	ND	ND	ND	ND
75-35-4	1,1-Dichloroethene	0.33	500	mg/Kg	ND	ND	ND	ND	ND	ND
107-06-2	1,2-Dichloroethane	0.02	30	mg/Kg	ND	ND	ND	ND	ND	ND
10061-01-5	cis-1,3-Dichloropropene			mg/Kg	ND	ND	ND	ND	ND	ND
100-41-4	Ethyl Benzene	1	390	mg/Kg	49 J	ND	13 J	0.0085 J	18	ND
591-78-6	2-Hexanone			mg/Kg	ND	ND	ND	ND	ND	ND
98-82-8	Isopropylbenzene			mg/Kg	ND	ND	ND	ND	ND	ND
108-10-1	4-Methyl-2-Pentanone			mg/Kg	ND	ND	ND	ND	ND	ND
1634-04-4	Methyl tert-butyl Ether	0.93	500	mg/Kg	ND	ND	ND	ND	ND	ND
108-87-2	Methylcyclohexane			mg/Kg	ND	ND	ND	ND	ND	ND
75-09-2	Methylene Chloride	0.05	500	mg/Kg	ND	ND	ND	ND	ND	ND
91-20-3	Naphthalene	12	500	mg/Kg	NA	NA	NA	NA	NA	NA
100-42-5	Styrene			mg/Kg	0.023 J	ND	0.025 J	0.016 J	0.088 J	ND
79-00-5	1,1,2-Trichloroethane			mg/Kg	ND	ND	ND	ND	ND	ND
79-34-5	1,1,2,2-Tetrachloroethane			mg/Kg	ND	ND	ND	ND	ND	ND
127-18-4	Tetrachloroethene	1.3	150	mg/Kg	ND	0.033 J	ND	ND	ND	ND
108-88-3	Toluene	0.7	500	mg/Kg	8.1 J	ND	1.4 J	0.024 J	8.2	ND
95-63-6	1,2,4-Trimethylbenzene	3.6	190	mg/Kg	NA	NA	NA	NA	NA	NA
108-67-8	1,3,5-Trimethylbenzene	8.4	190	mg/Kg	NA	NA	NA	NA	NA	NA
136777-61-2	m/p-Xylenes	0.26	500	mg/Kg	47 J	ND	16 J	0.068	24	ND
1330-20-7	o-Xylene	0.26	300	mg/Kg	26 J	ND	8.1 J	0.074	11	ND
	Total VOCs				157.113	0.033	52.294	0.2425	65.802	0.0097

- (1) NYSDEC 6 NYCRR Part 375 Environmental Remediation Programs (December 2006)
- (2) -- indicates no cleanup objective or background level is available.
- (3) NA indicates compound was not analyzed for.
- (4) ND indicates compound was not detected.
- (5) J indicates an estimated concentration.
- (6) R indicates a rejected value.
- (7) Shaded values exceed 6 NYCRR Part 375 Unrestricted Soil Cleanup Objectives.
- (8) Bold and boxed values exceed 6 NYCRR Part 375 Restricted Soil Cleanup Objectives for Commercial Use.

Table 3
Remedial Action Work Plan
West 45th Street Operable Unit 1 - Validated Subsurface Soil Analytical Data
Detected Compound Summary

							Dup of SB-33(27-28)			
Consolidated Edi	son			Sample ID:	SB-33(17-19)	SB-33(27-28)	SB-33(DUP-1)	SB-36A(5-5.5)	SB-37(23-25)	SB-37(32-34)
W 45th Street				Lab Sample Id:	X1508-05	X1508-06	X1508-07	X1996-11	X1508-02	X1508-03
Validated Soil Ar	nalytical Data	6 NYCRR Part	6 NYCRR Part	Depth:	17-19'	27-28'	27-28'	5-5.5'	23-25'	32-34'
Detected Compo	-	375 Unrestricted	375 Restricted	Source:	Chemtech	Chemtech	Chemtech	Chemtech	Chemtech	Chemtech
	,	Use Soil	Soil Cleanup	SDG:	X1508	X1508	X1508	X1996	X1508	X1508
		Cleanup	Objectives	Matrix:	SOIL	SOIL	SOIL	SOIL	SOIL	SOIL
		Objectives	Commercial Use	Sampled:	2/8/2006	2/8/2006	2/8/2006	3/18/2006	2/7/2006	2/7/2006
		12/14/2006	12/14/2006	Validated:	6/14/2006	6/14/2006	4/25/2006	5/11/2006	6/14/2006	6/14/2006
CAS NO.	COMPOUND			UNITS:						
	SEMIVOLATILES									
98-86-2	Acetophenone			mg/Kg	ND	ND	ND	ND	NA	ND
92-52-4	1,1-Biphenyl			mg/Kg	1 J	ND	6.1 J	1.3 J	NA	ND
117-81-7	Bis(2-ethylhexyl)phthalate			mg/Kg	ND	ND	ND	ND	NA	ND
86-74-8	Carbazole			mg/Kg	ND	ND	0.75 J	0.32 J	NA	ND
132-64-9	Dibenzofuran	7	350	mg/Kg	ND	ND	1.3 J	1.3 J	NA	ND
105-67-9	2,4-Dimethylphenol			mg/Kg	1.3 J	ND	1.2 J	ND	NA	ND
84-74-2	Di-n-butylphthalate			mg/Kg	ND	ND	ND	ND	NA	ND
117-84-0	Di-n-octyl phthalate			mg/Kg	ND	ND	ND	ND	NA	ND
106-44-5	3+4-Methylphenols	0.33	500	mg/Kg	0.56 J	ND	0.59 J	ND	NA	ND
86-30-6	N-Nitrosodiphenylamine			mg/Kg	ND	ND	ND	1.2 J	NA	ND
108-95-2	Phenol	0.33	500	mg/Kg	ND	ND	0.36 J	ND	NA	ND
	PAHs									
83-32-9	Acenaphthene	20	500	mg/Kg	2.5 J	ND	14 J	2.9	NA	ND
208-96-8	Acenaphthylene	100	500	mg/Kg	1 J	ND	5.5 J	9.6	NA	ND
120-12-7	Anthracene	100	500	mg/Kg	1.6 J	ND	9.4 J	11	NA	ND
120-12-7	Benzo(a)anthracene	1	5.6	mg/Kg	1.6 J	ND	9.8 J	20	NA	ND
50-32-8	Benzo(a)pyrene	1	1	mg/Kg	1.1 J	ND	5.5 J	11	NA	ND
205-99-2	Benzo(b)fluoranthene	1	5.6	mg/Kg	0.83 J	ND	4.6 J	11	NA	ND
191-24-2	Benzo(g,h,i)perylene	100	500	mg/Kg	0.41 J	ND	1.2 J	2.7 J	NA	ND
207-08-9	Benzo(k)fluoranthene	0.8	56	mg/Kg	ND	ND	1.8 J	5.3 J	NA	ND
218-01-9	Chrysene	1	56	mg/Kg	1.8 J	ND	10 J	26	NA	ND
53-70-3	Dibenz(a,h)anthracene	0.33	0.56	mg/Kg	ND	ND	ND	0.49 J	NA	ND
206-44-0	Fluoranthene	100	500	mg/Kg	2 J	ND	11 J	20	NA	ND
86-73-7	Fluorene	30	500	mg/Kg	1.9 J	ND	11 J	10	NA	ND
193-39-5	Indeno(1,2,3-cd)pyrene	0.5	5.6	mg/Kg	0.42 J	ND	1.3 J	0.51 J	NA	ND
91-57-6	2-Methylnaphthalene			mg/Kg	12 J	0.97 J	59 J	11	NA	ND
91-20-3	Naphthalene	12	500	mg/Kg	26 J	3 J	86 J	6.2	NA	ND
85-01-8	Phenanthrene	100	500	mg/Kg	7 J	ND	32 J	50	NA	ND
129-00-0	Pyrene	100	500	mg/Kg	2.6 J	ND	15 J	36	NA	ND
	Total PAHs			mg/Kg	62.76	3.97	277.1	233.7		ND
	Total SVOCs		-	mg/Kg	65.62	3.97	287.4	237.82		ND

- (1) NYSDEC 6 NYCRR Part 375 Environmental Remediation Programs (December 2006)
- (2) -- indicates no cleanup objective or background level is available.
- (3) NA indicates compound was not analyzed for.
- (4) ND indicates compound was not detected.
- (5) J indicates an estimated concentration.
- (6) R indicates a rejected value.
- (7) Shaded values exceed 6 NYCRR Part 375 Unrestricted Soil Cleanup Objectives.
- (8) Bold and boxed values exceed 6 NYCRR Part 375 Restricted Soil Cleanup Objectives for Commercial Use.

Table 3
Remedial Action Work Plan
West 45th Street Operable Unit 1 - Validated Subsurface Soil Analytical Data
Detected Compound Summary

							Dup of SB-33(27-28)			
Consolidated E	dison			Sample ID:	SB-33(17-19)	SB-33(27-28)	SB-33(DUP-1)	SB-36A(5-5.5)	SB-37(23-25)	SB-37(32-34)
W 45th Street				Lab Sample Id:	X1508-05	X1508-06	X1508-07	X1996-11	X1508-02	X1508-03
Validated Soil	Analytical Data	6 NYCRR Part	6 NYCRR Part	Depth:	17-19'	27-28'	27-28'	5-5.5'	23-25'	32-34'
Detected Comp	ound Summary	375 Unrestricted		Source:	Chemtech	Chemtech	Chemtech	Chemtech	Chemtech	Chemtech
		Use Soil	Soil Cleanup	SDG:	X1508	X1508	X1508	X1996	X1508	X1508
		Cleanup	Objectives	Matrix:	SOIL	SOIL	SOIL	SOIL	SOIL	SOIL
		Objectives	Commercial Use	Sampled:	2/8/2006	2/8/2006	2/8/2006	3/18/2006	2/7/2006	2/7/2006
		12/14/2006	12/14/2006	Validated:	6/14/2006	6/14/2006	4/25/2006	5/11/2006	6/14/2006	6/14/2006
CAS NO.	COMPOUND			UNITS:						
	INORGANICS									
7429-90-5	Aluminum			mg/Kg	49200 J	33200 J	55000 J	19900 J	NA	2200 J
7440-36-0	Antimony			mg/Kg	92.9 J	ND	21.2 J	25 J	NA	ND
7440-38-2	Arsenic	13	16	mg/Kg	10.9 J	3.32 J	18.9 J	53.7	NA	ND
7440-39-3	Barium	350	400	mg/Kg	234 J	526 J	596 J	322	NA	26.4
7440-41-7	Beryllium	7.2	590	mg/Kg	2.86 J	2.19 J	2.84 J	0.89	NA	0.295 J
7440-43-9	Cadmium	2.5	9.3	mg/Kg	ND	ND	0.308 J	ND	NA	0.049 J
7440-70-2	Calcium			mg/Kg	8420 J	11400 J	48100 J	6740 J	NA	7130 J
7440-47-3	Chromium			mg/Kg	68.1 J	84.8 J	98.7 J	52.1 J	NA	4.42
7440-48-4	Cobalt			mg/Kg	22.1 J	600 J	49.9 J	20.4 J	NA	1.8 J
7440-50-8	Copper	50	270	mg/Kg	56.4 J	98.6 J	97.2 J	55	NA	7.07
7439-89-6	Iron			mg/Kg	72000 J	54400 J	96500 J	47800 J	NA	3190 J
7439-92-1	Lead	63	1,000	mg/Kg	85.6 J	17 J	276 J	412 J	NA	16.3
7439-95-4	Magnesium			mg/Kg	12600 J	18700 J	36500 J	10500 J	NA	3670 J
7439-96-5	Manganese	1,600	10,000	mg/Kg	440 J	2490 J	1420 J	415	NA	141 J
7439-97-6	Mercury	0.18	2.8	mg/Kg	0.146 J	0.04 J	0.74 J	1.8	NA	0.085
7440-02-0	Nickel	30	310	mg/Kg	43 J	60.1 J	71.8 J	29.5	NA	0.595 J
7440-09-7	Potassium			mg/Kg	4620 J	14900 J	13600 J	12500 J	NA	1110 J
7782-49-2	Selenium	3.9	1,500	mg/Kg	6.74 J	21 J	7.22 J	82.3	NA	ND
7440-22-4	Silver	2	1,500	mg/Kg	5.82 J	4.37 J	8.49 J	2.1 J	NA	0.426 J
7440-23-5	Sodium			mg/Kg	1070 J	2710 J	1820 J	1020	NA	214 J
7440-28-0	Thallium			mg/Kg	ND	ND	ND	ND	NA	ND
7440-62-2	Vanadium			mg/Kg	94.7 J	111 J	133 J	83.7 J	NA	3.71 J
7440-66-6	Zinc	109	10,000	mg/Kg	178 J	136 J	274 J	293 J	NA	51.5 J
57-12-5	Cyanide	27	27	mg/Kg	ND	ND	ND	ND	NA	33 J

- (1) NYSDEC 6 NYCRR Part 375 Environmental Remediation Programs (December 2006)
- (2) -- indicates no cleanup objective or background level is available.
- (3) NA indicates compound was not analyzed for.
- (4) ND indicates compound was not detected.
- (5) J indicates an estimated concentration.
- (6) R indicates a rejected value.
- (7) Shaded values exceed 6 NYCRR Part 375 Unrestricted Soil Cleanup Objectives.
- (8) Bold and boxed values exceed 6 NYCRR Part 375 Restricted Soil Cleanup Objectives for Commercial Use.

Consolidated Edis	son			Sample ID:	SB-38(5-7)	SB-38(27-29)	SB-38(29)	SB-39(5-7)	SB-39(31-33)	SB-40(0.5-1.0)
W 45th Street				Lab Sample Id:	X1418-13	X1418-14	X1418-15	X1418-06	X1418-07	X1348-01
Validated Soil An	alytical Data	6 NYCRR Part		Depth:	5-7'	27-29'	29'	5-7'	31-33'	0.5-1.0
Detected Compou	and Summary	375 Unrestricted		Source:	Chemtech	Chemtech	Chemtech	Chemtech	Chemtech	Chemtech
		Use Soil	Soil Cleanup	SDG:	X1418	X1418	X1418	X1418	X1418	X1348
		Cleanup	Objectives	Matrix:	SOIL	SOIL	SOIL	SOIL	SOIL	SOIL
		Objectives	Commercial Use	Sampled:	2/2/2006	2/2/2006	2/2/2006	1/31/2006	1/31/2006	1/25/2006
		12/14/2006	12/14/2006	Validated:	6/14/2006	6/14/2006	6/14/2006	6/14/2006	6/14/2006	4/20/2006
CAS NO.	COMPOUND			UNITS:						
	VOLATILES									
67-64-1	Acetone	0.05	500	mg/Kg	R	ND	ND	ND	0.32 J	0.032 J
71-43-2	Benzene	0.06	44	mg/Kg	0.044 J	0.032 J	0.2 J	0.015 J	330 J	0.0044 J
75-27-4	Bromodichloromethane			mg/Kg	R	ND	ND	ND	ND	ND
78-93-3	2-Butanone	0.12	500	mg/Kg	R	ND	ND	ND	0.84 J	ND
75-65-0	tert-Butyl Alcohol			mg/Kg	NA	NA	NA	NA	NA	NA
104-51-8	n-Butylbenzene	12	500	mg/Kg	NA	NA	NA	NA	NA	NA
135-98-8	sec-Butylbenzene	11	500	mg/Kg	NA	NA	NA	NA	NA	NA
98-06-6	tert-Butylbenzene	5.9	500	mg/Kg	NA	NA	NA	NA	NA	NA
75-15-0	Carbon Disulfide			mg/Kg	0.0046 J	0.0064 J	0.008 J	ND	ND	ND
110-82-7	Cyclohexane			mg/Kg	R	ND	ND	ND	ND	ND
124-48-1	Dibromochloromethane			mg/Kg	R	ND	ND	ND	ND	ND
75-35-4	1,1-Dichloroethene	0.33	500	mg/Kg	R	ND	ND	ND	ND	ND
107-06-2	1,2-Dichloroethane	0.02	30	mg/Kg	R	ND	ND	ND	ND	ND
10061-01-5	cis-1,3-Dichloropropene			mg/Kg	R	ND	ND	ND	ND	ND
100-41-4	Ethyl Benzene	1	390	mg/Kg	0.047 J	0.02 J	0.055 J	0.031 J	960 J	0.084 J
591-78-6	2-Hexanone			mg/Kg	R	ND	ND	ND	ND	ND
98-82-8	Isopropylbenzene			mg/Kg	R	ND	ND	ND	ND	ND
108-10-1	4-Methyl-2-Pentanone			mg/Kg	R	ND	ND	ND	ND	ND
1634-04-4	Methyl tert-butyl Ether	0.93	500	mg/Kg	R	ND	ND	ND	ND	ND
108-87-2	Methylcyclohexane			mg/Kg	R	ND	ND	ND	ND	ND
75-09-2	Methylene Chloride	0.05	500	mg/Kg	0.013 J	ND	ND	ND	ND	0.13 J
91-20-3	Naphthalene	12	500	mg/Kg	NA	NA	NA	NA	NA	NA
100-42-5	Styrene			mg/Kg	0.0041 J	ND	0.011 J	ND	3.9 J	ND
79-00-5	1,1,2-Trichloroethane			mg/Kg	R	ND	ND	ND	ND	ND
79-34-5	1,1,2,2-Tetrachloroethane			mg/Kg	R	ND	ND	ND	ND	ND
127-18-4	Tetrachloroethene	1.3	150	mg/Kg	R	ND	ND	ND	ND	ND
108-88-3	Toluene	0.7	500	mg/Kg	0.079 J	0.046 J	0.21 J	0.039 J	1000 J	0.013 J
95-63-6	1,2,4-Trimethylbenzene	3.6	190	mg/Kg	NA	NA	NA	NA	NA	NA
108-67-8	1,3,5-Trimethylbenzene	8.4	190	mg/Kg	NA	NA	NA	NA	NA	NA
136777-61-2	m/p-Xylenes	0.26	500	mg/Kg	0.063 J	0.023 J	0.081 J	0.037 J	970 J	0.095 J
1330-20-7	o-Xylene	0.26	500	mg/Kg	0.025 J	0.01 J	0.031 J	0.017 J	400 J	0.22 J
	T . IVOS				0.4505	0.4274	0.504	0.120	2667.06	0.5504
	Total VOCs				0.2797	0.1374	0.596	0.139	3665.06	0.5784

- (1) NYSDEC 6 NYCRR Part 375 Environmental Remediation Programs (December 2006)
- (2) -- indicates no cleanup objective or background level is available.
- (3) NA indicates compound was not analyzed for.
- (4) ND indicates compound was not detected.
- (5) J indicates an estimated concentration.
- (6) R indicates a rejected value.
- (7) Shaded values exceed 6 NYCRR Part 375 Unrestricted Soil Cleanup Objectives.
- (8) Bold and boxed values exceed 6 NYCRR Part 375 Restricted Soil Cleanup Objectives for Commercial Use.

Consolidated Edi	ison			Sample ID:	SB-38(5-7)	SB-38(27-29)	SB-38(29)	SB-39(5-7)	SB-39(31-33)	SB-40(0.5-1.0)
W 45th Street				Lab Sample Id:	X1418-13	X1418-14	X1418-15	X1418-06	X1418-07	X1348-01
Validated Soil A	nalytical Data	6 NYCRR Part	6 NYCRR Part	Depth:	5-7'	27-29'	29'	5-7'	31-33'	0.5-1.0
Detected Compo	ound Summary	375 Unrestricted	375 Restricted	Source:	Chemtech	Chemtech	Chemtech	Chemtech	Chemtech	Chemtech
		Use Soil	Soil Cleanup	SDG:	X1418	X1418	X1418	X1418	X1418	X1348
		Cleanup	Objectives	Matrix:	SOIL	SOIL	SOIL	SOIL	SOIL	SOIL
		Objectives	Commercial Use	Sampled:	2/2/2006	2/2/2006	2/2/2006	1/31/2006	1/31/2006	1/25/2006
		12/14/2006	12/14/2006	Validated:	6/14/2006	6/14/2006	6/14/2006	6/14/2006	6/14/2006	4/20/2006
CAS NO.	COMPOUND			UNITS:						
	SEMIVOLATILES									
98-86-2	Acetophenone			mg/Kg	NA	NA	NA	NA	ND	ND
92-52-4	1,1-Biphenyl			mg/Kg	NA	NA	NA	NA	4 J	1.9 J
117-81-7	Bis(2-ethylhexyl)phthalate			mg/Kg	NA	NA	NA	NA	ND	ND
86-74-8	Carbazole			mg/Kg	NA	NA	NA	NA	ND	ND
132-64-9	Dibenzofuran	7	350	mg/Kg	NA	NA	NA	NA	0.55 J	0.46 J
105-67-9	2,4-Dimethylphenol			mg/Kg	NA	NA	NA	NA	ND	ND
84-74-2	Di-n-butylphthalate			mg/Kg	NA	NA	NA	NA	ND	ND
117-84-0	Di-n-octyl phthalate			mg/Kg	NA	NA	NA	NA	ND	ND
106-44-5	3+4-Methylphenols	0.33	500	mg/Kg	NA	NA	NA	NA	6.8 J	ND
86-30-6	N-Nitrosodiphenylamine			mg/Kg	NA	NA	NA	NA	ND	ND
108-95-2	Phenol	0.33	500	mg/Kg	NA	NA	NA	NA	ND	ND
	PAHs									
83-32-9	Acenaphthene	20	500	mg/Kg	NA	NA	NA	NA	1.1 J	5.7 J
208-96-8	Acenaphthylene	100	500	mg/Kg	NA	NA	NA	NA	3.4 J	2.7
120-12-7	Anthracene	100	500	mg/Kg	NA	NA	NA	NA	2.8 J	4.3
120-12-7	Benzo(a)anthracene	1	5.6	mg/Kg	NA	NA	NA	NA	2.5 J	5.6
50-32-8	Benzo(a)pyrene	1	1	mg/Kg	NA	NA	NA	NA	1.1 J	3.3
205-99-2	Benzo(b)fluoranthene	1	5.6	mg/Kg	NA	NA	NA	NA	1.4 J	3.6
191-24-2	Benzo(g,h,i)perylene	100	500	mg/Kg	NA	NA	NA	NA	ND	0.74 J
207-08-9	Benzo(k)fluoranthene	0.8	56	mg/Kg	NA	NA	NA	NA	0.51 J	1.2 J
218-01-9	Chrysene	1	56	mg/Kg	NA	NA	NA	NA	2.8 J	6.5
53-70-3	Dibenz(a,h)anthracene	0.33	0.56	mg/Kg	NA	NA	NA	NA	ND	ND
206-44-0	Fluoranthene	100	500	mg/Kg	NA	NA	NA	NA	4.3 J	6.4
86-73-7	Fluorene	30	500	mg/Kg	NA	NA	NA	NA	4 J	2.8
193-39-5	Indeno(1,2,3-cd)pyrene	0.5	5.6	mg/Kg	NA	NA	NA	NA	ND	0.65 J
91-57-6	2-Methylnaphthalene			mg/Kg	NA	NA	NA	NA	79 Ј	5.1
91-20-3	Naphthalene	12	500	mg/Kg	NA	NA	NA	NA	550 J	16
85-01-8	Phenanthrene	100	500	mg/Kg	NA	NA	NA	NA	17 J	15
129-00-0	Pyrene	100	500	mg/Kg	NA	NA	NA	NA	7.4 J	8.8
	Total PAHs			mg/Kg					677.31	88.39
	Total SVOCs			mg/Kg					688.66	90.75

- (1) NYSDEC 6 NYCRR Part 375 Environmental Remediation Programs (December 2006)
- (2) -- indicates no cleanup objective or background level is available.
- (3) NA indicates compound was not analyzed for.
- (4) ND indicates compound was not detected.
- (5) J indicates an estimated concentration.
- (6) R indicates a rejected value.
- (7) Shaded values exceed 6 NYCRR Part 375 Unrestricted Soil Cleanup Objectives.
- (8) Bold and boxed values exceed 6 NYCRR Part 375 Restricted Soil Cleanup Objectives for Commercial Use.

Table 3
Remedial Action Work Plan
West 45th Street Operable Unit 1 - Validated Subsurface Soil Analytical Data
Detected Compound Summary

Consolidated Edis	on			Sample ID:	SB-38(5-7)	SB-38(27-29)	SB-38(29)	SB-39(5-7)	SB-39(31-33)	SB-40(0.5-1.0)
W 45th Street				Lab Sample Id:	X1418-13	X1418-14	X1418-15	X1418-06	X1418-07	X1348-01
Validated Soil An	alytical Data	6 NYCRR Part	6 NYCRR Part	Depth:	5-7'	27-29'	29'	5-7'	31-33'	0.5-1.0
Detected Compou	nd Summary	375 Unrestricted	375 Restricted	Source:	Chemtech	Chemtech	Chemtech	Chemtech	Chemtech	Chemtech
	•	Use Soil	Soil Cleanup	SDG:	X1418	X1418	X1418	X1418	X1418	X1348
		Cleanup	Objectives	Matrix:	SOIL	SOIL	SOIL	SOIL	SOIL	SOIL
		Objectives	Commercial Use	Sampled:	2/2/2006	2/2/2006	2/2/2006	1/31/2006	1/31/2006	1/25/2006
		12/14/2006	12/14/2006	Validated:	6/14/2006	6/14/2006	6/14/2006	6/14/2006	6/14/2006	4/20/2006
CAS NO.	COMPOUND			UNITS:						
	INORGANICS									
7429-90-5	Aluminum			mg/Kg	NA	NA	NA	NA	4240 J	6820 J
7440-36-0	Antimony			mg/Kg	NA	NA	NA	NA	R	R
7440-38-2	Arsenic	13	16	mg/Kg	NA	NA	NA	NA	74.7 J	8.9
7440-39-3	Barium	350	400	mg/Kg	NA	NA	NA	NA	1180 J	125
7440-41-7	Beryllium	7.2	590	mg/Kg	NA	NA	NA	NA	0.438 J	0.562 J
7440-43-9	Cadmium	2.5	9.3	mg/Kg	NA	NA	NA	NA	2.97 J	0.626 J
7440-70-2	Calcium			mg/Kg	NA	NA	NA	NA	5630 J	25400 J
7440-47-3	Chromium			mg/Kg	NA	NA	NA	NA	14.3 J	18.2 J
7440-48-4	Cobalt			mg/Kg	NA	NA	NA	NA	25.4 J	6.76 J
7440-50-8	Copper	50	270	mg/Kg	NA	NA	NA	NA	401 J	42.6
7439-89-6	Iron			mg/Kg	NA	NA	NA	NA	56300 J	12500 J
7439-92-1	Lead	63	1,000	mg/Kg	NA	NA	NA	NA	12600 J	176
7439-95-4	Magnesium			mg/Kg	NA	NA	NA	NA	1520 J	6230 J
7439-96-5	Manganese	1,600	10,000	mg/Kg	NA	NA	NA	NA	124 J	168 J
7439-97-6	Mercury	0.18	2.8	mg/Kg	NA	NA	NA	NA	0.224 J	0.277 J
7440-02-0	Nickel	30	310	mg/Kg	NA	NA	NA	NA	29.4 J	23.5 J
7440-09-7	Potassium			mg/Kg	NA	NA	NA	NA	986 J	1950 J
7782-49-2	Selenium	3.9	1,500	mg/Kg	NA	NA	NA	NA	12.1 J	1.26 J
7440-22-4	Silver	2	1,500	mg/Kg	NA	NA	NA	NA	11.9 J	2.24 J
7440-23-5	Sodium			mg/Kg	NA	NA	NA	NA	605 J	257 Ј
7440-28-0	Thallium			mg/Kg	NA	NA	NA	NA	ND	ND
7440-62-2	Vanadium			mg/Kg	NA	NA	NA	NA	22.5 J	26.4 J
7440-66-6	Zinc	109	10,000	mg/Kg	NA	NA	NA	NA	2170 J	148 J
57-12-5	Cyanide	27	27	mg/Kg	NA	NA	NA	NA	576.03 J	2.42

- (1) NYSDEC 6 NYCRR Part 375 Environmental Remediation Programs (December 2006)
- (2) -- indicates no cleanup objective or background level is available.
- (3) NA indicates compound was not analyzed for.
- (4) ND indicates compound was not detected.
- (5) J indicates an estimated concentration.
- (6) R indicates a rejected value.
- (7) Shaded values exceed 6 NYCRR Part 375 Unrestricted Soil Cleanup Objectives.
- (8) Bold and boxed values exceed 6 NYCRR Part 375 Restricted Soil Cleanup Objectives for Commercial Use.

Consolidated Edis	son			Sample ID:	SB-40(9-11)	SB-40(23-25)	SB-41(9-11)	SB-41(19-21)	SB-42(17-19)	SB-42(25-27)
W 45th Street				Lab Sample Id:	X1418-03	X1418-02	X1835-06	X1835-07	X1647-02	X1647-05
Validated Soil An	alytical Data	6 NYCRR Part	6 NYCRR Part	Depth:	9-11'	23-25'	9-11'	19-21'	17-19'	25-27'
Detected Compou	and Summary	375 Unrestricted	375 Restricted	Source:	Chemtech	Chemtech	Chemtech	Chemtech	Chemtech	Chemtech
		Use Soil	Soil Cleanup	SDG:	X1418	X1418	X1835	X1835	X1647	X1647
		Cleanup	Objectives	Matrix:	SOIL	SOIL	SOIL	SOIL	SOIL	SOIL
		Objectives	Commercial Use	Sampled:	1/30/2006	1/30/2006	3/6/2006	3/6/2006	2/20/2006	2/20/2006
		12/14/2006	12/14/2006	Validated:	6/14/2006	6/14/2006	5/15/2006	5/15/2006	5/3/2006	5/3/2006
CAS NO.	COMPOUND			UNITS:						
	VOLATILES									
67-64-1	Acetone	0.05	500	mg/Kg	ND	ND	ND	ND	ND	ND
71-43-2	Benzene	0.06	44	mg/Kg	0.0066 J	14 J	ND	ND	ND	ND
75-27-4	Bromodichloromethane			mg/Kg	ND	ND	ND	ND	ND	ND
78-93-3	2-Butanone	0.12	500	mg/Kg	ND	ND	ND	ND	ND	ND
75-65-0	tert-Butyl Alcohol			mg/Kg	NA	NA	NA	NA	NA	NA
104-51-8	n-Butylbenzene	12	500	mg/Kg	NA	NA	NA	NA	NA	NA
135-98-8	sec-Butylbenzene	11	500	mg/Kg	NA	NA	NA	NA	NA	NA
98-06-6	tert-Butylbenzene	5.9	500	mg/Kg	NA	NA	NA	NA	NA	NA
75-15-0	Carbon Disulfide			mg/Kg	ND	0.0027 J	ND	0.014 J	ND	0.0043 J
110-82-7	Cyclohexane			mg/Kg	ND	ND	ND	ND	ND	ND
124-48-1	Dibromochloromethane			mg/Kg	ND	ND	ND	ND	ND	ND
75-35-4	1,1-Dichloroethene	0.33	500	mg/Kg	ND	ND	ND	ND	ND	ND
107-06-2	1,2-Dichloroethane	0.02	30	mg/Kg	ND	ND	ND	ND	ND	ND
10061-01-5	cis-1,3-Dichloropropene			mg/Kg	ND	ND	ND	ND	ND	ND
100-41-4	Ethyl Benzene	1	390	mg/Kg	0.069 J	58 J	ND	ND	ND	ND
591-78-6	2-Hexanone			mg/Kg	ND	ND	ND	0.18	ND	ND
98-82-8	Isopropylbenzene			mg/Kg	ND	ND	ND	ND	ND	ND
108-10-1	4-Methyl-2-Pentanone			mg/Kg	ND	ND	ND	ND	ND	ND
1634-04-4	Methyl tert-butyl Ether	0.93	500	mg/Kg	ND	ND	ND	ND	ND	0.0033 J
108-87-2	Methylcyclohexane			mg/Kg	ND	ND	ND	ND	ND	ND
75-09-2	Methylene Chloride	0.05	500	mg/Kg	ND	ND	ND	ND	ND	ND
91-20-3	Naphthalene	12	500	mg/Kg	NA	NA	NA	NA	NA	NA
100-42-5	Styrene			mg/Kg	ND	0.021 J	ND	ND	ND	ND
79-00-5	1,1,2-Trichloroethane			mg/Kg	ND	ND	ND	ND	ND	ND
79-34-5	1,1,2,2-Tetrachloroethane			mg/Kg	ND	ND	ND	ND	ND	ND
127-18-4	Tetrachloroethene	1.3	150	mg/Kg	ND	ND	ND	ND	ND	ND
108-88-3	Toluene	0.7	500	mg/Kg	0.015 J	4.2 J	ND	ND	ND	ND
95-63-6	1,2,4-Trimethylbenzene	3.6	190	mg/Kg	NA	NA	NA	NA	NA	NA
108-67-8	1,3,5-Trimethylbenzene	8.4	190	mg/Kg	NA	NA	NA	NA	NA	NA
136777-61-2	m/p-Xylenes	0.26	500	mg/Kg	0.036 J	40 J	ND	ND	ND	ND
1330-20-7	o-Xylene	0.26	500	mg/Kg	0.03 J	22 J	ND	ND	ND	ND
	Total VOCs				0.1566	138.2237	ND	0.194	ND	0.0076

- (1) NYSDEC 6 NYCRR Part 375 Environmental Remediation Programs (December 2006)
- (2) -- indicates no cleanup objective or background level is available.
- (3) NA indicates compound was not analyzed for.
- (4) ND indicates compound was not detected.
- (5) J indicates an estimated concentration.
- (6) R indicates a rejected value.
- (7) Shaded values exceed 6 NYCRR Part 375 Unrestricted Soil Cleanup Objectives.
- (8) Bold and boxed values exceed 6 NYCRR Part 375 Restricted Soil Cleanup Objectives for Commercial Use.

Consolidated Ed	dison			Sample ID:	SB-40(9-11)	SB-40(23-25)	SB-41(9-11)	SB-41(19-21)	SB-42(17-19)	SB-42(25-27)
W 45th Street				Lab Sample Id:	X1418-03	X1418-02	X1835-06	X1835-07	X1647-02	X1647-05
Validated Soil A	Analytical Data	6 NYCRR Part	6 NYCRR Part	Depth:	9-11'	23-25'	9-11'	19-21'	17-19'	25-27'
Detected Comp	ound Summary	375 Unrestricted	375 Restricted	Source:	Chemtech	Chemtech	Chemtech	Chemtech	Chemtech	Chemtech
	•	Use Soil	Soil Cleanup	SDG:	X1418	X1418	X1835	X1835	X1647	X1647
		Cleanup	Objectives	Matrix:	SOIL	SOIL	SOIL	SOIL	SOIL	SOIL
		Objectives	Commercial Use	Sampled:	1/30/2006	1/30/2006	3/6/2006	3/6/2006	2/20/2006	2/20/2006
		12/14/2006	12/14/2006	Validated:	6/14/2006	6/14/2006	5/15/2006	5/15/2006	5/3/2006	5/3/2006
CAS NO.	COMPOUND			UNITS:						
	SEMIVOLATILES									
98-86-2	Acetophenone			mg/Kg	ND	ND	NA	NA	ND	NA
92-52-4	1,1-Biphenyl			mg/Kg	0.35 J	6.6	NA	NA	ND	NA
117-81-7	Bis(2-ethylhexyl)phthalate			mg/Kg	ND	ND	NA	NA	ND	NA
86-74-8	Carbazole			mg/Kg	ND	0.29 J	NA	NA	ND	NA
132-64-9	Dibenzofuran	7	350	mg/Kg	ND	0.91 J	NA	NA	ND	NA
105-67-9	2,4-Dimethylphenol			mg/Kg	ND	ND	NA	NA	ND	NA
84-74-2	Di-n-butylphthalate			mg/Kg	ND	ND	NA	NA	ND	NA
117-84-0	Di-n-octyl phthalate			mg/Kg	ND	ND	NA	NA	ND	NA
106-44-5	3+4-Methylphenols	0.33	500	mg/Kg	ND	ND	NA	NA	ND	NA
86-30-6	N-Nitrosodiphenylamine			mg/Kg	ND	ND	NA	NA	ND	NA
108-95-2	Phenol	0.33	500	mg/Kg	ND	ND	NA	NA	ND	NA
	PAHs									
83-32-9	Acenaphthene	20	500	mg/Kg	0.67 J	16 J	NA	NA	ND	NA
208-96-8	Acenaphthylene	100	500	mg/Kg	1.7 J	5.8 J	NA	NA	ND	NA
120-12-7	Anthracene	100	500	mg/Kg	1.3 J	5.7 J	NA	NA	ND	NA
120-12-7	Benzo(a)anthracene	1	5.6	mg/Kg	1 J	7.7	NA	NA	ND	NA
50-32-8	Benzo(a)pyrene	1	1	mg/Kg	0.9 J	3.3 J	NA	NA	ND	NA
205-99-2	Benzo(b)fluoranthene	1	5.6	mg/Kg	0.29 J	3.4 J	NA	NA	ND	NA
191-24-2	Benzo(g,h,i)perylene	100	500	mg/Kg	ND	ND	NA	NA	ND	NA
207-08-9	Benzo(k)fluoranthene	0.8	56	mg/Kg	1 J	0.64 J	NA	NA	ND	NA
218-01-9	Chrysene	1	56	mg/Kg	1 J	8.1	NA	NA	ND	NA
53-70-3	Dibenz(a,h)anthracene	0.33	0.56	mg/Kg	ND	ND	NA	NA	ND	NA
206-44-0	Fluoranthene	100	500	mg/Kg	1.4 J	4 J	NA	NA	ND	NA
86-73-7	Fluorene	30	500	mg/Kg	1.3 J	6.9 J	NA	NA	ND	NA
193-39-5	Indeno(1,2,3-cd)pyrene	0.5	5.6	mg/Kg	ND	ND	NA	NA	ND	NA
91-57-6	2-Methylnaphthalene			mg/Kg	0.39 J	63	NA	NA	ND	NA
91-20-3	Naphthalene	12	500	mg/Kg	3	110	NA	NA	ND	NA
85-01-8	Phenanthrene	100	500	mg/Kg	4	27	NA	NA	ND	NA
129-00-0	Pyrene	100	500	mg/Kg	1.6 J	16 J	NA	NA	ND	NA
	Total PAHs			mg/Kg	19.55	277.54			ND	
	Total SVOCs			mg/Kg	19.9	285.34			ND	

- (1) NYSDEC 6 NYCRR Part 375 Environmental Remediation Programs (December 2006)
- (2) -- indicates no cleanup objective or background level is available.
- (3) NA indicates compound was not analyzed for.
- (4) ND indicates compound was not detected.
- (5) J indicates an estimated concentration.
- (6) R indicates a rejected value.
- (7) Shaded values exceed 6 NYCRR Part 375 Unrestricted Soil Cleanup Objectives.
- (8) Bold and boxed values exceed 6 NYCRR Part 375 Restricted Soil Cleanup Objectives for Commercial Use.

Table 3
Remedial Action Work Plan
West 45th Street Operable Unit 1 - Validated Subsurface Soil Analytical Data
Detected Compound Summary

Consolidated Edis	on			Sample ID:	SB-40(9-11)	SB-40(23-25)	SB-41(9-11)	SB-41(19-21)	SB-42(17-19)	SB-42(25-27)
W 45th Street				Lab Sample Id:	X1418-03	X1418-02	X1835-06	X1835-07	X1647-02	X1647-05
Validated Soil An	alytical Data	6 NYCRR Part	6 NYCRR Part	Depth:	9-11'	23-25'	9-11'	19-21'	17-19'	25-27'
Detected Compou	nd Summary	375 Unrestricted	375 Restricted	Source:	Chemtech	Chemtech	Chemtech	Chemtech	Chemtech	Chemtech
1	•	Use Soil	Soil Cleanup	SDG:	X1418	X1418	X1835	X1835	X1647	X1647
		Cleanup	Objectives	Matrix:	SOIL	SOIL	SOIL	SOIL	SOIL	SOIL
		Objectives	Commercial Use	Sampled:	1/30/2006	1/30/2006	3/6/2006	3/6/2006	2/20/2006	2/20/2006
		12/14/2006	12/14/2006	Validated:	6/14/2006	6/14/2006	5/15/2006	5/15/2006	5/3/2006	5/3/2006
CAS NO.	COMPOUND			UNITS:	1					
	INORGANICS									
7429-90-5	Aluminum			mg/Kg	5580 J	9360 J	NA	NA	4940	NA
7440-36-0	Antimony			mg/Kg	R	R	NA	NA	ND	NA
7440-38-2	Arsenic	13	16	mg/Kg	2.37	1.41	NA	NA	0.939 J	NA
7440-39-3	Barium	350	400	mg/Kg	48.3	106	NA	NA	125	NA
7440-41-7	Beryllium	7.2	590	mg/Kg	0.215 J	0.318 J	NA	NA	0.361 J	NA
7440-43-9	Cadmium	2.5	9.3	mg/Kg	0.371 J	0.271 J	NA	NA	ND	NA
7440-70-2	Calcium			mg/Kg	12800 J	15400 J	NA	NA	1220	NA
7440-47-3	Chromium			mg/Kg	18.4 J	27.1 J	NA	NA	14.8 J	NA
7440-48-4	Cobalt			mg/Kg	8.02 J	9.78 J	NA	NA	5.53 J	NA
7440-50-8	Copper	50	270	mg/Kg	41.1	18.6	NA	NA	13.9	NA
7439-89-6	Iron			mg/Kg	12100 J	15100 J	NA	NA	9750	NA
7439-92-1	Lead	63	1,000	mg/Kg	54.4	30.9	NA	NA	6.06	NA
7439-95-4	Magnesium			mg/Kg	5640 J	13400 J	NA	NA	2110	NA
7439-96-5	Manganese	1,600	10,000	mg/Kg	113	207	NA	NA	365	NA
7439-97-6	Mercury	0.18	2.8	mg/Kg	0.285 J	0.981 J	NA	NA	0.007 J	NA
7440-02-0	Nickel	30	310	mg/Kg	15.8 J	18 J	NA	NA	9.98 J	NA
7440-09-7	Potassium			mg/Kg	2350 J	5910 J	NA	NA	2050 J	NA
7782-49-2	Selenium	3.9	1,500	mg/Kg	0.526 J	0.895 J	NA	NA	ND	NA
7440-22-4	Silver	2	1,500	mg/Kg	2.45 J	2.84 J	NA	NA	ND	NA
7440-23-5	Sodium			mg/Kg	201 J	275 J	NA	NA	289 J	NA
7440-28-0	Thallium			mg/Kg	ND	ND	NA	NA	ND	NA
7440-62-2	Vanadium			mg/Kg	18.3 J	30.1 J	NA	NA	19.6	NA
7440-66-6	Zinc	109	10,000	mg/Kg	278	57.8	NA	NA	20.7 J	NA
57-12-5	Cyanide	27	27	mg/Kg	ND	0.78	NA	NA	ND	NA

- (1) NYSDEC 6 NYCRR Part 375 Environmental Remediation Programs (December 2006)
- (2) -- indicates no cleanup objective or background level is available.
- (3) NA indicates compound was not analyzed for.
- (4) ND indicates compound was not detected.
- (5) J indicates an estimated concentration.
- (6) R indicates a rejected value.
- (7) Shaded values exceed 6 NYCRR Part 375 Unrestricted Soil Cleanup Objectives.
- (8) Bold and boxed values exceed 6 NYCRR Part 375 Restricted Soil Cleanup Objectives for Commercial Use.

Table 3
Remedial Action Work Plan
West 45th Street Operable Unit 1 - Validated Subsurface Soil Analytical Data
Detected Compound Summary

Consolidated Edi	ison			Sample ID:	SB-43(1-3)	SB-43(7-9)	SB-44(7-9)	SB-45(5-7)	SB-45(19-21)	SB-46(11-13)
W 45th Street		CANAGED D	() W/GDD D	Lab Sample Id:	X1835-05	X1835-15	X1835-16	X1835-18	X1835-19	X2042-02
Validated Soil Analytical Data Detected Compound Summary		6 NYCRR Part		Depth:	1-3'	7-9'	7-9'	5-7'	19-21'	11-13'
Detected Compo	und Summary	375 Unrestricted	375 Restricted	Source:	Chemtech	Chemtech	Chemtech	Chemtech	Chemtech	Chemtech
		Use Soil	Soil Cleanup	SDG:	X1835	X1835	X1835	X1835	X1835	X2042
		Cleanup	Objectives	Matrix:	SOIL	SOIL	SOIL	SOIL	SOIL	SOIL
		Objectives	Commercial Use		3/6/2006	3/8/2006	3/8/2006	3/10/2006	3/10/2006	3/23/2006
		12/14/2006	12/14/2006	Validated:	5/15/2006	5/15/2006	5/15/2006	5/15/2006	5/15/2006	5/13/2006
CAS NO.	COMPOUND			UNITS:						
	VOLATILES									
67-64-1	Acetone	0.05	500	mg/Kg	0.044 J	0.05 J	0.14 J	ND	ND	ND
71-43-2	Benzene	0.06	44	mg/Kg	0.016 J	0.16	0.24	0.32	0.75	ND
75-27-4	Bromodichloromethane			mg/Kg	ND	ND	ND	ND	ND	ND
78-93-3	2-Butanone	0.12	500	mg/Kg	ND	ND	0.075 J	0.035 J	ND	ND
75-65-0	tert-Butyl Alcohol			mg/Kg	NA	NA	NA	NA	NA	NA
104-51-8	n-Butylbenzene	12	500	mg/Kg	NA	NA	NA	NA	NA	NA
135-98-8	sec-Butylbenzene	11	500	mg/Kg	NA	NA	NA	NA	NA	NA
98-06-6	tert-Butylbenzene	5.9	500	mg/Kg	NA	NA	NA	NA	NA	NA
75-15-0	Carbon Disulfide			mg/Kg	ND	0.015 J	ND	ND	ND	ND
110-82-7	Cyclohexane			mg/Kg	ND	ND	ND	ND	ND	ND
124-48-1	Dibromochloromethane			mg/Kg	ND	ND	ND	ND	ND	ND
75-35-4	1,1-Dichloroethene	0.33	500	mg/Kg	ND	ND	ND	ND	ND	ND
107-06-2	1,2-Dichloroethane	0.02	30	mg/Kg	ND	ND	ND	ND	ND	ND
10061-01-5	cis-1,3-Dichloropropene			mg/Kg	ND	ND	ND	ND	ND	ND
100-41-4	Ethyl Benzene	1	390	mg/Kg	0.23	2.5	0.75	0.027 J	26	ND
591-78-6	2-Hexanone			mg/Kg	ND	ND	ND	ND	ND	ND
98-82-8	Isopropylbenzene			mg/Kg	0.065	0.74	0.18	ND	4.3	ND
108-10-1	4-Methyl-2-Pentanone			mg/Kg	ND	ND	ND	ND	ND	ND
1634-04-4	Methyl tert-butyl Ether	0.93	500	mg/Kg	ND	ND	ND	ND	ND	ND
108-87-2	Methylcyclohexane			mg/Kg	ND	ND	0.097	ND	0.18 J	ND
75-09-2	Methylene Chloride	0.05	500	mg/Kg	ND	ND	ND	ND	ND	ND
91-20-3	Naphthalene	12	500	mg/Kg	NA	NA	NA	NA	NA	NA
100-42-5	Styrene			mg/Kg	0.012 J	0.047	0.029 J	0.0077 J	ND	ND
79-00-5	1,1,2-Trichloroethane			mg/Kg	ND	ND	ND	ND	ND	ND
79-34-5	1,1,2,2-Tetrachloroethane			mg/Kg	ND	ND	ND	ND	ND	ND
127-18-4	Tetrachloroethene	1.3	150	mg/Kg	ND	ND	ND	ND	ND	ND
108-88-3	Toluene	0.7	500	mg/Kg	0.088	1	0.031 J	0.056	0.68 J	ND
95-63-6	1,2,4-Trimethylbenzene	3.6	190	mg/Kg	NA	NA	NA	NA	NA	NA
108-67-8	1,3,5-Trimethylbenzene	8.4	190	mg/Kg	NA	NA	NA	NA	NA	NA
136777-61-2	m/p-Xylenes	0.26		mg/Kg	0.32	2.9	0.47	0.017 J	21	ND
1330-20-7	o-Xylene	0.26	500	mg/Kg	0.31	2.4	0.4	0.0067 J	11	ND
	Total VOCs				1.085	9.812	2.412	0.4694	63.91	ND

- (1) NYSDEC 6 NYCRR Part 375 Environmental Remediation Programs (December 2006)
- (2) -- indicates no cleanup objective or background level is available.
- (3) NA indicates compound was not analyzed for.
- (4) ND indicates compound was not detected.
- (5) J indicates an estimated concentration.
- (6) R indicates a rejected value.
- (7) Shaded values exceed 6 NYCRR Part 375 Unrestricted Soil Cleanup Objectives.
- (8) Bold and boxed values exceed 6 NYCRR Part 375 Restricted Soil Cleanup Objectives for Commercial Use.

Consolidated E	Edison			Sample ID:	SB-43(1-3)	SB-43(7-9)	SB-44(7-9)	SB-45(5-7)	SB-45(19-21)	SB-46(11-13)
W 45th Street				Lab Sample Id:	X1835-05	X1835-15	X1835-16	X1835-18	X1835-19	X2042-02
	Analytical Data	6 NYCRR Part		Depth:	1-3'	7-9'	7-9'	5-7'	19-21'	11-13'
Detected Comp	pound Summary	375 Unrestricted		Source:	Chemtech	Chemtech	Chemtech	Chemtech	Chemtech	Chemtech
		Use Soil		SDG:	X1835	X1835	X1835	X1835	X1835	X2042
		Cleanup	Objectives	Matrix:	SOIL	SOIL	SOIL	SOIL	SOIL	SOIL
		Objectives	Commercial Use		3/6/2006	3/8/2006	3/8/2006	3/10/2006	3/10/2006	3/23/2006
		12/14/2006	12/14/2006	Validated:	5/15/2006	5/15/2006	5/15/2006	5/15/2006	5/15/2006	5/13/2006
CAS NO.	COMPOUND			UNITS:						
	SEMIVOLATILES									
98-86-2	Acetophenone			mg/Kg	ND	ND	ND	0.15 J	ND	ND
92-52-4	1,1-Biphenyl			mg/Kg	0.87 J	8.1	4.8	1 J	3.8	ND
117-81-7	Bis(2-ethylhexyl)phthalate			mg/Kg	ND	ND	ND	ND	0.12 J	ND
86-74-8	Carbazole			mg/Kg	ND	0.8 J	0.9	0.15 J	0.39	ND
132-64-9	Dibenzofuran	7	350	mg/Kg	ND	1.5 J	1.1	0.44	0.78	ND
105-67-9	2,4-Dimethylphenol			mg/Kg	ND	ND	ND	ND	ND	ND
84-74-2	Di-n-butylphthalate			mg/Kg	ND	ND	ND	ND	ND	ND
117-84-0	Di-n-octyl phthalate			mg/Kg	ND	ND	ND	ND	ND	ND
106-44-5	3+4-Methylphenols	0.33	500	mg/Kg	ND	ND	ND	ND	ND	ND
86-30-6	N-Nitrosodiphenylamine			mg/Kg	ND	ND	ND	0.5	ND	ND
108-95-2	Phenol	0.33	500	mg/Kg	ND	ND	ND	ND	ND	ND
	PAHs									
83-32-9	Acenaphthene	20	500	mg/Kg	2.2	14	9.1	10	12	ND
208-96-8	Acenaphthylene	100	500	mg/Kg	3	6.8	4.3	2.3	2.4	ND
120-12-7	Anthracene	100	500	mg/Kg	3	11	6.6	4.8	5.8	ND
120-12-7	Benzo(a)anthracene	1	5.6	mg/Kg	7.6	16	8.3	4 J	5.5	ND
50-32-8	Benzo(a)pyrene	1	1	mg/Kg	6.1	10 J	4.7	3.4 J	3.8	ND
205-99-2	Benzo(b)fluoranthene	1	5.6	mg/Kg	7.6	9.5 J	4 J	2.9 J	3.4 J	ND
191-24-2	Benzo(g,h,i)perylene	100	500	mg/Kg	1.3 J	1.3 J	0.92 J	0.96	0.93 J	ND
207-08-9	Benzo(k)fluoranthene	0.8	56	mg/Kg	2.6 J	2.5 J	3	1.2	1.9 J	ND
218-01-9	Chrysene	1	56	mg/Kg	8.7	16	9.8	3.7 J	5.8	ND
53-70-3	Dibenz(a,h)anthracene	0.33	0.56	mg/Kg	ND	0.27 J	0.19 J	0.11 J	0.15 J	ND
206-44-0	Fluoranthene	100	500	mg/Kg	9.1	17	11	6.8	7	ND
86-73-7	Fluorene	30	500	mg/Kg	3.3	15	9.9	5.7	7.2	ND
193-39-5	Indeno(1,2,3-cd)pyrene	0.5	5.6	mg/Kg	0.68 J	0.6 J	0.36 J	0.38 J	0.38	ND
91-57-6	2-Methylnaphthalene			mg/Kg	7.7	72	40	19	38	ND
91-20-3	Naphthalene	12	500	mg/Kg	7.1	81	48	1.1	74	ND
85-01-8	Phenanthrene	100	500	mg/Kg	13	56	31	18	21	ND
129-00-0	Pyrene	100	500	mg/Kg	12	37	21	14	13	ND
	Total PAHs			mg/Kg	94.98	365.97	212.17	98.35	202.26	ND
	Total SVOCs			mg/Kg	95.85	376.37	218.97	100.59	207.35	ND

- (1) NYSDEC 6 NYCRR Part 375 Environmental Remediation Programs (December 2006)
- (2) -- indicates no cleanup objective or background level is available.
- (3) NA indicates compound was not analyzed for.
- (4) ND indicates compound was not detected.
- (5) J indicates an estimated concentration.
- (6) R indicates a rejected value.
- (7) Shaded values exceed 6 NYCRR Part 375 Unrestricted Soil Cleanup Objectives.
- (8) Bold and boxed values exceed 6 NYCRR Part 375 Restricted Soil Cleanup Objectives for Commercial Use.

Table 3
Remedial Action Work Plan
West 45th Street Operable Unit 1 - Validated Subsurface Soil Analytical Data
Detected Compound Summary

Consolidated Ed	ison			Sample ID:	SB-43(1-3)	SB-43(7-9)	SB-44(7-9)	SB-45(5-7)	SB-45(19-21)	SB-46(11-13)
W 45th Street				Lab Sample Id:	X1835-05	X1835-15	X1835-16	X1835-18	X1835-19	X2042-02
Validated Soil A	nalytical Data	6 NYCRR Part	6 NYCRR Part	Depth:	1-3'	7-9'	7-9'	5-7'	19-21'	11-13'
Detected Compo	ound Summary	375 Unrestricted	375 Restricted	Source:	Chemtech	Chemtech	Chemtech	Chemtech	Chemtech	Chemtech
		Use Soil	Soil Cleanup	SDG:	X1835	X1835	X1835	X1835	X1835	X2042
		Cleanup	Objectives	Matrix:	SOIL	SOIL	SOIL	SOIL	SOIL	SOIL
		Objectives	Commercial Use	Sampled:	3/6/2006	3/8/2006	3/8/2006	3/10/2006	3/10/2006	3/23/2006
		12/14/2006	12/14/2006	Validated:	5/15/2006	5/15/2006	5/15/2006	5/15/2006	5/15/2006	5/13/2006
CAS NO.	COMPOUND			UNITS:						
	INORGANICS									
7429-90-5	Aluminum			mg/Kg	7130	8580	7460	8110	12600	8240 J
7440-36-0	Antimony			mg/Kg	ND	35.8 J	ND	ND	0.837 J	24.2
7440-38-2	Arsenic	13	16	mg/Kg	19.7	13.7	11.2	12.2	1.05 J	2.7 J
7440-39-3	Barium	350	400	mg/Kg	193 J	114 J	148 J	94.1 J	273 Ј	101 J
7440-41-7	Beryllium	7.2	590	mg/Kg	0.529 J	0.538 J	0.466 J	0.418 J	0.412 J	0.56 J
7440-43-9	Cadmium	2.5	9.3	mg/Kg	0.972	0.238 J	0.523 J	0.415 J	0.292 J	ND
7440-70-2	Calcium			mg/Kg	6370	5980	14000	31100	4020	914 J
7440-47-3	Chromium			mg/Kg	19	15.1	14.3	25.5	35.6	20.7 J
7440-48-4	Cobalt			mg/Kg	8.27	5.94 J	6.07 J	8.06	12.3	11.1 J
7440-50-8	Copper	50	270	mg/Kg	2870	40.4	46.5	37.8	31.2	16.9 J
7439-89-6	Iron			mg/Kg	17500	14300	13100	18900	20400	17300 J
7439-92-1	Lead	63	1,000	mg/Kg	542	205	251	572	8.86	8.7
7439-95-4	Magnesium			mg/Kg	2740	2910	2860	8630	6990	2970 J
7439-96-5	Manganese	1,600	10,000	mg/Kg	257	399	323	299	490	208 J
7439-97-6	Mercury	0.18	2.8	mg/Kg	7.3	0.462	1.1	0.684	0.034	0.016 J
7440-02-0	Nickel	30	310	mg/Kg	28.4	16.9	14	31.3	19.1	12.2 J
7440-09-7	Potassium			mg/Kg	1450	813	1140	1900	8660	2010 J
7782-49-2	Selenium	3.9	1,500	mg/Kg	1.67	2.97	3.67	5.37	ND	0.74 J
7440-22-4	Silver	2	1,500	mg/Kg	1.9 J	R	R	ND	0.152 J	0.61 J
7440-23-5	Sodium			mg/Kg	654	ND	539 J	470 J	218 J	768 J
7440-28-0	Thallium			mg/Kg	ND	ND	ND	ND	ND	ND
7440-62-2	Vanadium			mg/Kg	29.6 J	34.4 J	22.5 J	27.4	55.4	33.8 J
7440-66-6	Zinc	109	10,000	mg/Kg	551	130	153	386	52	24.5 J
57-12-5	Cyanide	27	27	mg/Kg	ND	3.34	1.71	2.07	ND	ND

- (1) NYSDEC 6 NYCRR Part 375 Environmental Remediation Programs (December 2006)
- (2) -- indicates no cleanup objective or background level is available.
- (3) NA indicates compound was not analyzed for.
- (4) ND indicates compound was not detected.
- (5) J indicates an estimated concentration.
- (6) R indicates a rejected value.
- (7) Shaded values exceed 6 NYCRR Part 375 Unrestricted Soil Cleanup Objectives.
- (8) Bold and boxed values exceed 6 NYCRR Part 375 Restricted Soil Cleanup Objectives for Commercial Use.

Consolidated Edis	son			Sample ID:	SB-46(13-15)	SB-47(15)	SB-47(18)	SB-48(20-21)	SB-48(23)	SB-49(7-9')
W 45th Street				Lab Sample Id:	X2042-03	X2162-01	X2162-02	X2162-03	X2162-04	010700957-3
Validated Soil An	alytical Data	6 NYCRR Part	6 NYCRR Part	Depth:	13-15'	15'	18'	20-21'	23'	7-9'
Detected Compou	and Summary	375 Unrestricted	375 Restricted	Source:	Chemtech	Chemtech	Chemtech	Chemtech	Chemtech	EMSL Analytical
		Use Soil	Soil Cleanup	SDG:	X2042	X2162	X2162	X2162	X2162	10700957
		Cleanup	Objectives	Matrix:	SOIL	SOIL	SOIL	SOIL	SOIL	Soil
		Objectives	Commercial Use	Sampled:	3/23/2006	3/30/2006	3/30/2006	3/30/2006	3/30/2006	2/28/2007
		12/14/2006	12/14/2006	Validated:	5/13/2006	5/12/2006	5/12/2006	5/12/2006	5/12/2006	6/19/2007
CAS NO.	COMPOUND			UNITS:						
	VOLATILES									
67-64-1	Acetone	0.05	500	mg/Kg	0.15 J	ND	ND	ND	ND	ND
71-43-2	Benzene	0.06	44	mg/Kg	0.2	ND	ND	550	ND	ND
75-27-4	Bromodichloromethane			mg/Kg	ND	ND	ND	ND	ND	ND
78-93-3	2-Butanone	0.12	500	mg/Kg	0.045 J	ND	ND	ND	ND	ND
75-65-0	tert-Butyl Alcohol			mg/Kg	NA	NA	NA	NA	NA	0.011 J
104-51-8	n-Butylbenzene	12	500	mg/Kg	NA	NA	NA	NA	NA	ND
135-98-8	sec-Butylbenzene	11	500	mg/Kg	NA	NA	NA	NA	NA	ND
98-06-6	tert-Butylbenzene	5.9	500	mg/Kg	NA	NA	NA	NA	NA	ND
75-15-0	Carbon Disulfide			mg/Kg	0.0098 J	ND	ND	ND	ND	ND
110-82-7	Cyclohexane			mg/Kg	ND	ND	ND	ND	ND	NA
124-48-1	Dibromochloromethane			mg/Kg	ND	ND	ND	ND	ND	ND
75-35-4	1,1-Dichloroethene	0.33	500	mg/Kg	ND	ND	ND	ND	ND	ND
107-06-2	1,2-Dichloroethane	0.02	30	mg/Kg	ND	ND	ND	ND	ND	ND
10061-01-5	cis-1,3-Dichloropropene			mg/Kg	ND	ND	ND	ND	ND	ND
100-41-4	Ethyl Benzene	1	390	mg/Kg	0.011 J	ND	ND	310	ND	ND
591-78-6	2-Hexanone			mg/Kg	ND	ND	ND	ND	ND	ND
98-82-8	Isopropylbenzene			mg/Kg	0.033	ND	ND	6.7 J	ND	ND
108-10-1	4-Methyl-2-Pentanone			mg/Kg	ND	ND	ND	ND	ND	ND
1634-04-4	Methyl tert-butyl Ether	0.93	500	mg/Kg	ND	ND	ND	ND	ND	ND
108-87-2	Methylcyclohexane			mg/Kg	ND	ND	ND	ND	ND	NA
75-09-2	Methylene Chloride	0.05	500	mg/Kg	ND	ND	ND	ND	ND	0.0019 J
91-20-3	Naphthalene	12	500	mg/Kg	NA	NA	NA	NA	NA	ND
100-42-5	Styrene			mg/Kg	ND	ND	ND	670	0.18 J	ND
79-00-5	1,1,2-Trichloroethane			mg/Kg	ND	ND	ND	ND	ND	ND
79-34-5	1,1,2,2-Tetrachloroethane			mg/Kg	ND	ND	ND	ND	ND	ND
127-18-4	Tetrachloroethene	1.3	150	mg/Kg	ND	ND	ND	ND	ND	ND
108-88-3	Toluene	0.7	500	mg/Kg	0.0038 J	ND	ND	1100	ND	ND
95-63-6	1,2,4-Trimethylbenzene	3.6	190	mg/Kg	NA	NA	NA	NA	NA	ND
108-67-8	1,3,5-Trimethylbenzene	8.4	190	mg/Kg	NA	NA	NA	NA	NA	ND
136777-61-2	m/p-Xylenes	0.26	500	mg/Kg	0.016 J	ND	ND	870	0.17 J	ND
1330-20-7	o-Xylene	0.26	300	mg/Kg	0.012 J	ND	ND	400	0.1 J	ND
	Total VOCs				0.4806	ND	ND	3906.7	0.45	0.0129

- (1) NYSDEC 6 NYCRR Part 375 Environmental Remediation Programs (December 2006)
- (2) -- indicates no cleanup objective or background level is available.
- (3) NA indicates compound was not analyzed for.
- (4) ND indicates compound was not detected.
- (5) J indicates an estimated concentration.
- (6) R indicates a rejected value.
- (7) Shaded values exceed 6 NYCRR Part 375 Unrestricted Soil Cleanup Objectives.
- (8) Bold and boxed values exceed 6 NYCRR Part 375 Restricted Soil Cleanup Objectives for Commercial Use.

Consolidated Edis	son			Sample ID:	SB-46(13-15)	SB-47(15)	SB-47(18)	SB-48(20-21)	SB-48(23)	SB-49(7-9')
W 45th Street				Lab Sample Id:	X2042-03	X2162-01	X2162-02	X2162-03	X2162-04	010700957-3
Validated Soil An	alytical Data	6 NYCRR Part	6 NYCRR Part	Depth:	13-15'	15'	18'	20-21'	23'	7-9'
Detected Compou	and Summary	375 Unrestricted	375 Restricted	Source:	Chemtech	Chemtech	Chemtech	Chemtech	Chemtech	EMSL Analytical
•	•	Use Soil	Soil Cleanup	SDG:	X2042	X2162	X2162	X2162	X2162	10700957
		Cleanup	Objectives	Matrix:	SOIL	SOIL	SOIL	SOIL	SOIL	Soil
		Objectives	Commercial Use		3/23/2006	3/30/2006	3/30/2006	3/30/2006	3/30/2006	2/28/2007
		12/14/2006	12/14/2006	Validated:	5/13/2006	5/12/2006	5/12/2006	5/12/2006	5/12/2006	6/19/2007
CAS NO.	COMPOUND			UNITS:						
	SEMIVOLATILES									
98-86-2	Acetophenone			mg/Kg	ND	ND	ND	ND	ND	NA
92-52-4	1,1-Biphenyl			mg/Kg	ND	ND	ND	46	1.4	NA
117-81-7	Bis(2-ethylhexyl)phthalate			mg/Kg	0.095 J	ND	ND	ND	ND	NA
86-74-8	Carbazole			mg/Kg	ND	ND	ND	1.6 J	ND	NA
132-64-9	Dibenzofuran	7	350	mg/Kg	ND	ND	ND	11 J	0.21 J	NA
105-67-9	2,4-Dimethylphenol			mg/Kg	ND	ND	ND	ND	ND	NA
84-74-2	Di-n-butylphthalate			mg/Kg	ND	ND	ND	ND	ND	NA
117-84-0	Di-n-octyl phthalate			mg/Kg	ND	ND	ND	ND	ND	NA
106-44-5	3+4-Methylphenols	0.33	500	mg/Kg	ND	ND	ND	ND	ND	NA
86-30-6	N-Nitrosodiphenylamine			mg/Kg	ND	ND	ND	ND	ND	NA
108-95-2	Phenol	0.33	500	mg/Kg	ND	ND	ND	ND	ND	NA
	PAHs									
83-32-9	Acenaphthene	20	500	mg/Kg	ND	ND	ND	23	0.62	NA
208-96-8	Acenaphthylene	100	500	mg/Kg	ND	ND	ND	170	4.7	NA
120-12-7	Anthracene	100	500	mg/Kg	0.072 J	ND	ND	70	2.1	NA
120-12-7	Benzo(a)anthracene	1	5.6	mg/Kg	0.38 J	ND	ND	62	2	NA
50-32-8	Benzo(a)pyrene	1	1	mg/Kg	0.29 J	ND	ND	36 J	1.2	NA
205-99-2	Benzo(b)fluoranthene	1	5.6	mg/Kg	0.38	ND	ND	27 J	0.75 J	NA
191-24-2	Benzo(g,h,i)perylene	100	500	mg/Kg	0.072 J	ND	ND	11 J	0.7	NA
207-08-9	Benzo(k)fluoranthene	0.8	56	mg/Kg	0.14 J	ND	ND	13 J	0.34 J	NA
218-01-9	Chrysene	1	56	mg/Kg	0.36 J	ND	ND	60	1.9	NA
53-70-3	Dibenz(a,h)anthracene	0.33	0.56	mg/Kg	ND	ND	ND	5.2 J	0.088 J	NA
206-44-0	Fluoranthene	100	500	mg/Kg	0.82	ND	ND	93	2.7	NA
86-73-7	Fluorene	30	500	mg/Kg	ND	ND	ND	110	2.7	NA
193-39-5	Indeno(1,2,3-cd)pyrene	0.5	5.6	mg/Kg	ND	ND	ND	28 J	0.45 J	NA
91-57-6	2-Methylnaphthalene			mg/Kg	0.39	ND	ND	520	12	NA
91-20-3	Naphthalene	12	500	mg/Kg	ND	0.18 J	0.16 J	1200	25	NA
85-01-8	Phenanthrene	100	500	mg/Kg	0.22 J	ND	ND	240	7.1	NA
129-00-0	Pyrene	100	500	mg/Kg	0.81	ND	ND	140	3.9	NA
	Total PAHs			mg/Kg	3.934	0.18	0.16	2808.2	68.248	
	Total SVOCs			mg/Kg	4.029	0.18	0.16	2866.8	69.858	

- (1) NYSDEC 6 NYCRR Part 375 Environmental Remediation Programs (December 2006)
- (2) -- indicates no cleanup objective or background level is available.
- (3) NA indicates compound was not analyzed for.
- (4) ND indicates compound was not detected.
- (5) J indicates an estimated concentration.
- (6) R indicates a rejected value.
- (7) Shaded values exceed 6 NYCRR Part 375 Unrestricted Soil Cleanup Objectives.
- (8) Bold and boxed values exceed 6 NYCRR Part 375 Restricted Soil Cleanup Objectives for Commercial Use.

Table 3
Remedial Action Work Plan
West 45th Street Operable Unit 1 - Validated Subsurface Soil Analytical Data
Detected Compound Summary

Consolidated E	dison			Sample ID:	SB-46(13-15)	SB-47(15)	SB-47(18)	SB-48(20-21)	SB-48(23)	SB-49(7-9')
W 45th Street				Lab Sample Id:	X2042-03	X2162-01	X2162-02	X2162-03	X2162-04	010700957-3
Validated Soil	Analytical Data	6 NYCRR Part	6 NYCRR Part	Depth:	13-15'	15'	18'	20-21'	23'	7-9'
Detected Comp	ound Summary	375 Unrestricted	375 Restricted	Source:	Chemtech	Chemtech	Chemtech	Chemtech	Chemtech	EMSL Analytical
•	•	Use Soil	Soil Cleanup	SDG:	X2042	X2162	X2162	X2162	X2162	10700957
		Cleanup	Objectives	Matrix:	SOIL	SOIL	SOIL	SOIL	SOIL	Soil
		Objectives	Commercial Use	Sampled:	3/23/2006	3/30/2006	3/30/2006	3/30/2006	3/30/2006	2/28/2007
		12/14/2006	12/14/2006	Validated:	5/13/2006	5/12/2006	5/12/2006	5/12/2006	5/12/2006	6/19/2007
CAS NO.	COMPOUND			UNITS:	1					
	INORGANICS									
7429-90-5	Aluminum			mg/Kg	8000 J	7910 J	7030 J	3880 J	5410 J	NA
7440-36-0	Antimony			mg/Kg	5 J	ND	ND	ND	ND	NA
7440-38-2	Arsenic	13	16	mg/Kg	3.6 J	0.631 J	1.02 J	2.52	0.53 J	NA
7440-39-3	Barium	350	400	mg/Kg	81.4 J	42.8	60	59.4	108	NA
7440-41-7	Beryllium	7.2	590	mg/Kg	0.35 J	0.356 J	0.425 J	0.317 J	0.376 J	NA
7440-43-9	Cadmium	2.5	9.3	mg/Kg	ND	ND	ND	0.135 J	ND	NA
7440-70-2	Calcium			mg/Kg	10200 J	1350 J	1020 J	1130 J	5550 J	NA
7440-47-3	Chromium			mg/Kg	16.4 J	16 J	19.7 J	15.1 J	13.9 J	NA
7440-48-4	Cobalt			mg/Kg	8.2 J	6.74	5.69	2.99 J	5.53	NA
7440-50-8	Copper	50	270	mg/Kg	23.5 J	18.2	15.9	11.7	15.7	NA
7439-89-6	Iron			mg/Kg	16200 J	13300	10700	6990	9980	NA
7439-92-1	Lead	63	1,000	mg/Kg	61.7	7.48	3.91	4.18	5.46	NA
7439-95-4	Magnesium			mg/Kg	3180 J	2540	2650	1430	3370	NA
7439-96-5	Manganese	1,600	10,000	mg/Kg	301 J	290 J	499 J	54.9 J	420 J	NA
7439-97-6	Mercury	0.18	2.8	mg/Kg	0.156 J	0.022	ND	ND	ND	NA
7440-02-0	Nickel	30	310	mg/Kg	13.7 J	13.7	12.5	7.32	12.8	NA
7440-09-7	Potassium			mg/Kg	2390 J	1040	2100	820	2400	NA
7782-49-2	Selenium	3.9	1,500	mg/Kg	1.2	ND	ND	ND	ND	NA
7440-22-4	Silver	2	1,500	mg/Kg	0.57 J	ND	ND	ND	ND	NA
7440-23-5	Sodium			mg/Kg	486 J	227 J	167 J	316 J	284 J	NA
7440-28-0	Thallium			mg/Kg	ND	ND	ND	1.42	ND	NA
7440-62-2	Vanadium			mg/Kg	29.6 J	18.9	24.1	14.3	18.6	NA
7440-66-6	Zinc	109	10,000	mg/Kg	52.3 J	36.8 J	25.9 J	17.6 J	22.7 J	NA
57-12-5	Cyanide	27	27	mg/Kg	ND	ND	ND	ND	ND	NA

- (1) NYSDEC 6 NYCRR Part 375 Environmental Remediation Programs (December 2006)
- (2) -- indicates no cleanup objective or background level is available.
- (3) NA indicates compound was not analyzed for.
- (4) ND indicates compound was not detected.
- (5) J indicates an estimated concentration.
- (6) R indicates a rejected value.
- (7) Shaded values exceed 6 NYCRR Part 375 Unrestricted Soil Cleanup Objectives.
- (8) Bold and boxed values exceed 6 NYCRR Part 375 Restricted Soil Cleanup Objectives for Commercial Use.

Consolidated Ed	ison			Sample ID:	SB-49(17-19')	SB-50(5-7')	SB-50(9-11')	SB-51(12-14')	SB-51(16-18')	SB-52 (12-14)
W 45th Street				Lab Sample Id:	010700957-4	010700914-2	010700914-3	010700897-1	010700897-2	Z1659-01
Validated Soil A	nalytical Data	6 NYCRR Part	6 NYCRR Part	Depth:	17-19'	5-7'	9-11'	12-14'	16-18'	12-14'
Detected Compo	ound Summary	375 Unrestricted	375 Restricted	Source:	EMSL Analytical	Chemtech				
1	,	Use Soil	Soil Cleanup	SDG:	10700957	10700914	10700914	10700897	10700897	Z1659
		Cleanup	Objectives	Matrix:	Soil	Soil	Soil	Soil	Soil	SOIL
		Objectives	Commercial Use	Sampled:	2/28/2007	2/27/2007	2/27/2007	2/26/2007	2/26/2007	2/23/2008
		12/14/2006	12/14/2006	Validated:	6/19/2007	6/18/2007	6/18/2007	6/18/2007	6/18/2007	4/10/2008
CAS NO.	COMPOUND			UNITS:	1					
	VOLATILES									
67-64-1	Acetone	0.05	500	mg/Kg	ND	0.024 J	0.0024 J	ND	ND	ND
71-43-2	Benzene	0.06	44	mg/Kg	ND	ND	ND	ND	ND	0.021 J
75-27-4	Bromodichloromethane			mg/Kg	ND	ND	ND	ND	ND	ND
78-93-3	2-Butanone	0.12	500	mg/Kg	ND	0.0049 J	ND	ND	ND	ND
75-65-0	tert-Butyl Alcohol			mg/Kg	R	R	R	R	0.0099 J	NA
104-51-8	n-Butylbenzene	12	500	mg/Kg	ND	ND	ND	ND	ND	NA
135-98-8	sec-Butylbenzene	11	500	mg/Kg	ND	ND	ND	ND	ND	NA
98-06-6	tert-Butylbenzene	5.9	500	mg/Kg	ND	ND	ND	ND	ND	NA
75-15-0	Carbon Disulfide			mg/Kg	ND	ND	0.0013	ND	ND	ND
110-82-7	Cyclohexane			mg/Kg	NA	NA	NA	NA	NA	ND
124-48-1	Dibromochloromethane			mg/Kg	ND	ND	ND	ND	ND	ND
75-35-4	1,1-Dichloroethene	0.33	500	mg/Kg	ND	ND	ND	ND	ND	ND
107-06-2	1,2-Dichloroethane	0.02	30	mg/Kg	ND	ND	ND	ND	ND	ND
10061-01-5	cis-1,3-Dichloropropene			mg/Kg	ND	ND	ND	ND	ND	ND
100-41-4	Ethyl Benzene	1	390	mg/Kg	ND	ND	ND	ND	ND	0.058
591-78-6	2-Hexanone			mg/Kg	ND	ND	ND	ND	ND	ND
98-82-8	Isopropylbenzene			mg/Kg	ND	ND	ND	ND	ND	ND
108-10-1	4-Methyl-2-Pentanone			mg/Kg	ND	ND	ND	ND	ND	ND
1634-04-4	Methyl tert-butyl Ether	0.93	500	mg/Kg	0.0064	ND	ND	ND	ND	ND
108-87-2	Methylcyclohexane			mg/Kg	NA	NA	NA	NA	NA	ND
75-09-2	Methylene Chloride	0.05	500	mg/Kg	ND	ND	ND	ND	0.0013 J	ND
91-20-3	Naphthalene	12	500	mg/Kg	ND	ND	ND	ND	ND	NA
100-42-5	Styrene			mg/Kg	ND	ND	ND	ND	ND	ND
79-00-5	1,1,2-Trichloroethane			mg/Kg	ND	ND	ND	ND	ND	ND
79-34-5	1,1,2,2-Tetrachloroethane			mg/Kg	ND	ND	ND	ND	ND	ND
127-18-4	Tetrachloroethene	1.3	150	mg/Kg	ND	ND	ND	ND	ND	ND
108-88-3	Toluene	0.7	500	mg/Kg	ND	ND	ND	ND	ND	ND
95-63-6	1,2,4-Trimethylbenzene	3.6	190	mg/Kg	ND	ND	ND	ND	ND	NA
108-67-8	1,3,5-Trimethylbenzene	8.4	190	mg/Kg	ND	ND	ND	ND	ND	NA
136777-61-2	m/p-Xylenes	0.26	500	mg/Kg	ND	ND	ND	ND	ND	0.027 J
1330-20-7	o-Xylene	0.26	300	mg/Kg	ND	ND	ND	ND	ND	0.026 J
	Total VOCs				0.0064	0.0289	0.0037	ND	0.0112	0.132

- (1) NYSDEC 6 NYCRR Part 375 Environmental Remediation Programs (December 2006)
- (2) -- indicates no cleanup objective or background level is available.
- (3) NA indicates compound was not analyzed for.
- (4) ND indicates compound was not detected.
- (5) J indicates an estimated concentration.
- (6) R indicates a rejected value.
- (7) Shaded values exceed 6 NYCRR Part 375 Unrestricted Soil Cleanup Objectives.
- (8) Bold and boxed values exceed 6 NYCRR Part 375 Restricted Soil Cleanup Objectives for Commercial Use.

Consolidated Edis	son			Sample ID:	SB-49(17-19')	SB-50(5-7')	SB-50(9-11')	SB-51(12-14')	SB-51(16-18')	SB-52 (12-14)
W 45th Street				Lab Sample Id:	010700957-4	010700914-2	010700914-3	010700897-1	010700897-2	Z1659-01
Validated Soil An	alytical Data	6 NYCRR Part	6 NYCRR Part	Depth:	17-19'	5-7'	9-11'	12-14'	16-18'	12-14'
Detected Compou	and Summary	375 Unrestricted	375 Restricted	Source:	EMSL Analytical	Chemtech				
		Use Soil	Soil Cleanup	SDG:	10700957	10700914	10700914	10700897	10700897	Z1659
		Cleanup	Objectives	Matrix:	Soil	Soil	Soil	Soil	Soil	SOIL
		Objectives	Commercial Use	Sampled:	2/28/2007	2/27/2007	2/27/2007	2/26/2007	2/26/2007	2/23/2008
		12/14/2006	12/14/2006	Validated:	6/19/2007	6/18/2007	6/18/2007	6/18/2007	6/18/2007	4/10/2008
CAS NO.	COMPOUND			UNITS:						
	SEMIVOLATILES									
98-86-2	Acetophenone			mg/Kg	NA	NA	NA	NA	NA	ND
92-52-4	1,1-Biphenyl			mg/Kg	NA	NA	NA	NA	NA	0.11 J
117-81-7	Bis(2-ethylhexyl)phthalate			mg/Kg	ND	ND	ND	ND	ND	ND
86-74-8	Carbazole			mg/Kg	ND	ND	ND	ND	ND	ND
132-64-9	Dibenzofuran	7	350	mg/Kg	ND	ND	ND	ND	ND	ND
105-67-9	2,4-Dimethylphenol			mg/Kg	ND	ND	ND	ND	ND	ND
84-74-2	Di-n-butylphthalate			mg/Kg	0.2	0.16	0.13	ND	0.021	ND
117-84-0	Di-n-octyl phthalate			mg/Kg	ND	0.071	ND	ND	ND	ND
106-44-5	3+4-Methylphenols	0.33	500	mg/Kg	NA	NA	NA	NA	NA	ND
86-30-6	N-Nitrosodiphenylamine			mg/Kg	ND	ND	ND	ND	ND	ND
108-95-2	Phenol	0.33	500	mg/Kg	ND	ND	ND	ND	ND	ND
	PAHs									
83-32-9	Acenaphthene	20	500	mg/Kg	ND	ND	ND	ND	ND	0.37 J
208-96-8	Acenaphthylene	100	500	mg/Kg	ND	0.015	ND	ND	ND	0.076 J
120-12-7	Anthracene	100	500	mg/Kg	ND	0.019	ND	ND	ND	0.21 J
120-12-7	Benzo(a)anthracene	1	5.6	mg/Kg	ND	0.078	ND	ND	ND	0.17 J
50-32-8	Benzo(a)pyrene	1	1	mg/Kg	ND	0.07	ND	ND	ND	0.11 J
205-99-2	Benzo(b)fluoranthene	1	5.6	mg/Kg	ND	0.061	ND	ND	ND	0.082 J
191-24-2	Benzo(g,h,i)perylene	100	500	mg/Kg	ND	0.058	ND	ND	ND	0.045 J
207-08-9	Benzo(k)fluoranthene	0.8	56	mg/Kg	ND	0.052	ND	ND	ND	ND
218-01-9	Chrysene	1	56	mg/Kg	ND	0.077	ND	ND	ND	0.15 J
53-70-3	Dibenz(a,h)anthracene	0.33	0.56	mg/Kg	ND	0.012	ND	ND	ND	ND
206-44-0	Fluoranthene	100	500	mg/Kg	ND	0.14	ND	0.014	ND	0.26 J
86-73-7	Fluorene	30	500	mg/Kg	ND	ND	ND	ND	ND	0.23 J
193-39-5	Indeno(1,2,3-cd)pyrene	0.5	5.6	mg/Kg	ND	0.045	ND	ND	ND	ND
91-57-6	2-Methylnaphthalene			mg/Kg	ND	ND	ND	ND	ND	0.72
91-20-3	Naphthalene	12	500	mg/Kg	ND	ND	ND	ND	ND	1.3
85-01-8	Phenanthrene	100	500	mg/Kg	ND	0.094	ND	0.015	ND	0.78
129-00-0	Pyrene	100	500	mg/Kg	ND	0.14	ND	0.016	ND	0.34 J
	Total PAHs			mg/Kg	ND	0.861	ND	0.045	ND	4.843
	Total SVOCs			mg/Kg	0.2	1.092	0.13	0.045	0.021	4.953

- (1) NYSDEC 6 NYCRR Part 375 Environmental Remediation Programs (December 2006)
- (2) -- indicates no cleanup objective or background level is available.
- (3) NA indicates compound was not analyzed for.
- (4) ND indicates compound was not detected.
- (5) J indicates an estimated concentration.
- (6) R indicates a rejected value.
- (7) Shaded values exceed 6 NYCRR Part 375 Unrestricted Soil Cleanup Objectives.
- (8) Bold and boxed values exceed 6 NYCRR Part 375 Restricted Soil Cleanup Objectives for Commercial Use.

Table 3
Remedial Action Work Plan
West 45th Street Operable Unit 1 - Validated Subsurface Soil Analytical Data
Detected Compound Summary

Consolidated Edi	son			Sample ID:	SB-49(17-19')	SB-50(5-7')	SB-50(9-11')	SB-51(12-14')	SB-51(16-18')	SB-52 (12-14)
W 45th Street				Lab Sample Id:	010700957-4	010700914-2	010700914-3	010700897-1	010700897-2	Z1659-01
Validated Soil Ar	nalytical Data	6 NYCRR Part	6 NYCRR Part	Depth:	17-19'	5-7'	9-11'	12-14'	16-18'	12-14'
Detected Compo	und Summary	375 Unrestricted	375 Restricted	Source:	EMSL Analytical	Chemtech				
1	Š	Use Soil	Soil Cleanup	SDG:	10700957	10700914	10700914	10700897	10700897	Z1659
		Cleanup	Objectives	Matrix:	Soil	Soil	Soil	Soil	Soil	SOIL
		Objectives	Commercial Use	Sampled:	2/28/2007	2/27/2007	2/27/2007	2/26/2007	2/26/2007	2/23/2008
		12/14/2006	12/14/2006	Validated:	6/19/2007	6/18/2007	6/18/2007	6/18/2007	6/18/2007	4/10/2008
CAS NO.	COMPOUND			UNITS:						
	INORGANICS									
7429-90-5	Aluminum			mg/Kg	4400 J	5900 J	5200 J	5100 J	4900 J	3620
7440-36-0	Antimony			mg/Kg	ND	ND	ND	ND	ND	ND
7440-38-2	Arsenic	13	16	mg/Kg	1.3 J	2.2 J	1.7 J	1.5 J	2.1 J	0.696 J
7440-39-3	Barium	350	400	mg/Kg	49 J	49 J	76 J	44 J	45 J	21.2
7440-41-7	Beryllium	7.2	590	mg/Kg	ND	ND	ND	ND	0.46 J	0.211 J
7440-43-9	Cadmium	2.5	9.3	mg/Kg	ND	ND	ND	ND	ND	ND
7440-70-2	Calcium			mg/Kg	1200 J	15000 J	1300 J	2200 J	3200 J	619
7440-47-3	Chromium			mg/Kg	10 J	12 J	24 J	12 J	18 J	9.14
7440-48-4	Cobalt			mg/Kg	3.9 J	3.2 J	3.9 J	2.8 J	5.5 J	3.4
7440-50-8	Copper	50	270	mg/Kg	7.5 J	110 J	16 J	13 J	13 J	6.25 J
7439-89-6	Iron			mg/Kg	11000 J	11000 J	11000 J	14000 J	20000 J	6320
7439-92-1	Lead	63	1,000	mg/Kg	4.6 J	38 J	3.4 J	29 J	6.3 J	3.19 J
7439-95-4	Magnesium			mg/Kg	1500 J	2400 J	3100 J	1400 J	3500 J	1390
7439-96-5	Manganese	1,600	10,000	mg/Kg	180 J	100 J	160 J	130 J	200 J	336 J
7439-97-6	Mercury	0.18	2.8	mg/Kg	ND	0.09 J	0.023 J	0.19	ND	ND
7440-02-0	Nickel	30	310	mg/Kg	10 J	7.9 J	7.2 J	7.3 J	10 J	9.35
7440-09-7	Potassium			mg/Kg	930 J	820 J	1800 J	550 J	1000 J	609
7782-49-2	Selenium	3.9	1,500	mg/Kg	ND	ND	ND	ND	ND	ND
7440-22-4	Silver	2	1,500	mg/Kg	ND	ND	ND	ND	ND	ND
7440-23-5	Sodium			mg/Kg	ND	ND	ND	330 J	180 J	173
7440-28-0	Thallium			mg/Kg	ND	ND	ND	ND	ND	ND
7440-62-2	Vanadium			mg/Kg	14 J	12 J	19 J	12 J	20 J	9.91 J
7440-66-6	Zinc	109	10,000	mg/Kg	17 J	44 J	17 J	30 J	25 J	13.4 J
57-12-5	Cyanide	27	27	mg/Kg	ND	19	6.5	ND	5.8	ND

- (1) NYSDEC 6 NYCRR Part 375 Environmental Remediation Programs (December 2006)
- (2) -- indicates no cleanup objective or background level is available.
- (3) NA indicates compound was not analyzed for.
- (4) ND indicates compound was not detected.
- (5) J indicates an estimated concentration.
- (6) R indicates a rejected value.
- (7) Shaded values exceed 6 NYCRR Part 375 Unrestricted Soil Cleanup Objectives.
- (8) Bold and boxed values exceed 6 NYCRR Part 375 Restricted Soil Cleanup Objectives for Commercial Use.

Consolidated Edi	ison			Sample ID:	SB-52 (14-16)	SB-53 (15-17)	SB-53 (17-19)	SB-54(7-9)	SB-54(9-11)	SB-56(7-9)
W 45th Street				Lab Sample Id:	Z1659-02	Z1796-01	Z1796-02	Y2489-03	Y2489-04	Y2531-02
Validated Soil Ar	nalytical Data	6 NYCRR Part	6 NYCRR Part	Depth:	14-16'	15-17'	17-19'	7-9'	9-11'	7-9'
Detected Compo	ound Summary	375 Unrestricted	375 Restricted	Source:	Chemtech	Chemtech	Chemtech	Chemtech	Chemtech	Chemtech
		Use Soil	Soil Cleanup	SDG:	Z1659	Z1796	Z1796	Y2489	Y2489	Y2531
		Cleanup	Objectives	Matrix:	SOIL	SOIL	SOIL	SOIL	SOIL	SOIL
		Objectives	Commercial Use	Sampled:	2/23/2008	3/1/2008	3/1/2008	4/26/2007	4/26/2007	4/30/2007
		12/14/2006	12/14/2006	Validated:	4/10/2008	4/11/2008	4/11/2008	6/20/2007	6/20/2007	6/22/2007
CAS NO.	COMPOUND			UNITS:						
	VOLATILES									
67-64-1	Acetone	0.05	500	mg/Kg	ND	ND	ND	0.066 J	0.036 J	0.066 J
71-43-2	Benzene	0.06	44	mg/Kg	ND	ND	ND	ND	ND	ND
75-27-4	Bromodichloromethane			mg/Kg	ND	ND	ND	ND	ND	ND
78-93-3	2-Butanone	0.12	500	mg/Kg	ND	ND	ND	ND	ND	ND
75-65-0	tert-Butyl Alcohol			mg/Kg	NA	NA	NA	NA	NA	NA
104-51-8	n-Butylbenzene	12	500	mg/Kg	NA	NA	NA	NA	NA	NA
135-98-8	sec-Butylbenzene	11	500	mg/Kg	NA	NA	NA	NA	NA	NA
98-06-6	tert-Butylbenzene	5.9	500	mg/Kg	NA	NA	NA	NA	NA	NA
75-15-0	Carbon Disulfide			mg/Kg	ND	ND	ND	ND	ND	ND
110-82-7	Cyclohexane			mg/Kg	ND	ND	ND	ND	ND	ND
124-48-1	Dibromochloromethane			mg/Kg	ND	ND	ND	ND	ND	ND
75-35-4	1,1-Dichloroethene	0.33	500	mg/Kg	ND	ND	ND	ND	ND	ND
107-06-2	1,2-Dichloroethane	0.02	30	mg/Kg	ND	ND	ND	ND	ND	ND
10061-01-5	cis-1,3-Dichloropropene			mg/Kg	ND	ND	ND	ND	ND	ND
100-41-4	Ethyl Benzene	1	390	mg/Kg	0.42	ND	ND	ND	ND	ND
591-78-6	2-Hexanone			mg/Kg	ND	ND	ND	ND	ND	ND
98-82-8	Isopropylbenzene			mg/Kg	0.041	ND	ND	ND	ND	ND
108-10-1	4-Methyl-2-Pentanone			mg/Kg	ND	ND	ND	ND	ND	ND
1634-04-4	Methyl tert-butyl Ether	0.93	500	mg/Kg	ND	ND	ND	ND	ND	ND
108-87-2	Methylcyclohexane			mg/Kg	ND	ND	ND	ND	ND	ND
75-09-2	Methylene Chloride	0.05	500	mg/Kg	ND	ND	ND	ND	ND	ND
91-20-3	Naphthalene	12	500	mg/Kg	NA	NA	NA	NA	NA	NA
100-42-5	Styrene			mg/Kg	ND	ND	ND	ND	ND	ND
79-00-5	1,1,2-Trichloroethane			mg/Kg	ND	ND	ND	ND	ND	ND
79-34-5	1,1,2,2-Tetrachloroethane			mg/Kg	ND	ND	ND	ND	ND	ND
127-18-4	Tetrachloroethene	1.3	150	mg/Kg	ND	ND	ND	ND	ND	ND
108-88-3	Toluene	0.7	500	mg/Kg	ND	ND	ND	ND	ND	ND
95-63-6	1,2,4-Trimethylbenzene	3.6	190	mg/Kg	NA	NA	NA	NA	NA	NA
108-67-8	1,3,5-Trimethylbenzene	8.4	190	mg/Kg	NA	NA	NA	NA	NA	NA
136777-61-2	m/p-Xylenes	0.26	500	mg/Kg	0.3	ND	ND	ND	ND	ND
1330-20-7	o-Xylene	0.26	300	mg/Kg	0.2	ND	ND	ND	ND	ND
	Total VOCs				0.961	ND	ND	0.066	0.036	0.066

- (1) NYSDEC 6 NYCRR Part 375 Environmental Remediation Programs (December 2006)
- (2) -- indicates no cleanup objective or background level is available.
- (3) NA indicates compound was not analyzed for.
- (4) ND indicates compound was not detected.
- (5) J indicates an estimated concentration.
- (6) R indicates a rejected value.
- (7) Shaded values exceed 6 NYCRR Part 375 Unrestricted Soil Cleanup Objectives.
- (8) Bold and boxed values exceed 6 NYCRR Part 375 Restricted Soil Cleanup Objectives for Commercial Use.

Consolidated Ed	lison			Sample ID:	SB-52 (14-16)	SB-53 (15-17)	SB-53 (17-19)	SB-54(7-9)	SB-54(9-11)	SB-56(7-9)
W 45th Street				Lab Sample Id:	Z1659-02	Z1796-01	Z1796-02	Y2489-03	Y2489-04	Y2531-02
Validated Soil A	analytical Data	6 NYCRR Part	6 NYCRR Part	Depth:	14-16'	15-17'	17-19'	7-9'	9-11'	7-9'
Detected Compo	ound Summary	375 Unrestricted	375 Restricted	Source:	Chemtech	Chemtech	Chemtech	Chemtech	Chemtech	Chemtech
		Use Soil	Soil Cleanup	SDG:	Z1659	Z1796	Z1796	Y2489	Y2489	Y2531
		Cleanup	Objectives	Matrix:	SOIL	SOIL	SOIL	SOIL	SOIL	SOIL
		Objectives	Commercial Use	Sampled:	2/23/2008	3/1/2008	3/1/2008	4/26/2007	4/26/2007	4/30/2007
		12/14/2006	12/14/2006	Validated:	4/10/2008	4/11/2008	4/11/2008	6/20/2007	6/20/2007	6/22/2007
CAS NO.	COMPOUND			UNITS:						
	SEMIVOLATILES									
98-86-2	Acetophenone			mg/Kg	ND	ND	ND	NA	NA	NA
92-52-4	1,1-Biphenyl			mg/Kg	5.8	ND	ND	NA	NA	NA
117-81-7	Bis(2-ethylhexyl)phthalate			mg/Kg	ND	ND	ND	NA	NA	NA
86-74-8	Carbazole			mg/Kg	0.077 J	ND	ND	NA	NA	NA
132-64-9	Dibenzofuran	7	350	mg/Kg	0.55	ND	ND	NA	NA	NA
105-67-9	2,4-Dimethylphenol			mg/Kg	ND	ND	ND	NA	NA	NA
84-74-2	Di-n-butylphthalate			mg/Kg	ND	ND	ND	NA	NA	NA
117-84-0	Di-n-octyl phthalate			mg/Kg	ND	ND	ND	NA	NA	NA
106-44-5	3+4-Methylphenols	0.33	500	mg/Kg	ND	ND	ND	NA	NA	NA
86-30-6	N-Nitrosodiphenylamine			mg/Kg	ND	ND	ND	NA	NA	NA
108-95-2	Phenol	0.33	500	mg/Kg	ND	ND	ND	NA	NA	NA
	PAHs									
83-32-9	Acenaphthene	20	500	mg/Kg	19	ND	ND	NA	NA	NA
208-96-8	Acenaphthylene	100	500	mg/Kg	2.7	ND	ND	NA	NA	NA
120-12-7	Anthracene	100	500	mg/Kg	8.9	ND	ND	NA	NA	NA
120-12-7	Benzo(a)anthracene	1	5.6	mg/Kg	6.4	ND	ND	NA	NA	NA
50-32-8	Benzo(a)pyrene	1	1	mg/Kg	4.3	ND	ND	NA	NA	NA
205-99-2	Benzo(b)fluoranthene	1	5.6	mg/Kg	3.5	ND	ND	NA	NA	NA
191-24-2	Benzo(g,h,i)perylene	100	500	mg/Kg	1.9	ND	ND	NA	NA	NA
207-08-9	Benzo(k)fluoranthene	0.8	56	mg/Kg	1.1	ND	ND	NA	NA	NA
218-01-9	Chrysene	1	56	mg/Kg	5.7	ND	ND	NA	NA	NA
53-70-3	Dibenz(a,h)anthracene	0.33	0.56	mg/Kg	0.57	ND	ND	NA	NA	NA
206-44-0	Fluoranthene	100	500	mg/Kg	10	ND	ND	NA	NA	NA
86-73-7	Fluorene	30	500	mg/Kg	9.8	ND	ND	NA	NA	NA
193-39-5	Indeno(1,2,3-cd)pyrene	0.5	5.6	mg/Kg	1.6	ND	ND	NA	NA	NA
91-57-6	2-Methylnaphthalene			mg/Kg	51	ND	ND	NA	NA	NA
91-20-3	Naphthalene	12	500	mg/Kg	130	ND	ND	NA	NA	NA
85-01-8	Phenanthrene	100	500	mg/Kg	29	ND	ND	NA	NA	NA
129-00-0	Pyrene	100	500	mg/Kg	14	ND	ND	NA	NA	NA
	Total PAHs			mg/Kg	299.47	ND	ND			
	Total SVOCs			mg/Kg	305.897	ND	ND			

- (1) NYSDEC 6 NYCRR Part 375 Environmental Remediation Programs (December 2006)
- (2) -- indicates no cleanup objective or background level is available.
- (3) NA indicates compound was not analyzed for.
- (4) ND indicates compound was not detected.
- (5) J indicates an estimated concentration.
- (6) R indicates a rejected value.
- (7) Shaded values exceed 6 NYCRR Part 375 Unrestricted Soil Cleanup Objectives.
- (8) Bold and boxed values exceed 6 NYCRR Part 375 Restricted Soil Cleanup Objectives for Commercial Use.

Table 3
Remedial Action Work Plan
West 45th Street Operable Unit 1 - Validated Subsurface Soil Analytical Data
Detected Compound Summary

Consolidated Ed	ison			Sample ID:	SB-52 (14-16)	SB-53 (15-17)	SB-53 (17-19)	SB-54(7-9)	SB-54(9-11)	SB-56(7-9)
W 45th Street				Lab Sample Id:	Z1659-02	Z1796-01	Z1796-02	Y2489-03	Y2489-04	Y2531-02
Validated Soil A	nalytical Data	6 NYCRR Part	6 NYCRR Part	Depth:	14-16'	15-17'	17-19'	7-9'	9-11'	7-9'
Detected Compo	ound Summary	375 Unrestricted	375 Restricted	Source:	Chemtech	Chemtech	Chemtech	Chemtech	Chemtech	Chemtech
	•	Use Soil	Soil Cleanup	SDG:	Z1659	Z1796	Z1796	Y2489	Y2489	Y2531
		Cleanup	Objectives	Matrix:	SOIL	SOIL	SOIL	SOIL	SOIL	SOIL
		Objectives	Commercial Use	Sampled:	2/23/2008	3/1/2008	3/1/2008	4/26/2007	4/26/2007	4/30/2007
		12/14/2006	12/14/2006	Validated:	4/10/2008	4/11/2008	4/11/2008	6/20/2007	6/20/2007	6/22/2007
CAS NO.	COMPOUND			UNITS:						
	INORGANICS									
7429-90-5	Aluminum			mg/Kg	3090	6030	5920	NA	NA	NA
7440-36-0	Antimony			mg/Kg	ND	0.49 J	1.1 J	NA	NA	NA
7440-38-2	Arsenic	13	16	mg/Kg	1.03	ND	0.45 J	NA	NA	NA
7440-39-3	Barium	350	400	mg/Kg	20.7	54.4	81.1	NA	NA	NA
7440-41-7	Beryllium	7.2	590	mg/Kg	0.173 J	0.44	0.44	NA	NA	NA
7440-43-9	Cadmium	2.5	9.3	mg/Kg	ND	ND	ND	NA	NA	NA
7440-70-2	Calcium			mg/Kg	670	785 J	1440 J	NA	NA	NA
7440-47-3	Chromium			mg/Kg	6.48	19.3 J	15.6 J	NA	NA	NA
7440-48-4	Cobalt			mg/Kg	2.57	4.2 J	7 J	NA	NA	NA
7440-50-8	Copper	50	270	mg/Kg	6.35 J	40.9	49.5	NA	NA	NA
7439-89-6	Iron			mg/Kg	5240	10900 J	14000 J	NA	NA	NA
7439-92-1	Lead	63	1,000	mg/Kg	2.59 J	4.8 J	5.6 J	NA	NA	NA
7439-95-4	Magnesium			mg/Kg	1110	2090 J	2520 J	NA	NA	NA
7439-96-5	Manganese	1,600	10,000	mg/Kg	345 J	110 J	522 J	NA	NA	NA
7439-97-6	Mercury	0.18	2.8	mg/Kg	ND	ND	0.005 J	NA	NA	NA
7440-02-0	Nickel	30	310	mg/Kg	8.15	11.3 J	15.9 J	NA	NA	NA
7440-09-7	Potassium			mg/Kg	607	1350	1580	NA	NA	NA
7782-49-2	Selenium	3.9	1,500	mg/Kg	ND	0.53 J	ND	NA	NA	NA
7440-22-4	Silver	2	1,500	mg/Kg	ND	ND	ND	NA	NA	NA
7440-23-5	Sodium			mg/Kg	178	346 J	325 J	NA	NA	NA
7440-28-0	Thallium			mg/Kg	ND	ND	ND	NA	NA	NA
7440-62-2	Vanadium			mg/Kg	7.85 J	20.8	23.6	NA	NA	NA
7440-66-6	Zinc	109	10,000	mg/Kg	11.6 J	19.8 J	28.1 J	NA	NA	NA
57-12-5	Cyanide	27	27	mg/Kg	ND	ND	ND	NA	NA	NA

- (1) NYSDEC 6 NYCRR Part 375 Environmental Remediation Programs (December 2006)
- (2) -- indicates no cleanup objective or background level is available.
- (3) NA indicates compound was not analyzed for.
- (4) ND indicates compound was not detected.
- (5) J indicates an estimated concentration.
- (6) R indicates a rejected value.
- (7) Shaded values exceed 6 NYCRR Part 375 Unrestricted Soil Cleanup Objectives.
- (8) Bold and boxed values exceed 6 NYCRR Part 375 Restricted Soil Cleanup Objectives for Commercial Use.

Consolidated Ed	ison			Sample ID:	SB-57(7-9)	SB-57(11-13)	SB-58(7-9)	SB-58(11-13)	TP-2(3-7)	TP-2(7)
W 45th Street				Lab Sample Id:	Y2531-06	Y2531-07	Y2633-08	Y2633-09	X1647-09	X1647-08
Validated Soil A	nalytical Data	6 NYCRR Part	6 NYCRR Part	Depth:	7-9'	11-13'	7-9'	11-13'	3-7'	7'
Detected Compo	ound Summary	375 Unrestricted	375 Restricted	Source:	Chemtech	Chemtech	Chemtech	Chemtech	Chemtech	Chemtech
	•	Use Soil	Soil Cleanup	SDG:	Y2531	Y2531	Y2633	Y2633	X1647	X1647
		Cleanup	Objectives	Matrix:	SOIL	SOIL	SOIL	SOIL	SOIL	SOIL
		Objectives			5/1/2007	5/1/2007	5/8/2007	5/8/2007	2/25/2006	2/25/2006
		12/14/2006	12/14/2006	Validated:	6/22/2007	6/22/2007	6/24/2007	6/24/2007	5/3/2006	5/3/2006
CAS NO.	COMPOUND			UNITS:						
	VOLATILES									
67-64-1	Acetone	0.05	500	mg/Kg	ND	ND	ND	ND	ND	ND
71-43-2	Benzene	0.06	44	mg/Kg	ND	ND	ND	ND	ND	ND
75-27-4	Bromodichloromethane			mg/Kg	ND	ND	ND	ND	ND	ND
78-93-3	2-Butanone	0.12	500	mg/Kg	ND	ND	ND	ND	ND	ND
75-65-0	tert-Butyl Alcohol			mg/Kg	NA	NA	NA	NA	NA	NA
104-51-8	n-Butylbenzene	12	500	mg/Kg	NA	NA	NA	NA	NA	NA
135-98-8	sec-Butylbenzene	11	500	mg/Kg	NA	NA	NA	NA	NA	NA
98-06-6	tert-Butylbenzene	5.9	500	mg/Kg	NA	NA	NA	NA	NA	NA
75-15-0	Carbon Disulfide			mg/Kg	0.023 J	0.023 J	ND	ND	ND	ND
110-82-7	Cyclohexane			mg/Kg	ND	ND	ND	ND	ND	ND
124-48-1	Dibromochloromethane			mg/Kg	ND	ND	ND	ND	ND	ND
75-35-4	1,1-Dichloroethene	0.33	500	mg/Kg	ND	ND	ND	ND	ND	ND
107-06-2	1,2-Dichloroethane	0.02	30	mg/Kg	ND	ND	ND	ND	ND	ND
10061-01-5	cis-1,3-Dichloropropene			mg/Kg	ND	ND	ND	ND	ND	ND
100-41-4	Ethyl Benzene	1	390	mg/Kg	ND	ND	ND	ND	ND	ND
591-78-6	2-Hexanone			mg/Kg	ND	ND	ND	ND	ND	ND
98-82-8	Isopropylbenzene			mg/Kg	ND	ND	ND	ND	ND	ND
108-10-1	4-Methyl-2-Pentanone			mg/Kg	ND	ND	ND	ND	ND	ND
1634-04-4	Methyl tert-butyl Ether	0.93	500	mg/Kg	ND	ND	ND	ND	ND	ND
108-87-2	Methylcyclohexane			mg/Kg	ND	ND	ND	ND	ND	ND
75-09-2	Methylene Chloride	0.05	500	mg/Kg	ND	ND	ND	ND	ND	ND
91-20-3	Naphthalene	12	500	mg/Kg	NA	NA	NA	NA	NA	NA
100-42-5	Styrene			mg/Kg	ND	ND	ND	ND	ND	ND
79-00-5	1,1,2-Trichloroethane			mg/Kg	ND	ND	ND	ND	ND	ND
79-34-5	1,1,2,2-Tetrachloroethane			mg/Kg	ND	ND	ND	ND	ND	ND
127-18-4	Tetrachloroethene	1.3	150	mg/Kg	ND	ND	ND	ND	ND	ND
108-88-3	Toluene	0.7	500	mg/Kg	ND	ND	ND	ND	ND	ND
95-63-6	1,2,4-Trimethylbenzene	3.6	190	mg/Kg	NA	NA	NA	NA	NA	NA
108-67-8	1,3,5-Trimethylbenzene	8.4	190	mg/Kg	NA	NA	NA	NA	NA	NA
136777-61-2	m/p-Xylenes	0.26	500	mg/Kg	ND	ND	ND	ND	ND	ND
1330-20-7	o-Xylene	0.26	300	mg/Kg	ND	ND	ND	ND	ND	ND
	Total VOCs				0.023	0.023	ND	ND	ND	ND

- (1) NYSDEC 6 NYCRR Part 375 Environmental Remediation Programs (December 2006)
- (2) -- indicates no cleanup objective or background level is available.
- (3) NA indicates compound was not analyzed for.
- (4) ND indicates compound was not detected.
- (5) J indicates an estimated concentration.
- (6) R indicates a rejected value.
- (7) Shaded values exceed 6 NYCRR Part 375 Unrestricted Soil Cleanup Objectives.
- (8) Bold and boxed values exceed 6 NYCRR Part 375 Restricted Soil Cleanup Objectives for Commercial Use.

Consolidated Edi	ison			Sample ID:	SB-57(7-9)	SB-57(11-13)	SB-58(7-9)	SB-58(11-13)	TP-2(3-7)	TP-2(7)
W 45th Street				Lab Sample Id:	Y2531-06	Y2531-07	Y2633-08	Y2633-09	X1647-09	X1647-08
Validated Soil Ar	nalytical Data	6 NYCRR Part	6 NYCRR Part	Depth:	7-9'	11-13'	7-9'	11-13'	3-7'	7'
Detected Compo	ound Summary	375 Unrestricted	375 Restricted	Source:	Chemtech	Chemtech	Chemtech	Chemtech	Chemtech	Chemtech
		Use Soil	Soil Cleanup	SDG:	Y2531	Y2531	Y2633	Y2633	X1647	X1647
		Cleanup	Objectives	Matrix:	SOIL	SOIL	SOIL	SOIL	SOIL	SOIL
		Objectives	Commercial Use	Sampled:	5/1/2007	5/1/2007	5/8/2007	5/8/2007	2/25/2006	2/25/2006
		12/14/2006	12/14/2006	Validated:	6/22/2007	6/22/2007	6/24/2007	6/24/2007	5/3/2006	5/3/2006
CAS NO.	COMPOUND			UNITS:						
	SEMIVOLATILES									
98-86-2	Acetophenone			mg/Kg	ND	ND	ND	ND	ND	ND
92-52-4	1,1-Biphenyl			mg/Kg	ND	ND	ND	ND	ND	ND
117-81-7	Bis(2-ethylhexyl)phthalate			mg/Kg	ND	ND	0.35 J	ND	ND	ND
86-74-8	Carbazole			mg/Kg	ND	ND	ND	ND	ND	ND
132-64-9	Dibenzofuran	7	350	mg/Kg	ND	ND	ND	ND	ND	0.059 J
105-67-9	2,4-Dimethylphenol			mg/Kg	ND	ND	ND	ND	ND	ND
84-74-2	Di-n-butylphthalate			mg/Kg	ND	ND	ND	ND	ND	ND
117-84-0	Di-n-octyl phthalate			mg/Kg	ND	ND	ND	ND	ND	ND
106-44-5	3+4-Methylphenols	0.33	500	mg/Kg	ND	ND	ND	ND	ND	ND
86-30-6	N-Nitrosodiphenylamine			mg/Kg	ND	ND	ND	ND	ND	ND
108-95-2	Phenol	0.33	500	mg/Kg	ND	ND	ND	ND	ND	ND
	PAHs									
83-32-9	Acenaphthene	20	500	mg/Kg	ND	ND	ND	ND	ND	0.069 J
208-96-8	Acenaphthylene	100	500	mg/Kg	ND	ND	ND	ND	0.06 J	0.083 J
120-12-7	Anthracene	100	500	mg/Kg	ND	ND	ND	ND	0.13 J	0.23 J
120-12-7	Benzo(a)anthracene	1	5.6	mg/Kg	ND	ND	ND	ND	0.58	0.95
50-32-8	Benzo(a)pyrene	1	1	mg/Kg	ND	ND	ND	ND	0.63	0.96
205-99-2	Benzo(b)fluoranthene	1	5.6	mg/Kg	0.075 J	ND	ND	ND	0.95	1.3
191-24-2	Benzo(g,h,i)perylene	100	500	mg/Kg	ND	ND	ND	ND	0.14 J	0.17 J
207-08-9	Benzo(k)fluoranthene	0.8	56	mg/Kg	ND	ND	ND	ND	0.34 J	0.57
218-01-9	Chrysene	1	56	mg/Kg	ND	ND	ND	ND	0.6	0.98
53-70-3	Dibenz(a,h)anthracene	0.33	0.56	mg/Kg	ND	ND	ND	ND	ND	ND
206-44-0	Fluoranthene	100	500	mg/Kg	ND	ND	ND	ND	1.2 J	1.6 J
86-73-7	Fluorene	30	500	mg/Kg	ND	ND	ND	ND	ND	0.077 J
193-39-5	Indeno(1,2,3-cd)pyrene	0.5	5.6	mg/Kg	ND	ND	ND	ND	0.15 J	0.24 J
91-57-6	2-Methylnaphthalene			mg/Kg	ND	ND	0.17 J	ND	ND	0.082 J
91-20-3	Naphthalene	12	500	mg/Kg	ND	ND	ND	ND	ND	0.2 J
85-01-8	Phenanthrene	100	500	mg/Kg	ND	ND	0.14 J	ND	0.56	1.1
129-00-0	Pyrene	100	500	mg/Kg	0.13 J	ND	ND	ND	1.1	1.7
	Total PAHs			mg/Kg	0.205	ND	0.31	ND	6.44	10.311
	Total SVOCs			mg/Kg	0.205	ND	0.66	ND	6.44	10.37

- (1) NYSDEC 6 NYCRR Part 375 Environmental Remediation Programs (December 2006)
- (2) -- indicates no cleanup objective or background level is available.
- (3) NA indicates compound was not analyzed for.
- (4) ND indicates compound was not detected.
- (5) J indicates an estimated concentration.
- (6) R indicates a rejected value.
- (7) Shaded values exceed 6 NYCRR Part 375 Unrestricted Soil Cleanup Objectives.
- (8) Bold and boxed values exceed 6 NYCRR Part 375 Restricted Soil Cleanup Objectives for Commercial Use.

Table 3
Remedial Action Work Plan
West 45th Street Operable Unit 1 - Validated Subsurface Soil Analytical Data
Detected Compound Summary

Consolidated Ed	ison			Sample ID:	SB-57(7-9)	SB-57(11-13)	SB-58(7-9)	SB-58(11-13)	TP-2(3-7)	TP-2(7)
W 45th Street				Lab Sample Id:	Y2531-06	Y2531-07	Y2633-08	Y2633-09	X1647-09	X1647-08
Validated Soil A	nalytical Data	6 NYCRR Part	6 NYCRR Part	Depth:	7-9'	11-13'	7-9'	11-13'	3-7'	7'
Detected Compo	ound Summary	375 Unrestricted	375 Restricted	Source:	Chemtech	Chemtech	Chemtech	Chemtech	Chemtech	Chemtech
	•	Use Soil	Soil Cleanup	SDG:	Y2531	Y2531	Y2633	Y2633	X1647	X1647
		Cleanup	Objectives	Matrix:	SOIL	SOIL	SOIL	SOIL	SOIL	SOIL
		Objectives	Commercial Use	Sampled:	5/1/2007	5/1/2007	5/8/2007	5/8/2007	2/25/2006	2/25/2006
		12/14/2006	12/14/2006	Validated:	6/22/2007	6/22/2007	6/24/2007	6/24/2007	5/3/2006	5/3/2006
CAS NO.	COMPOUND			UNITS:						
	INORGANICS									
7429-90-5	Aluminum			mg/Kg	10100	11500	12600	28200	9070	9470
7440-36-0	Antimony			mg/Kg	ND	ND	ND	ND	R	2.25 J
7440-38-2	Arsenic	13	16	mg/Kg	9.36	27.2	2.86	0.4 J	4.13	3.36
7440-39-3	Barium	350	400	mg/Kg	166	376	179 J	245 J	143	128
7440-41-7	Beryllium	7.2	590	mg/Kg	0.538 J	0.654	0.376	0.504	0.429 J	0.411 J
7440-43-9	Cadmium	2.5	9.3	mg/Kg	2.96	3.65	ND	0.584	0.534 J	0.559
7440-70-2	Calcium			mg/Kg	14800	1700	2720	2390	10900	12000
7440-47-3	Chromium			mg/Kg	80.3	133	27.2 J	56 J	17.9	17.9
7440-48-4	Cobalt			mg/Kg	10.1	8.91	12.6	27.6	10.2 J	9.75 J
7440-50-8	Copper	50	270	mg/Kg	97.3 J	398 J	33.9	76.7	67.7	55.1
7439-89-6	Iron			mg/Kg	23900	17600	23300	54100	15600	14600
7439-92-1	Lead	63	1,000	mg/Kg	157	568	46.5	13	148	317
7439-95-4	Magnesium			mg/Kg	5610	5190	4840	11100	4850	5310
7439-96-5	Manganese	1,600	10,000	mg/Kg	330	195	372	615	280	208
7439-97-6	Mercury	0.18	2.8	mg/Kg	1.3 J	3.2 J	0.079	0.02	1.1 J	0.923 J
7440-02-0	Nickel	30	310	mg/Kg	22.8	36.6	19.1	28.4	21.8 J	21 J
7440-09-7	Potassium			mg/Kg	4660	4010	4150	8540	4920 J	4720 J
7782-49-2	Selenium	3.9	1,500	mg/Kg	0.682 J	3.63	ND	ND	ND	ND
7440-22-4	Silver	2	1,500	mg/Kg	21.9	83.3	ND	ND	ND	ND
7440-23-5	Sodium			mg/Kg	1260	3500	385 J	957 J	636 J	602 J
7440-28-0	Thallium			mg/Kg	ND	ND	ND	ND	0.829 J	ND
7440-62-2	Vanadium			mg/Kg	48.6	48.5	50.2	157	28.8	26.3
7440-66-6	Zinc	109	10,000	mg/Kg	209	763	62.5	105	175 J	150 J
57-12-5	Cyanide	27	27	mg/Kg	ND	ND	ND	0.617	ND	ND

- (1) NYSDEC 6 NYCRR Part 375 Environmental Remediation Programs (December 2006)
- (2) -- indicates no cleanup objective or background level is available.
- (3) NA indicates compound was not analyzed for.
- (4) ND indicates compound was not detected.
- (5) J indicates an estimated concentration.
- (6) R indicates a rejected value.
- (7) Shaded values exceed 6 NYCRR Part 375 Unrestricted Soil Cleanup Objectives.
- (8) Bold and boxed values exceed 6 NYCRR Part 375 Restricted Soil Cleanup Objectives for Commercial Use.

Consolidated Ed	lison			Sample ID:	TP-3(5-10)	TP-3(10)
W 45th Street				Lab Sample Id:	X1647-07	X1647-06
Validated Soil A	analytical Data	6 NYCRR Part	6 NYCRR Part	Depth:	5-10'	10'
Detected Compo		375 Unrestricted	375 Restricted	Source:	Chemtech	Chemtech
1	•	Use Soil	Soil Cleanup	SDG:	X1647	X1647
		Cleanup	Objectives	Matrix:	SOIL	SOIL
		Objectives	Commercial Use	Sampled:	2/24/2006	2/24/2006
		12/14/2006	12/14/2006	Validated:	5/3/2006	5/3/2006
CAS NO.	COMPOUND			UNITS:		
	VOLATILES					
67-64-1	Acetone	0.05	500	mg/Kg	ND	ND
71-43-2	Benzene	0.06	44	mg/Kg	ND	0.0028 J
75-27-4	Bromodichloromethane			mg/Kg	ND	ND
78-93-3	2-Butanone	0.12	500	mg/Kg	ND	ND
75-65-0	tert-Butyl Alcohol			mg/Kg	NA	NA
104-51-8	n-Butylbenzene	12	500	mg/Kg	NA	NA
135-98-8	sec-Butylbenzene	11	500	mg/Kg	NA	NA
98-06-6	tert-Butylbenzene	5.9	500	mg/Kg	NA	NA
75-15-0	Carbon Disulfide			mg/Kg	ND	ND
110-82-7	Cyclohexane			mg/Kg	ND	ND
124-48-1	Dibromochloromethane			mg/Kg	ND	ND
75-35-4	1,1-Dichloroethene	0.33	500	mg/Kg	ND	ND
107-06-2	1,2-Dichloroethane	0.02	30	mg/Kg	ND	ND
10061-01-5	cis-1,3-Dichloropropene			mg/Kg	ND	ND
100-41-4	Ethyl Benzene	1	390	mg/Kg	ND	ND
591-78-6	2-Hexanone			mg/Kg	ND	ND
98-82-8	Isopropylbenzene			mg/Kg	ND	ND
108-10-1	4-Methyl-2-Pentanone			mg/Kg	ND	ND
1634-04-4	Methyl tert-butyl Ether	0.93	500	mg/Kg	ND	ND
108-87-2	Methylcyclohexane			mg/Kg	ND	ND
75-09-2	Methylene Chloride	0.05	500	mg/Kg	ND	ND
91-20-3	Naphthalene	12	500	mg/Kg	NA	NA
100-42-5	Styrene			mg/Kg	ND	ND
79-00-5	1,1,2-Trichloroethane			mg/Kg	ND	ND
79-34-5	1,1,2,2-Tetrachloroethane			mg/Kg	ND	ND
127-18-4	Tetrachloroethene	1.3	150	mg/Kg	ND	ND
108-88-3	Toluene	0.7	500	mg/Kg	ND	ND
95-63-6	1,2,4-Trimethylbenzene	3.6	190	mg/Kg	NA	NA
108-67-8	1,3,5-Trimethylbenzene	8.4	190	mg/Kg	NA	NA
136777-61-2	m/p-Xylenes	0.26	500	mg/Kg	ND	ND
1330-20-7	o-Xylene	0.26	300	mg/Kg	ND	ND
	Total VOCs				ND	0.0028

- (1) NYSDEC 6 NYCRR Part 375 Environmental Remediation Programs (December 2006)
- (2) -- indicates no cleanup objective or background level is available.
- (3) NA indicates compound was not analyzed for.
- (4) ND indicates compound was not detected.
- (5) J indicates an estimated concentration.
- (6) R indicates a rejected value.
- (7) Shaded values exceed 6 NYCRR Part 375 Unrestricted Soil Cleanup Objectives.
- (8) Bold and boxed values exceed 6 NYCRR Part 375 Restricted Soil Cleanup Objectives for Commercial Use.

Consolidated E	Edison			Sample ID:	TP-3(5-10)	TP-3(10)
W 45th Street				Lab Sample Id:	X1647-07	X1647-06
Validated Soil	Analytical Data	6 NYCRR Part	6 NYCRR Part	Depth:	5-10'	10'
	oound Summary	375 Unrestricted	375 Restricted	Source:	Chemtech	Chemtech
•		Use Soil	Soil Cleanup	SDG:	X1647	X1647
		Cleanup	Objectives	Matrix:	SOIL	SOIL
		Objectives	Commercial Use	Sampled:	2/24/2006	2/24/2006
		12/14/2006	12/14/2006	Validated:	5/3/2006	5/3/2006
CAS NO.	COMPOUND			UNITS:		
	SEMIVOLATILES					
98-86-2	Acetophenone			mg/Kg	ND	ND
92-52-4	1,1-Biphenyl			mg/Kg	ND	ND
117-81-7	Bis(2-ethylhexyl)phthalate			mg/Kg	ND	ND
86-74-8	Carbazole			mg/Kg	ND	ND
132-64-9	Dibenzofuran	7	350	mg/Kg	ND	ND
105-67-9	2,4-Dimethylphenol			mg/Kg	ND	ND
84-74-2	Di-n-butylphthalate			mg/Kg	ND	ND
117-84-0	Di-n-octyl phthalate			mg/Kg	ND	ND
106-44-5	3+4-Methylphenols	0.33	500	mg/Kg	ND	ND
86-30-6	N-Nitrosodiphenylamine			mg/Kg	ND	ND
108-95-2	Phenol	0.33	500	mg/Kg	ND	ND
	PAHs					
83-32-9	Acenaphthene	20	500	mg/Kg	ND	ND
208-96-8	Acenaphthylene	100	500	mg/Kg	ND	ND
120-12-7	Anthracene	100	500	mg/Kg	ND	0.11 J
120-12-7	Benzo(a)anthracene	1	5.6	mg/Kg	0.096 J	0.2 J
50-32-8	Benzo(a)pyrene	1	1	mg/Kg	0.12 J	0.19 J
205-99-2	Benzo(b)fluoranthene	1	5.6	mg/Kg	0.15 J	0.2 J
191-24-2	Benzo(g,h,i)perylene	100	500	mg/Kg	0.065 J	0.085 J
207-08-9	Benzo(k)fluoranthene	0.8	56	mg/Kg	ND	ND
218-01-9	Chrysene	1	56	mg/Kg	0.16 J	0.21 J
53-70-3	Dibenz(a,h)anthracene	0.33	0.56	mg/Kg	ND	ND
206-44-0	Fluoranthene	100	500	mg/Kg	0.1 J	0.27 J
86-73-7	Fluorene	30	500	mg/Kg	ND	ND
193-39-5	Indeno(1,2,3-cd)pyrene	0.5	5.6	mg/Kg	0.26 J	0.28 J
91-57-6	2-Methylnaphthalene			mg/Kg	ND	ND
91-20-3	Naphthalene	12	500	mg/Kg	0.069 J	ND
85-01-8	Phenanthrene	100	500	mg/Kg	0.091 J	0.4
129-00-0	Pyrene	100	500	mg/Kg	0.21 J	0.52
	Total PAHs			mg/Kg	1.321	2.465
	Total SVOCs			mg/Kg	1.321	2.465

- (1) NYSDEC 6 NYCRR Part 375 Environmental Remediation Programs (December 2006)
- (2) -- indicates no cleanup objective or background level is available.
- (3) NA indicates compound was not analyzed for.
- (4) ND indicates compound was not detected.
- (5) J indicates an estimated concentration.
- (6) R indicates a rejected value.
- (7) Shaded values exceed 6 NYCRR Part 375 Unrestricted Soil Cleanup Objectives.
- (8) Bold and boxed values exceed 6 NYCRR Part 375 Restricted Soil Cleanup Objectives for Commercial Use.

Table 3
Remedial Action Work Plan
West 45th Street Operable Unit 1 - Validated Subsurface Soil Analytical Data
Detected Compound Summary

Consolidated E	dison			Sample ID:	TP-3(5-10)	TP-3(10)
W 45th Street				Lab Sample Id:	X1647-07	X1647-06
Validated Soil A	Analytical Data	6 NYCRR Part	6 NYCRR Part	Depth:	5-10'	10'
Detected Comp	ound Summary	375 Unrestricted	375 Restricted	Source:	Chemtech	Chemtech
-	•	Use Soil	Soil Cleanup	SDG:	X1647	X1647
		Cleanup	Objectives	Matrix:	SOIL	SOIL
		Objectives	Commercial Use	Sampled:	2/24/2006	2/24/2006
		12/14/2006	12/14/2006	Validated:	5/3/2006	5/3/2006
CAS NO.	COMPOUND			UNITS:		
	INORGANICS					
7429-90-5	Aluminum			mg/Kg	20200	22700
7440-36-0	Antimony			mg/Kg	8.37 J	10.5 J
7440-38-2	Arsenic	13	16	mg/Kg	2.5	1.32
7440-39-3	Barium	350	400	mg/Kg	316	317
7440-41-7	Beryllium	7.2	590	mg/Kg	0.751	0.821
7440-43-9	Cadmium	2.5	9.3	mg/Kg	0.618	0.265 J
7440-70-2	Calcium			mg/Kg	3070	3520
7440-47-3	Chromium			mg/Kg	51	58.7
7440-48-4	Cobalt			mg/Kg	23.8 J	23.1 J
7440-50-8	Copper	50	270	mg/Kg	53.1	67.3
7439-89-6	Iron			mg/Kg	28300	28800
7439-92-1	Lead	63	1,000	mg/Kg	175	23.7
7439-95-4	Magnesium			mg/Kg	14100	16600
7439-96-5	Manganese	1,600	10,000	mg/Kg	562	411
7439-97-6	Mercury	0.18	2.8	mg/Kg	0.623 J	0.826 J
7440-02-0	Nickel	30	310	mg/Kg	43.7 J	44.4 J
7440-09-7	Potassium			mg/Kg	13800 J	13900 J
7782-49-2	Selenium	3.9	1,500	mg/Kg	ND	ND
7440-22-4	Silver	2	1,500	mg/Kg	ND	ND
7440-23-5	Sodium			mg/Kg	990 J	777 J
7440-28-0	Thallium			mg/Kg	0.645 J	0.697 J
7440-62-2	Vanadium			mg/Kg	61.4	70.1
7440-66-6	Zinc	109	10,000	mg/Kg	240 J	105 J
57-12-5	Cyanide	27	27	mg/Kg	0.713	ND

- (1) NYSDEC 6 NYCRR Part 375 Environmental Remediation Programs (December 2006)
- (2) -- indicates no cleanup objective or background level is available.
- (3) NA indicates compound was not analyzed for.
- (4) ND indicates compound was not detected.
- (5) J indicates an estimated concentration.
- (6) R indicates a rejected value.
- (7) Shaded values exceed 6 NYCRR Part 375 Unrestricted Soil Cleanup Objectives.
- (8) Bold and boxed values exceed 6 NYCRR Part 375 Restricted Soil Cleanup Objectives for Commercial Use.

Consolidated E	Edison	NYSDEC	Sample ID:	MW- 2	MW- 5	MW- 7	MW-8	MW- 9	MW-10
W 45th Street		Class GA	Lab Sample Id:	Y2831-02	Y2831-01	Y2690-04	Y2831-06	Y2831-05	Y2690-01
Validated Grou	ındwater Analytical Data	Groundwater	Source:	Chemtech	Chemtech	Chemtech	Chemtech	Chemtech	Chemtech
Detected Comp	oound Summary	Standards/Guidance	SDG:	Y2831	Y2831	Y2690	Y2831	Y2831	Y2690
		Values (1)	Matrix:	WATER	WATER	WATER	WATER	WATER	WATER
			Sampled:	5/22/2007	5/22/2007	5/10/2007	5/22/2007	5/22/2007	5/10/2007
			Validated:	6/26/2007	6/26/2007	6/25/2007	6/26/2007	6/26/2007	6/25/2007
CAS NO.	COMPOUND		UNITS:						
	VOLATILES								
67-64-1	Acetone	50 (G)	ug/L	ND	36	R	ND	ND	R
71-43-2	Benzene	1	ug/L	ND	260	94	1100	4000	2300
78-93-3	2-Butanone	50 (G)	ug/L	ND	ND	ND	ND	ND	ND
75-15-0	Carbon Disulfide		ug/L	ND	1.4 J	ND	ND	1.2 J	ND
110-82-7	Cyclohexane		ug/L	ND	1.1 J	ND	1.8 J	2.4 J	2 J
100-41-4	Ethyl Benzene	5	ug/L	ND	250	260	330	2100	17
98-82-8	Isopropylbenzene	5	ug/L	ND	32	15	29	71	49
1634-04-4	Methyl tert-butyl Ether		ug/L	ND	3.1 J	ND	ND	35	28
108-87-2	Methylcyclohexane		ug/L	ND	1.6 J	ND	3.8 J	ND	1.7 J
100-42-5	Styrene	5	ug/L	ND	3.7 J	1.8 J	1.4 J	3 J	ND
108-88-3	Toluene	5	ug/L	ND	110	160	150	170	2.4 J
136777-61-2	m/p-Xylenes	5	ug/L	ND	150	150	250	1200	15
1330-20-7	o-Xylene	5	ug/L	ND	90	180	110	840	13
	Total VOCs			ND	938.9	860.8	1976	8422.6	2428.1

- (1) NYSDEC TOGS 1.1.1 Ambient Water Quality Standards and Guidance Values (October 1998).
- (2) -- indicates no standard or guidance value is available.
- (3) (G) indicates guidance value.
- (4) NA indicates compound was not analyzed for.
- (5) ND indicated compound was not detected.
- (6) J indicates an estimated concentration.
- $(7) \ \ R \ indicates \ result \ was \ rejected \ based \ on \ validation.$
- (8) Shaded values exceed NYSDEC Class GA Groundwater Standards and Guidance Values.

Consolidated	Edison	NYSDEC	Sample ID:	MW- 2	MW- 5	MW- 7	MW-8	MW- 9	MW-10
W 45th Stree	t	Class GA	Lab Sample Id:	Y2831-02	Y2831-01	Y2690-04	Y2831-06	Y2831-05	Y2690-01
Validated Gro	oundwater Analytical Data	Groundwater	Source:	Chemtech	Chemtech	Chemtech	Chemtech	Chemtech	Chemtech
Detected Con	npound Summary	Standards/Guidance	SDG:	Y2831	Y2831	Y2690	Y2831	Y2831	Y2690
		Values (1)	Matrix:	WATER	WATER	WATER	WATER	WATER	WATER
			Sampled:	5/22/2007	5/22/2007	5/10/2007	5/22/2007	5/22/2007	5/10/2007
			Validated:	6/26/2007	6/26/2007	6/25/2007	6/26/2007	6/26/2007	6/25/2007
CAS NO.	COMPOUND		UNITS:						
	SEMIVOLATILES								
98-86-2	Acetophenone		ug/L	ND	ND	8.1 J	ND	7.2 J	ND
100-52-7	Benzaldehyde		ug/L	ND	ND	25	ND	ND	ND
92-52-4	1,1-Biphenyl	5	ug/L	ND	6.5 J	10	1.6 J	39	ND
117-81-7	Bis(2-ethylhexyl)phthalate	5	ug/L	ND	ND	ND	ND	ND	ND
86-74-8	Carbazole		ug/L	ND	ND	2.6 J	ND	4.4 J	2.2 J
132-64-9	Dibenzofuran		ug/L	1.7 J	ND	1.8 J	ND	4 J	1.3 J
105-67-9	2,4-Dimethylphenol	50 (G)	ug/L	ND	ND	ND	ND	ND	ND
50-32-8	2-Methylphenol	1	ug/L	ND	ND	ND	ND	ND	ND
87-86-5	3+4-Methylphenols	1	ug/L	ND	ND	ND	ND	ND	ND
87-86-5	Pentachlorophenol	1	ug/L	ND	ND	ND	13	ND	ND
108-95-2	Phenol	1	ug/L	ND	ND	ND	ND	ND	ND
	PAHs								
83-32-9	Acenaphthene	20 (G)	ug/L	36	16	27	2.5 J	110	84
208-96-8	Acenaphthylene		ug/L	5.9 J	3.5 J	6.6 J	ND	10 J	1.6 J
120-12-7	Anthracene	50 (G)	ug/L	ND	1.8 J	2.9 J	ND	6.7 J	ND
206-44-0	Fluoranthene	50 (G)	ug/L	ND	1.8 J	1.5 J	ND	2.7 J	ND
86-73-7	Fluorene	50 (G)	ug/L	2.2 J	11	13	1.5 J	37	11
91-57-6	2-Methylnaphthalene		ug/L	ND	45	170	29	520	98
91-20-3	Naphthalene	10 (G)	ug/L	ND	460	910	380	4400	15
85-01-8	Phenanthrene	50 (G)	ug/L	ND	13	17	2.5 J	38	9.1 J
129-00-0	Pyrene	50 (G)	ug/L	ND	2.8 J	2.7 Ј	ND	3.7 J	ND
	Total PAHs			44.1	554.9	1150.7	415.5	5128.1	218.7
	Total SVOCs			45.8	561.4	1198.2	430.1	5182.7	222,2

- (1) NYSDEC TOGS 1.1.1 Ambient Water Quality Standards and Guidance Values (October 1998).
- (2) -- indicates no standard or guidance value is available.
- (3) (G) indicates guidance value.
- (4) NA indicates compound was not analyzed for.
- (5) ND indicated compound was not detected.
- (6) J indicates an estimated concentration.
- (7) R indicates result was rejected based on validation.
- (8) Shaded values exceed NYSDEC Class GA Groundwater Standards and Guidance Values.

Consolidated l	Edison	NYSDEC	Sample ID:	MW- 2	MW- 5	MW- 7	MW-8	MW- 9	MW-10
W 45th Street		Class GA	Lab Sample Id:	Y2831-02	Y2831-01	Y2690-04	Y2831-06	Y2831-05	Y2690-01
Validated Gro	undwater Analytical Data	Groundwater	Source:	Chemtech	Chemtech	Chemtech	Chemtech	Chemtech	Chemtech
Detected Com	pound Summary	Standards/Guidance	SDG:	Y2831	Y2831	Y2690	Y2831	Y2831	Y2690
		Values (1)	Matrix:	WATER	WATER	WATER	WATER	WATER	WATER
			Sampled:	5/22/2007	5/22/2007	5/10/2007	5/22/2007	5/22/2007	5/10/2007
			Validated:	6/26/2007	6/26/2007	6/25/2007	6/26/2007	6/26/2007	6/25/2007
CAS NO.	COMPOUND	1	UNITS:						
	INORGANICS								
7429-90-5	Aluminum		ug/L	202	2820	98.4	291	ND	2860
7440-36-0	Antimony	3	ug/L	ND	ND	ND	ND	ND	ND
7440-38-2	Arsenic	25	ug/L	ND	ND	15	ND	ND	3.21 J
7440-39-3	Barium	1000	ug/L	93.1	88.6	35.3 J	712	728	527
7440-70-2	Calcium		ug/L	66500	77400	199000	401000	231000	191000
7440-47-3	Chromium	50	ug/L	ND	6.47	2.56 J	ND	ND	7.18
7440-48-4	Cobalt		ug/L	ND	ND	ND	ND	ND	4.03 J
7440-50-8	Copper	200	ug/L	ND	20.9	4.59 J	ND	ND	7.15 J
7439-89-6	Iron	300	ug/L	2050	1530	437	16000	14100	19700
7439-92-1	Lead	25	ug/L	ND	8.49	ND	6.95	ND	10.1
7439-95-4	Magnesium	35000 (G)	ug/L	5180	286 J	772 J	65900	90600	52800
7439-96-5	Manganese	300	ug/L	395	22.4	11.2	1290	6430	8340
7439-97-6	Mercury	0.7	ug/L	ND	ND	ND	ND	ND	ND
7440-02-0	Nickel	100	ug/L	ND	11.5 J	7.05 J	ND	ND	4.75 J
7440-09-7	Potassium		ug/L	47700 J	22600 ј	62400	70600 J	35700 J	34900
7782-49-2	Selenium	10	ug/L	ND	ND	4.79 J	ND	ND	ND
7440-22-4	Silver	50	ug/L	ND	ND	1.19 J	ND	ND	ND
7440-23-5	Sodium	20000	ug/L	89900	235000	1250000	319000	169000	203000
7440-62-2	Vanadium		ug/L	ND	14.9 J	14.4 J	ND	ND	9.52 J
7440-66-6	Zinc	2000 (G)	ug/L	35.1	65.7	39.1	39.7	31.5	64.4
57-12-5	Cyanide	200	ug/L	10 U	28	10 U	182	70	104
	DISSOLVED METALS								
7429-90-5	Aluminum		ug/L	17.2 U	NA	NA	NA	NA	NA
7440-39-3	Barium	1000	ug/L	68.6	NA	NA	NA	NA	NA
7440-70-2	Calcium		ug/L	61800	NA	NA	NA	NA	NA
7439-89-6	Iron	300	ug/L	807	NA	NA	NA	NA	NA
7439-95-4	Magnesium	35000 (G)	ug/L	4510	NA	NA	NA	NA	NA
7439-96-5	Manganese	300	ug/L	345	NA	NA	NA	NA	NA
7440-09-7	Potassium		ug/L	46400 J	NA	NA	NA	NA	NA
7440-23-5	Sodium	20000	ug/L	80100	NA	NA	NA	NA	NA
7440-66-6	Zinc	2000 (G)		25.8	NA	NA	NA	NA	NA

- (1) NYSDEC TOGS 1.1.1 Ambient Water Quality Standards and Guidance Values (October 1998).
- (2) -- indicates no standard or guidance value is available.
- (3) (G) indicates guidance value.
- (4) NA indicates compound was not analyzed for.
- (5) ND indicated compound was not detected.
- (6) J indicates an estimated concentration.
- (7) R indicates result was rejected based on validation.
- (8) Shaded values exceed NYSDEC Class GA Groundwater Standards and Guidance Values.

					-				
				Dup of					
				MW-10					
Consolidated I	Edison	NYSDEC	Sample ID:	MW-100	MW-11	MW-16	MW-19	MW-20	MW-55
W 45th Street	W 45th Street		Lab Sample Id:	Y2690-02	Y2690-03	Y2633-17	Y2831-03	Y2831-04	Y2633-14
Validated Gro	undwater Analytical Data	Groundwater	Source:	Chemtech	Chemtech	Chemtech	Chemtech	Chemtech	Chemtech
Detected Com	pound Summary	Standards/Guidance	SDG:	Y2690	Y2690	Y2633	Y2831	Y2831	Y2633
		Values (1)	Matrix:	WATER	WATER	WATER	WATER	WATER	WATER
			Sampled:	5/10/2007	5/10/2007	5/8/2007	5/22/2007	5/22/2007	5/8/2007
			Validated:	6/25/2007	6/25/2007	6/24/2007	6/26/2007	6/26/2007	6/24/2007
CAS NO.	COMPOUND		UNITS:						
	VOLATILES								
67-64-1	Acetone	50 (G)	ug/L	R	42 J	R	21 J	ND	R
71-43-2	Benzene	1	ug/L	2300	11	1.3 J	32000	4700	ND
78-93-3	2-Butanone	50 (G)	ug/L	ND	ND	ND	16 J	ND	ND
75-15-0	Carbon Disulfide		ug/L	ND	ND	ND	ND	ND	ND
110-82-7	Cyclohexane		ug/L	2.3 J	2 J	ND	2.9 J	1.1 J	ND
100-41-4	Ethyl Benzene	5	ug/L	18	ND	ND	8000	740	ND
98-82-8	Isopropylbenzene	5	ug/L	50	2.2 J	ND	94	64	ND
1634-04-4	Methyl tert-butyl Ether		ug/L	28	ND	ND	ND	ND	ND
108-87-2	Methylcyclohexane		ug/L	1.6 J	1.7 J	ND	ND	ND	ND
100-42-5	Styrene	5	ug/L	ND	ND	ND	28	1.8 J	ND
108-88-3	Toluene	5	ug/L	2.1 J	1.2 J	ND	13000	56	ND
136777-61-2	m/p-Xylenes	5	ug/L	15	ND	ND	6800	130	ND
1330-20-7	o-Xylene	5	ug/L	13	1 J	ND	3000	210	ND
	Total VOCs			2430	61.1	1.3	62961.9	5902.9	ND

- (1) NYSDEC TOGS 1.1.1 Ambient Water Quality Standards and Guidance Values (October 1998).
- (2) -- indicates no standard or guidance value is available.
- (3) (G) indicates guidance value.
- (4) NA indicates compound was not analyzed for.
- (5) ND indicated compound was not detected.
- (6) J indicates an estimated concentration.
- (7) R indicates result was rejected based on validation.
- (8) Shaded values exceed NYSDEC Class GA Groundwater Standards and Guidance Values.

				Dup of MW-10					
Consolidated	Edison	NYSDEC	Sample ID:	MW-100	MW-11	MW-16	MW-19	MW-20	MW-55
W 45th Stree	t	Class GA	Lab Sample Id:	Y2690-02	Y2690-03	Y2633-17	Y2831-03	Y2831-04	Y2633-14
Validated Gr	oundwater Analytical Data	Groundwater	Source:	Chemtech	Chemtech	Chemtech	Chemtech	Chemtech	Chemtech
Detected Cor	npound Summary	Standards/Guidance	SDG:	Y2690	Y2690	Y2633	Y2831	Y2831	Y2633
		Values (1)	Matrix: Sampled: Validated:	WATER 5/10/2007 6/25/2007	WATER 5/10/2007 6/25/2007	WATER 5/8/2007 6/24/2007	WATER 5/22/2007 6/26/2007	WATER 5/22/2007 6/26/2007	WATER 5/8/2007 6/24/2007
CAS NO.	COMPOUND		UNITS:						
	SEMIVOLATILES								
98-86-2	Acetophenone		ug/L	ND	ND	ND	16	ND	ND
100-52-7	Benzaldehyde		ug/L	ND	ND	ND	ND	ND	ND
92-52-4	1,1-Biphenyl	5	ug/L	ND	ND	ND	17	39	ND
117-81-7	Bis(2-ethylhexyl)phthalate	5	ug/L	ND	ND	1.6 J	ND	ND	ND
86-74-8	Carbazole		ug/L	2.4 J	ND	ND	16	3.8 J	ND
132-64-9	Dibenzofuran		ug/L	1.4 J	ND	ND	6.7 J	ND	ND
105-67-9	2,4-Dimethylphenol	50 (G)	ug/L	ND	ND	ND	39	ND	ND
50-32-8	2-Methylphenol	1	ug/L	ND	ND	ND	21	ND	ND
87-86-5	3+4-Methylphenols	1	ug/L	ND	ND	ND	23	ND	ND
87-86-5	Pentachlorophenol	1	ug/L	ND	ND	ND	ND	ND	ND
108-95-2	Phenol	1	ug/L	ND	ND	ND	53 J	6.7 J	ND
	PAHs								
83-32-9	Acenaphthene	20 (G)	ug/L	91	ND	ND	27	150	ND
208-96-8	Acenaphthylene		ug/L	ND	ND	ND	4.9 J	9.9 J	ND
120-12-7	Anthracene	50 (G)	ug/L	ND	ND	ND	4.9 J	10 J	ND
206-44-0	Fluoranthene	50 (G)	ug/L	ND	ND	ND	3.5 J	3.9 J	ND
86-73-7	Fluorene	50 (G)	ug/L	12	ND	ND	60	44	ND
91-57-6	2-Methylnaphthalene		ug/L	110	ND	ND	130	290	ND
91-20-3	Naphthalene	10 (G)	ug/L	16	2.1 J	ND	1400	2400	ND
85-01-8	Phenanthrene	50 (G)	ug/L	9.9 J	ND	ND	61	57	ND
129-00-0	Pyrene	50 (G)	ug/L	ND	ND	ND	4.1 J	4.8 J	ND
	Total PAHs			238.9	2.1	ND	1695.4	2969.6	ND
	Total SVOCs			242.7	2.1	1.6	1887.1	3019.1	ND

- (1) NYSDEC TOGS 1.1.1 Ambient Water Quality Standards and Guidance Values (October 1998).
- (2) -- indicates no standard or guidance value is available.
- (3) (G) indicates guidance value.
- (4) NA indicates compound was not analyzed for.
- (5) ND indicated compound was not detected.
- (6) J indicates an estimated concentration.
- (7) R indicates result was rejected based on validation.
- (8) Shaded values exceed NYSDEC Class GA Groundwater Standards and Guidance Values.

				Dup of					
a	T 1	Mapro	la i m	MW-10	2077.11	New 16	NOV. 10	N 677 20) my 55
Consolidated		NYSDEC	Sample ID:	MW-100	MW-11	MW-16	MW-19	MW-20	MW-55
W 45th Street		Class GA Groundwater	Lab Sample Id:	Y2690-02	Y2690-03	Y2633-17	Y2831-03	Y2831-04	Y2633-14
	Validated Groundwater Analytical Data Detected Compound Summary		Source: SDG:	Chemtech Y2690	Chemtech Y2690	Chemtech Y2633	Chemtech Y2831	Chemtech Y2831	Chemtech
Detected Con	ipound Summary	Standards/Guidance							Y2633
		Values (1)	Matrix:	WATER	WATER	WATER	WATER	WATER	WATER
			Sampled:	5/10/2007	5/10/2007	5/8/2007	5/22/2007	5/22/2007	5/8/2007
	T		Validated:	6/25/2007	6/25/2007	6/24/2007	6/26/2007	6/26/2007	6/24/2007
CAS NO.	COMPOUND		UNITS:						
	INORGANICS		_		4=0				
7429-90-5	Aluminum		ug/L	2650	179	176	ND	ND	85.2
7440-36-0	Antimony	3	ug/L	ND	ND	13.2 J	ND	ND	34.6
7440-38-2	Arsenic	25	ug/L	4.87 J	5.92 J	ND	4.78 J	ND	ND
7440-39-3	Barium	1000	ug/L	517	219	46.7 J	870	907	29.3 J
7440-70-2	Calcium		ug/L	194000	167000	172000 J	195000	941000	91400 J
7440-47-3	Chromium	50	ug/L	5.51	2.15 J	4.13 J	ND	ND	7.1
7440-48-4	Cobalt		ug/L	3.64 J	ND	2.25 J	ND	ND	5.84 J
7440-50-8	Copper	200	ug/L	5.67 J	1.2 J	9.1 J	ND	ND	10.7
7439-89-6	Iron	300	ug/L	19400	4080	287	24500	35200	1250
7439-92-1	Lead	25	ug/L	6.57	ND	2.33 J	ND	ND	2.07 J
7439-95-4	Magnesium	35000 (G)	ug/L	53500	13900	185000	43000	42400	233000
7439-96-5	Manganese	300	ug/L	8510	4570	21.1	12500	13400	14.3
7439-97-6	Mercury	0.7	ug/L	ND	ND N	0.12 J	ND	ND	ND
7440-02-0	Nickel	100	ug/L	4.37 J	2.1 J	5.64 J	ND	ND	4.94 J
7440-09-7	Potassium		ug/L	35000	15300	117000 J	45700 J	90800 J	108000 J
7782-49-2	Selenium	10	ug/L	ND	ND	ND	ND	ND	ND
7440-22-4	Silver	50	ug/L	ND	ND	3.24 J	ND	ND	7.92
7440-23-5	Sodium	20000	ug/L	208000	39500	2440000 J	652000	1080000	2470000 J
7440-62-2	Vanadium		ug/L	8.33 J	2.51 J	9.95 J	ND	ND	6.68 J
7440-66-6	Zinc	2000 (G)	ug/L	64.8	39.5	46.3	39.5	31.3	48.6
57-12-5	Cyanide	200	ug/L	114	42	10 U	18	39	10 U
	DISSOLVED METALS								
7429-90-5	Aluminum		ug/L	NA	179	NA	NA	NA	NA
7440-39-3	Barium	1000	ug/L	NA	171	NA	NA	NA	NA
7440-70-2	Calcium		ug/L	NA	165000	NA	NA	NA	NA
7439-89-6	Iron	300	ug/L	NA	394	NA	NA	NA	NA
7439-95-4	Magnesium	35000 (G)	ug/L	NA	14300	NA	NA	NA	NA
7439-96-5	Manganese	300	ug/L	NA	4330	NA	NA	NA	NA
7440-09-7	Potassium		ug/L	NA	15900	NA	NA	NA	NA
7440-23-5	Sodium	20000	ug/L	NA	42500	NA	NA	NA	NA
7440-66-6	Zinc	2000 (G)		NA	31.1	NA	NA	NA	NA

- (1) NYSDEC TOGS 1.1.1 Ambient Water Quality Standards and Guidance Values (October 1998).
- (2) -- indicates no standard or guidance value is available.
- (3) (G) indicates guidance value.
- (4) NA indicates compound was not analyzed for.
- (5) ND indicated compound was not detected.
- (6) J indicates an estimated concentration.
- (7) R indicates result was rejected based on validation.
- (8) Shaded values exceed NYSDEC Class GA Groundwater Standards and Guidance Values.

Table 5
Validated Soil Gas Analytical Data
Detected Compound Summary
West 45th Street Operable Unit 1

Consolidated	Edison	Sample ID:	MW-9 (1')	MW-9 (6')	SB-27 (1')	SB-27 (1')DUP	SB-27 (6')	SG-2 (1')	SG-2 (6')
	Operable Unit 1	Lab Sample Id:		0602477R1-02A	0602477R1-06A	0602477R1-06AA	0602477R1-03A	0602477R1-05A	0602477R1-01A
	Analytical Data	Depth:	1'	6'	1'	1'	6'	1'	6'
	npound Summary	Source:	Air Toxics	Air Toxics	Air Toxics	Air Toxics	Air Toxics	Air Toxics	Air Toxics
Detected Con	ipound Summary	SDG:	0602477R1	0602477R1	0602477R1	0602477R1	0602477R1	0602477R1	0602477R1
		Matrix:	Air	Air	Air	Air	Air	Air	Air
		Sampled:	2/9/2006	2/9/2006	2/9/2006	2/9/2006	2/9/2006	2/9/2006	2/9/2006
		Validated:	4/27/2006	4/27/2006	4/27/2006	4/27/2006	4/27/2006	4/27/2006	4/27/2006
CAS NO.	COMPOUND	UNITS:	4/2//2000	4/2//2000	4/2//2000	4/2//2000	4/2//2000	4/2//2000	4/2//2000
CAS NO.	VOLATILES	UNIIS.							
75-71-8	Freon 12	uG/m3	3.1 J	3	3	2.7	3	3	3
74-87-3	Chloromethane	uG/m3	ND	0.59	ND	ND	ND	1	0.41
106-99-0	1,3-Butadiene	uG/m3	ND ND	ND	ND ND	ND ND	ND ND	ND	ND
									The state of the s
75-69-4	Freon 11	uG/m3	ND	1.7	4.7	4.6	4.4	1.7	1.6
64-17-5	Ethanol	uG/m3	14	7.6	12	11	7.1	9.1	6.4
67-64-1	Acetone	uG/m3	18	11	15	15	6.1	21	14
67-63-0	2-Propanol	uG/m3	ND	ND	ND	ND	ND	ND	ND
75-15-0	Carbon disulfide	uG/m3	ND	6.5	ND	ND	ND	ND	ND
75-09-2	Methylene chloride	uG/m3	16 J	2.5 J	ND	ND	ND	ND	ND
1634-04-4	Methyl tert-butyl ether	uG/m3	13	ND	ND	ND	ND	ND	ND
110-54-3	Hexane	uG/m3	610	57	ND	ND	ND	ND	ND
78-93-3	Methyl Ethyl Ketone	uG/m3	ND	ND	2.8	2.9	2	3.6	2.2
67-66-3	Chloroform	uG/m3	ND	ND	ND	ND	ND	ND	1.2
71-55-6	1,1,1-Trichloroethane	uG/m3	ND	ND	ND	ND	ND	ND	ND
110-82-7	Cyclohexane	uG/m3	350	22	ND	ND	ND	9	ND
71-43-2	Benzene	uG/m3	45	3.8	0.9	0.91	1.2	3.8	1.7
142-82-5	Heptane	uG/m3	86	24	ND	ND	ND	20	ND
79-01-6	Trichloroethene	uG/m3	ND	ND	ND	ND	ND	2.2	2
108-88-3	Toluene	uG/m3	13	14	5.7	5.8	7.2	100	8.2
127-18-4	Tetrachloroethene	uG/m3	22	30	23	23	33	23	38
108-90-7	Chlorobenzene	uG/m3	ND	ND	ND	ND	ND	1.6	ND
100-41-4	Ethylbenzene	uG/m3	ND	7.6	2.7	2.9	2.6	38	2.9
1330-20-7	Xylene (m,p)	uG/m3	7.6	17	10	10	9.2	100	10
95-47-6	Xylene (o)	uG/m3	3.9	13	4.5	4.7	3.9	38	4.1
100-42-5	Styrene	uG/m3	ND	ND	0.57	0.54 J	ND	ND	ND
98-82-8	Cumene	uG/m3	ND	ND	ND	ND	ND	5.7	ND
103-65-1	Propylbenzene	uG/m3	ND	ND	ND	ND	ND	4.2	ND
622-96-8	4-Ethyltoluene	uG/m3	ND	11 J	7.1 J	6.9 J	4.9 J	14 J	4.8 J
108-67-8	1,3,5-Trimethylbenzene	uG/m3	ND	5.3	3	2.9	2.1	5.4	1.9
95-63-6	1,2,4-Trimethylbenzene	uG/m3	6.5	16	10	10	7.3	13	6.6
565-59-3	2,3-Dimethylpentane	uG/m3	ND	7.5	ND	ND	ND	ND	ND
107-83-5	2-Methylpentane	uG/m3	480	7.3	ND ND	ND ND	ND ND	ND ND	ND ND
496-11-7	Indan	uG/m3	ND	ND	ND ND	ND ND	ND ND	ND ND	ND ND
496-11-7 78-78-4				-	ND ND		· ·		ND 2 J
	Isopentane	uG/m3	510 J	240 J		ND	ND	13 J	
91-20-3	Naphthalene	uG/m3	ND	ND	3.9 J	3.6 J	ND	ND	ND
540-84-1	2,2,4-Trimethylpentane	uG/m3	120	35	32	32	18	19	49

- (1) ND indicates compound was not detected
- (2) J indicates an estimated concentration

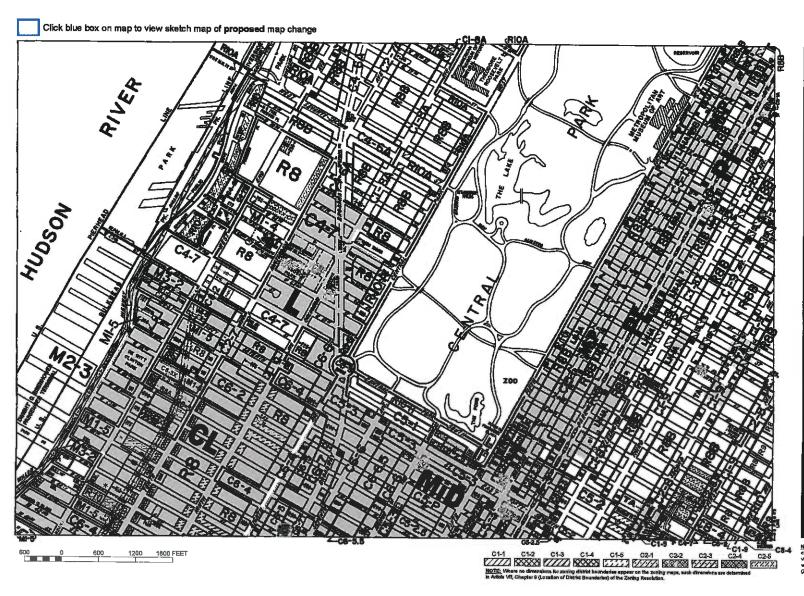
Table 5
Validated Soil Gas Analytical Data
Detected Compound Summary
West 45th Street Operable Unit 1

Consolidated E	Edison	Sample ID:	OU-1 SG-3 (1FT)	OU-1 SG-3 (4FT)	OU-1 SG-4 (1FT)
	Operable Unit 1	Lab Sample Id:		0603386-02A	0603386-03A
	Analytical Data	Depth:	1'	4'	1'
	bound Summary	Source:	Air Toxics	Air Toxics	Air Toxics
Detected Comp	young gummary	SDG:	603386	603386	603386
		Matrix:	Air	Air	Air
		Sampled:	3/14/2006	3/14/2006	3/14/2006
		Validated:	4/28/2006	4/28/2006	4/28/2006
CAS NO.	COMPOUND	UNITS:	1/20/2000	1/20/2000	1/20/2000
	VOLATILES				
75-71-8	Freon 12	uG/m3	2.9	3	2.8
74-87-3	Chloromethane	uG/m3	1.4	ND	0.33 J
106-99-0	1,3-Butadiene	uG/m3	ND	ND	2.6
75-69-4	Freon 11	uG/m3	1.6	1.9	2
64-17-5	Ethanol	uG/m3	13	10	10
67-64-1	Acetone	uG/m3	13	37	33
67-63-0	2-Propanol	uG/m3	ND	2.1	ND
75-15-0	Carbon disulfide	uG/m3	ND	ND	24
75-09-2	Methylene chloride	uG/m3	ND	ND	ND
1634-04-4	Methyl tert-butyl ether	uG/m3	ND	ND	ND
110-54-3	Hexane	uG/m3	ND	ND	ND
78-93-3	Methyl Ethyl Ketone	uG/m3	ND	2.8	ND
67-66-3	Chloroform	uG/m3	ND	1.9	8.3
71-55-6	1,1,1-Trichloroethane	uG/m3	ND	2.2	ND
110-82-7	Cyclohexane	uG/m3	ND	ND	ND
71-43-2	Benzene	uG/m3	2.6	7.9	47
142-82-5	Heptane	uG/m3	ND	3.9	ND
79-01-6	Trichloroethene	uG/m3	ND	ND	ND
108-88-3	Toluene	uG/m3	11	32	30
127-18-4	Tetrachloroethene	uG/m3	5.6	90	53
108-90-7	Chlorobenzene	uG/m3	ND	ND	ND
100-41-4	Ethylbenzene	uG/m3	2	17	13
1330-20-7	Xylene (m,p)	uG/m3	8	75	58
95-47-6	Xylene (o)	uG/m3	3.1	33	26
100-42-5	Styrene	uG/m3	ND	ND	ND
98-82-8	Cumene	uG/m3	ND	ND	ND
103-65-1	Propylbenzene	uG/m3	ND	12	10
622-96-8	4-Ethyltoluene	uG/m3	4	57	52
108-67-8	1,3,5-Trimethylbenzene	uG/m3	1.6	23	22
95-63-6	1,2,4-Trimethylbenzene	uG/m3	4.9	73	70
565-59-3	2,3-Dimethylpentane	uG/m3	ND	5.4	ND
107-83-5	2-Methylpentane	uG/m3	ND	3.2	ND
496-11-7	Indan	uG/m3	ND	9.2 J	8.6 J
78-78-4	Isopentane	uG/m3	13 J	21 J	3.9 J
91-20-3	Naphthalene	uG/m3	ND	7.4 J	13 J
540-84-1	2,2,4-Trimethylpentane	uG/m3	62	480 J	300

- (1) ND indicates compound was not detected
- (2) J indicates an estimated concentration

APPENDIX A

NYC DOB ZONING MAP



ZONING MAP

THE NEW YORK CITY PLANNING COMMISSION

Major Zoning Classifications:

The number(s) and for letter(s) that follows on R. Cor M District designation indicates use, bulk and other wontrols as described in the text of the Zoning Resolution.

R - RESIDENTIAL DISTRICT

C - COMMERCIAL DISTRICT

M - MANUFACTURING DISTRICT

SPECIAL PURPOSE DISTRICT The letter(s) within the shaded area designates the special purpose district as described in the text of the Zaning Resolution.

..... AREA(S) REZONED

Effective Date(s) of Rezoning:

*03-03-2010 C 100051 ZMN 12-21-2009 C 000430 ZMM

Special Requirements:

For a list of lots subject to CEQR environmental requirements, see APPENDIX C.

For a list of lots subject to "D" restrictive deplarations, see APPENDIX D.

For Inclusionary Housing designated areas on this map, see APPENDIX F.

CITY MAP CHANGE(S): ▲ 12-08-2009 C 050098(A) HIMM

h	IAP KEY	r	Ŏ
		5d	6b
	8a	8c	9a
ſ	8b	8d	9b
_	onnyq. C	dhi iba Ciy of N	aw York

NOTE: Zaring Information as shown on this map is subject to change. For the most up-to-date zoning information for this map, with its Zoning section of the Department of Lify Planning weblat: www.vrjv.gov/planning or contact the Zoning Information Desk at Q127 170-3291.

APPENDIX B

NYSDOH GENERIC COMMUNITY AIR MONITORING PLAN

Appendix 1A New York State Department of Health Generic Community Air Monitoring Plan

Overview

A Community Air Monitoring Plan (CAMP) requires real-time monitoring for volatile organic compounds (VOCs) and particulates (i.e., dust) at the downwind perimeter of each designated work area when certain activities are in progress at contaminated sites. The CAMP is not intended for use in establishing action levels for worker respiratory protection. Rather, its intent is to provide a measure of protection for the downwind community (i.e., off-site receptors including residences and businesses and on-site workers not directly involved with the subject work activities) from potential airborne contaminant releases as a direct result of investigative and remedial work activities. The action levels specified herein require increased monitoring, corrective actions to abate emissions, and/or work shutdown. Additionally, the CAMP helps to confirm that work activities did not spread contamination off-site through the air.

The generic CAMP presented below will be sufficient to cover many, if not most, sites. Specific requirements should be reviewed for each situation in consultation with NYSDOH to ensure proper applicability. In some cases, a separate site-specific CAMP or supplement may be required. Depending upon the nature of contamination, chemical- specific monitoring with appropriately-sensitive methods may be required. Depending upon the proximity of potentially exposed individuals, more stringent monitoring or response levels than those presented below may be required. Special requirements will be necessary for work within 20 feet of potentially exposed individuals or structures and for indoor work with co-located residences or facilities. These requirements should be determined in consultation with NYSDOH.

Reliance on the CAMP should not preclude simple, common-sense measures to keep VOCs, dust, and odors at a minimum around the work areas.

Community Air Monitoring Plan

Depending upon the nature of known or potential contaminants at each site, real-time air monitoring for VOCs and/or particulate levels at the perimeter of the exclusion zone or work area will be necessary. Most sites will involve VOC and particulate monitoring; sites known to be contaminated with heavy metals alone may only require particulate monitoring. If radiological contamination is a concern, additional monitoring requirements may be necessary per consultation with appropriate DEC/NYSDOH staff.

Continuous monitoring will be required for all <u>ground intrusive</u> activities and during the demolition of contaminated or potentially contaminated structures. Ground intrusive activities include, but are not limited to, soil/waste excavation and handling, test pitting or trenching, and the installation of soil borings or monitoring wells.

Periodic monitoring for VOCs will be required during <u>non-intrusive</u> activities such as the collection of soil and sediment samples or the collection of groundwater samples from existing monitoring wells. "Periodic" monitoring during sample collection might reasonably consist of taking a reading upon arrival at a sample location, monitoring while opening a well cap or

Final DER-10 Page 204 of 226

overturning soil, monitoring during well baling/purging, and taking a reading prior to leaving a sample location. In some instances, depending upon the proximity of potentially exposed individuals, continuous monitoring may be required during sampling activities. Examples of such situations include groundwater sampling at wells on the curb of a busy urban street, in the midst of a public park, or adjacent to a school or residence.

VOC Monitoring, Response Levels, and Actions

Volatile organic compounds (VOCs) must be monitored at the downwind perimeter of the immediate work area (i.e., the exclusion zone) on a continuous basis or as otherwise specified. Upwind concentrations should be measured at the start of each workday and periodically thereafter to establish background conditions, particularly if wind direction changes. The monitoring work should be performed using equipment appropriate to measure the types of contaminants known or suspected to be present. The equipment should be calibrated at least daily for the contaminant(s) of concern or for an appropriate surrogate. The equipment should be capable of calculating 15-minute running average concentrations, which will be compared to the levels specified below.

- 1. If the ambient air concentration of total organic vapors at the downwind perimeter of the work area or exclusion zone exceeds 5 parts per million (ppm) above background for the 15-minute average, work activities must be temporarily halted and monitoring continued. If the total organic vapor level readily decreases (per instantaneous readings) below 5 ppm over background, work activities can resume with continued monitoring.
- 2. If total organic vapor levels at the downwind perimeter of the work area or exclusion zone persist at levels in excess of 5 ppm over background but less than 25 ppm, work activities must be halted, the source of vapors identified, corrective actions taken to abate emissions, and monitoring continued. After these steps, work activities can resume provided that the total organic vapor level 200 feet downwind of the exclusion zone or half the distance to the nearest potential receptor or residential/commercial structure, whichever is less but in no case less than 20 feet, is below 5 ppm over background for the 15-minute average.
- 3. If the organic vapor level is above 25 ppm at the perimeter of the work area, activities must be shutdown.
- 4. All 15-minute readings must be recorded and be available for State (DEC and NYSDOH) personnel to review. Instantaneous readings, if any, used for decision purposes should also be recorded.

Particulate Monitoring, Response Levels, and Actions

Particulate concentrations should be monitored continuously at the upwind and downwind perimeters of the exclusion zone at temporary particulate monitoring stations. The particulate monitoring should be performed using real-time monitoring equipment capable of measuring particulate matter less than 10 micrometers in size (PM-10) and capable of integrating over a period of 15 minutes (or less) for comparison to the airborne particulate action level. The equipment must be equipped with an audible alarm to indicate exceedance of the action level. In addition, fugitive dust migration should be visually assessed during all work activities.

Final DER-10 Page 205 of 226

- 1. If the downwind PM-10 particulate level is 100 micrograms per cubic meter (mcg/m³) greater than background (upwind perimeter) for the 15-minute period or if airborne dust is observed leaving the work area, then dust suppression techniques must be employed. Work may continue with dust suppression techniques provided that downwind PM-10 particulate levels do not exceed 150 mcg/m³ above the upwind level and provided that no visible dust is migrating from the work area.
- 2. If, after implementation of dust suppression techniques, downwind PM-10 particulate levels are greater than 150 mcg/m³ above the upwind level, work must be stopped and a re-evaluation of activities initiated. Work can resume provided that dust suppression measures and other controls are successful in reducing the downwind PM-10 particulate concentration to within 150 mcg/m³ of the upwind level and in preventing visible dust migration.
- 3. All readings must be recorded and be available for State (DEC and NYSDOH) and County Health personnel to review.

December 2009

Final DER-10 Page 206 of 226

Appendix 1B **Fugitive Dust and Particulate Monitoring**

A program for suppressing fugitive dust and particulate matter monitoring at hazardous waste sites is a responsibility on the remedial party performing the work. These procedures must be incorporated into appropriate intrusive work plans. The following fugitive dust suppression and particulate monitoring program should be employed at sites during construction and other intrusive activities which warrant its use:

- Reasonable fugitive dust suppression techniques must be employed during all site activities which may generate fugitive dust.
- Particulate monitoring must be employed during the handling of waste or contaminated soil or when activities on site may generate fugitive dust from exposed waste or contaminated soil. Remedial activities may also include the excavation, grading, or placement of clean fill. These control measures should not be considered necessary for these activities.
- Particulate monitoring must be performed using real-time particulate monitors and shall monitor particulate matter less than ten microns (PM10) with the following minimum performance standards:
 - (a) Objects to be measured: Dust, mists or aerosols;
 - (b) Measurement Ranges: 0.001 to 400 mg/m3 (1 to 400,000 :ug/m3);
- (c) Precision (2-sigma) at constant temperature: +/- 10 :g/m3 for one second averaging; and +/- 1.5 g/m3 for sixty second averaging;
 - (d) Accuracy: +/- 5% of reading +/- precision (Referred to gravimetric calibration with SAE fine test dust (mmd= 2 to 3 :m, g= 2.5, as aerosolized);
 - (e) Resolution: 0.1% of reading or 1g/m3, whichever is larger;
 - (f) Particle Size Range of Maximum Response: 0.1-10;
 - (g) Total Number of Data Points in Memory: 10,000;
- (h) Logged Data: Each data point with average concentration, time/date and data point number
- (i) Run Summary: overall average, maximum concentrations, time/date of maximum, total number of logged points, start time/date, total elapsed time (run duration), STEL concentration and time/date occurrence, averaging (logging) period, calibration factor, and tag number;
- Alarm Averaging Time (user selectable): real-time (1-60 seconds) or STEL (15 minutes), alarms required;
 - (k) Operating Time: 48 hours (fully charged NiCd battery); continuously with charger;
 - (l) Operating Temperature: -10 to 50° C (14 to 122° F);
- (m) Particulate levels will be monitored upwind and immediately downwind at the working site and integrated over a period not to exceed 15 minutes.
- In order to ensure the validity of the fugitive dust measurements performed, there must be 4. appropriate Quality Assurance/Quality Control (QA/QC). It is the responsibility of the remedial party to adequately supplement QA/QC Plans to include the following critical features: periodic instrument calibration, operator training, daily instrument performance (span) checks, and a record keeping plan.
 - The action level will be established at 150 ug/m3 (15 minutes average). While conservative, 5.

this short-term interval will provide a real-time assessment of on-site air quality to assure both health and safety. If particulate levels are detected in excess of 150 ug/m3, the upwind background level must be confirmed immediately. If the working site particulate measurement is greater than 100 ug/m3 above the background level, additional dust suppression techniques must be implemented to reduce the generation of fugitive dust and corrective action taken to protect site personnel and reduce the potential for contaminant migration. Corrective measures may include increasing the level of personal protection for on-site personnel and implementing additional dust suppression techniques (see paragraph 7). Should the action level of 150 ug/m3 continue to be exceeded work must stop and DER must be notified as provided in the site design or remedial work plan. The notification shall include a description of the control measures implemented to prevent further exceedances.

- 6. It must be recognized that the generation of dust from waste or contaminated soil that migrates off-site, has the potential for transporting contaminants off-site. There may be situations when dust is being generated and leaving the site and the monitoring equipment does not measure PM10 at or above the action level. Since this situation has the potential to allow for the migration of contaminants off-site, it is unacceptable. While it is not practical to quantify total suspended particulates on a real-time basis, it is appropriate to rely on visual observation. If dust is observed leaving the working site, additional dust suppression techniques must be employed. Activities that have a high dusting potentialsuch as solidification and treatment involving materials like kiln dust and lime--will require the need for special measures to be considered.
- The following techniques have been shown to be effective for the controlling of the generation and migration of dust during construction activities:
 - (a) Applying water on haul roads:
 - (b) Wetting equipment and excavation faces;
 - (c) Spraying water on buckets during excavation and dumping;
 - (d) Hauling materials in properly tarped or watertight containers;
 - (e) Restricting vehicle speeds to 10 mph;
 - (f) Covering excavated areas and material after excavation activity ceases; and
 - (g) Reducing the excavation size and/or number of excavations.

Experience has shown that the chance of exceeding the 150ug/m3 action level is remote when the above-mentioned techniques are used. When techniques involving water application are used, care must be taken not to use excess water, which can result in unacceptably wet conditions. Using atomizing sprays will prevent overly wet conditions, conserve water, and provide an effective means of suppressing the fugitive dust.

The evaluation of weather conditions is necessary for proper fugitive dust control. When extreme wind conditions make dust control ineffective, as a last resort remedial actions may need to be suspended. There may be situations that require fugitive dust suppression and particulate monitoring requirements with action levels more stringent than those provided above. Under some circumstances, the contaminant concentration and/or toxicity may require additional monitoring to protect site personnel and the public. Additional integrated sampling and chemical analysis of the dust may also be in order. This must be evaluated when a health and safety plan is developed and when appropriate suppression and monitoring requirements are established for protection of health and the environment.

Final DER-10 Page 208 of 226 May 2010

APPENDIX C

INSTITUTIONAL AND ENGINEERING CONTROLS INSPECTION CHECKLIST

Institutional and Engineering Controls Inspection Form

I. Site Information

Site No. V00532-2

Site Name Former West 45th Street Gas Works (OU-1) Site

Site Address: Zip Code: 10001

City/Town: New York

County: New York

Current Use:

II. Site Conditions

- Physical characteristics of the Site
- Current site operations.

III. Site Inspection Checklist

YES NO

- 1. Has some or all of the site property been sold, subdivided, merged, or undergone a tax map amendment since the initial/last certification?
 - If YES, is documentation or evidence that documentation has been previously submitted included with this certification?
- 2. Have any amendments and/or additional filings been recorded that may modify or supersede the Deed Restrictions?
 - If YES, is documentation
- 3. Have any federal, state, and/or local permits (e.g., building permit) been issued for or at the property since the initial/last certification?
 - If YES, is documentation or evidence that documentation has been previously submitted included with this certification?
- 4. Has there been an actual or pending zoning or land-use change for the Restricted Area on which the Deed Restriction is filed?
 - If YES, is documentation or evidence that documentation has been previously submitted included with this certification?
- 5. Have periodic inspections of the site identified any excavation or other disturbance activities that have taken place within the institutional control areas or other areas subject to the Site Management Plan?
 - If YES, is the new information or evidence that new information has been previously submitted included with this Certification?
- 6. Are monitoring wells MW-7, MW-8, MW-9, MW-10, MW-11, MW-16, MW-20 and MW-55 in good working condition?

Provide the current condition of the vaults, covers, concrete and asphalts surfaces immediately surrounding the monitoring well.

Control Certification Statement

For each Institutional or Engineering control listed above, I certify by checking "Yes" that all of the following statements are true:

- (a) the Institutional Control and/or Engineering Control employed at this site is unchanged since the date that the Control was put in-place, or was last approved by the Department;
- (b) nothing has occurred that would impair the ability of such Control, to protect public health and the environment;
- (c) nothing has occurred that would constitute a violation or failure to comply with the Site Management Plan for this Control; and
- (d) access to the site will continue to be provided to the Department, to evaluate the remedy, including access to evaluate the continued maintenance of this Control.

IC/EC CERTIFICATIONS SITE NO. V00532-2

SITE OWNER OR DESIGNATED REPRESENTATIVE SIGNATURE

print name	p	print business address	
am certifying as <u>OWNER</u> (Owne form.	r or Remedial Party) for	the Site named in the Site	Information Section of
Signature of Owner or Remedial Party Rendering Certifi		cation	Date
QUALIFIED EI	 NVIRONMENTAL PROF	FESSIONAL (QEP) SIGNA	
Iat print name		orint business address	,
am certifying as a Qualified Envi	ronmental Professional f	for the	
(Owner or Remedial Party) for th	——— ne Site named in the Site	Information Section of thi	s form.